

MAP BLOCK PAR SUB
 Name On GILLEN, B OLD: 2126 .063
 Return: Rt 3
 Name On NEW: 1506 .001
 Deed:

FD-1 4625

21-26		63
Map	Block	Parcel

Property Address: E/S WADE GREEN RD. Property Acquired From:
 Acquired Deed ___ Approximate Recorded D.B. ___ Pg. ___ Size: (Dim. or Ac.)
 By: Will ___ Date Acquired: Yes ___ No ___
 Bounded By: N. S. E. W.

Date	Grantor (From)	Grantee (To)	D.B.	Pg.	Type	W.D. Cons.
	GILLEN, Betty J.	BANK OF WOODSTOCK	92	94		
9/90	GILLEN, LAWRENCE C.	BETTY JEAN GILLEN, LAWRENCE C.	970 904	158 23	coll W	- 0-

City	G.M.D.	L.D.	L.L.	Dimensions	Acreage <u>5.99 ±</u>				
		21	1262		Return	Deed	Plat	Comp.	Used
					LL	DIM	-	LL	LL
Subdivision					Block	Lot	Plat Book	Page	

Brief Legal Description: 1/4 Ac LL 1262 LD 21 * .009 AC ± USED FOR R/W PER
1996 DEED 248-310, 9/20/96

Gilman
Betty B

1300 x 469

14

Name On Return: MAP - BLOCK PAR - SUB
 OLD: 2126 ; 063 | B
 Name On Deed: NEW: 1506 ; 002

21-26		63B
Map	Block	Parcel

Property Address: _____ Property Acquired From: **21-26-63A**

Acquired By: Deed Will Approximate Date Acquired: _____ Recorded Yes No D.B. _____ Pg. _____ Size: (Dim or Ac.) _____

Bounded By: N. _____ S. _____ E. _____ W. _____

Date	Grantor (From)	Grantee (To)	D.B.	Pg.	Type	W.D. Cons.
3-85	Markle Norman R. ^{Joint}	Markle Valerie J. ^{Joint}	448	646	WD	- 0 -
7/25/06	MARKLE, VALERIE J. & NORMAN R.	JENNIFER MARIE PETERSEN, BOYD C.	8954	426	USD	445. ⁰⁰

City	G.M.D.	L.D.	L.L.	Dimensions	Acreage				
		21	1262	2 AC	Return	Deed	Plat	Comp.	Used
								63	63
Subdivision					Block	Lot	Plat Book	Page	
						TRACT 2			

Brief Legal Description:

Rollins Green Dr.

Wade Green Rd

151'

559'

21'

48'

110'

138'

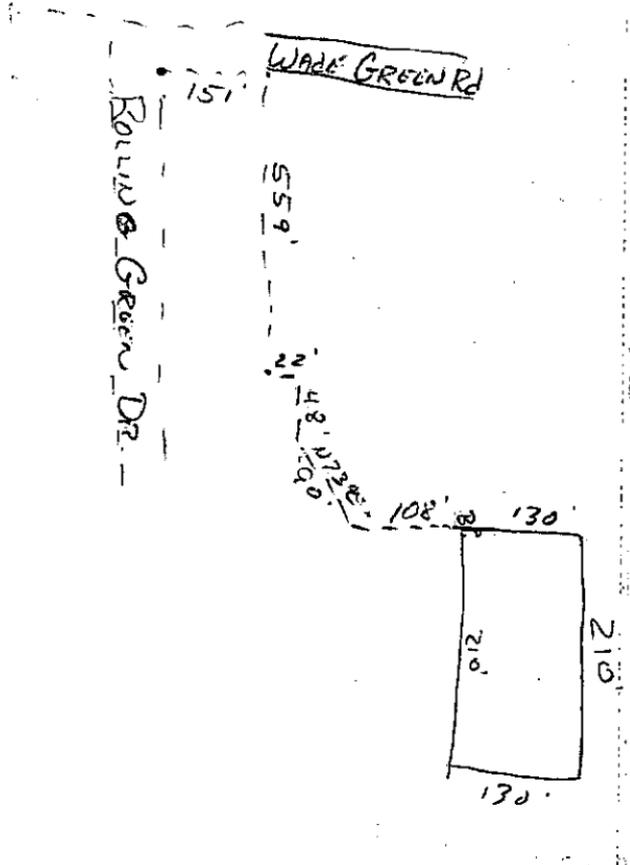
108'

130'

212'

210'

130'




Property Acquired From:	MAP --- BLOCK	PAR --- SUB		
Acct. No.	OLD: 2126	063	A	21-26
	NEW: 1506	Photo 003	Call No	63A
				Map Block Parcel

Date	Grantor (From)	Grantee (To)	D.B.	Pg.	Type	W.D. Cons
7/83	GILLEN, LAWRENCE C.	MARKLE, NORMAN	360	372	W	44-50

City	G.M.D.	L.D.	L.L.	Dimensions	Acreage <i>6.375 AC</i> <i>7.37</i>				
		21	1262	5.48 AC	Return	Deed	Plat	Comp.	Used
								773	8

Subdivision	Block	Lot	Plat Bk.	Page

Brief Legal Description



Property Acquired From: 2126 1031	MAP BLOCK PAR SUB OLD: 2126 NEW: 1506	063 C	2126		103C
Acct. No.		Plot 4	Map	Block	Parcel

Date	Grantor (From)	Grantee (To)	D.B.	Pg.	Type	W.D. Cons
5/90	MARKLE, NORMAN R.	RUBY W. WILLIAMS, ARNOLD T.	868	314	W	1.52
6/9/00	RUBY W. WILLIAMS, ARNOLD T. & TRUST	WILLIAMS, ARNOLD T. & TRUSTEES OF TRUST AGREEMENT	6/9/00 493	102	A/C	0
10/16/06	TRUST RUBY W. WILLIAMS, ARNOLD T.	ROBERTS, WILLIAM H. II	9/19/52 287	287	W.D.	200.00

City	G.M.D.	L.D.	L.L.	Dimensions	Acreage				
					Return	Deed	Plat	Comp.	Used
		21	1262			.516			.52

Subdivision	Block	Lot	Plat Bk.	Page
			39	3

Brief Legal Description



Name On Deed: ~~LOTZ, Reed~~
 Return: ~~1187 Alabama~~

MAP BLOCK PAR SUB
 OLD: 2126 064
 NEW: 1506 005

FD-1
 21-26 64
 Map Block Parcel

64

Property Address: E/S WADE GREEN RD.
 Property Acquired From:

Acquired By: Deed Will Approximate Date Acquired: Recorded Yes No D.B. Pg. Size (Dim. or Ac.)

Bounded By: N. S. E. W.

Date	Grantor (From)	Grantee (To)	D.B.	Pg.	Type	W.D. Cons.
10/28/60	GREEN, DESSIE et al		58	241	WD	

2-3-73	LOTZ, Reed W.	Brown, Dodie	136	667	W	56²⁰
-------------------	--------------------------	-------------------------	----------------	----------------	--------------	----------------------------

2/73	Brown, Dodie	Powell, Julian F	137	580	W	-
------	--------------	------------------	-----	-----	---	---

City	G.M.D.	L.D.	L.L.	Dimensions	Acreage				
					Return	Deed	Plat	Comp.	Used
		21	1262		23	24.4	24.4	24	24.4

Subdivision	Block	Lot	Plat Book	Page
			2	193

Brief Legal Description: 24.4 Ac LL1262 CD21



MAP BLOCK PAR SUB
 OLD: 2126 066
 NEW: 1506 006

FD-1
 21-20 660
 Map Block Parcel

Name On Wood, Mrs.
 Return: Kennesaw

Name On Deed:

Property Address: E/5 WADE GREEN RD.

Property Acquired From:

Acquired By: Deed Will Approximate Date Acquired: Recorded Yes No D.B. Pg. Size: (Dim. or Ac.)

Bounded By: N. S. E. W.

Date	Grantor (From)	Grantee (To)	D.B.	Pg.	Type	W.D. Cons.
1/6/69	Sargent, G. W.	Wood, Evelyn & Duncan	99	99	193	---

5/2/07	DUNCAN, DOUGLAS EARL	" " "	9581	288	QC	-0-
--------	----------------------	-------	------	-----	----	-----

10/31/07	WOOD, EVELYN DUNCAN	WADE GREEN PARTNERS, LLC	9921	418	LTD LWD	3 TRACTS 1,555.66
----------	---------------------	--------------------------	------	-----	---------	-------------------

City	G.M.D.	L.D.	L.L.	Dimensions	*53.31 AC	#Acreage	Return	Deed	Plat	Comp.	Used
out		21	1190 1259	** 11.85 AC 15.31 AC	53.31 AC	54 AC	100	11242	---	50	50

Subdivision	Block	Lot	Plat Book	Page

Brief Legal Description: 39 AC LL 1190, 1259 CD 31 * TOTAL ACREAGE OF 1087 AC
 USED FOR R/W PER 1995 DEEDS 2061-86 THRU 96, 6/7/95 ** ADJUSTED ACREAGE
 PER 2007 DEED 9581-288 6/20/07

99-193

LL 1190, 1259, 1261 21ST RD

BP. NW cor LL 1259, mE/s

15 mmesaw Rd. SW cor of LL 1190

N along W line 1481 to cor

E 1481, S 1481 to N line LL 1259

E along N line LL 1259, 1320'

to NE cor LL 1259, SA long E

line LL 1259, 1220' to NW

cor LL 1261, E along N line

of LL 1261, 2440' to NE/cor

S along E line LL 1261, 1620'

to boundary line Cobb + Cherokee

County W " " " "

2440' to HS/cor LL 1261

N along W LL 1261, 1620 to

SE/cor LL 1259. W along S

LL 1259, 1120' to branch through

SW/cor plot, N + NW'ly 650'

to E/s of Kennesaw Rd. N along E/s

of rd 720' to BP.

Property Acquired From:	MAP OLD: 2126	BLOCK	PAR 065	SUB	2126		65
Acct. No.	NEW: 1506		Photo 006	Call No A	Map	Block	Parcel

Date	Grantor (From)	Grantee (To)	D.B.	Pg.	Type	W.D. Cons
7/19/93	HEMBREE LENORA MAE	O'NEAL, TINNIE J. (R.O.S.) HEMBREE, LENORA MAE	153D	298	W/D	-0-
12/31/98	ESTATE HEMBREE GARLAND W.	" " "	3488	340	EX'S DEED	-0-
17/31/98	O'Neal, Jimmie J. Hembree, Lenora Mae	Tucker, Stanley A. Tucker, Stanley E.	3488	344	J.T. W/D	82.50
		(Tucker, Deborah K.)				
11/22/02	TUCKER, STANLEY A.	TUCKER, DEBORAH K. TUCKER, STANLEY E.	5698	500	W/D	0

City	G.M.D.	L.D.	L.L.	Dimensions	Acreage				
					Return	Deed	Plat	Comp.	Used
		21	1259						
Subdivision					Block	Lot	Plat Bk.	Page	

Brief Legal Description

Name On **HEMBREE, Garland W**
 Return: **Rt 3 Ackworth, Ga.**

2-44 **114**
 Photo Call No.

FD-1
21-26 **65**
 Map Block Parcel

Name On Deed:

Property Address: **E/S WADE GREEN RD.**

Property Acquired From:

Acquired By: Deed Will Approximate Date Acquired: Recorded Yes No D.B. Pg. Size: (Dim. or Ac.)


Bounded By: N. S. E. W.

Date	Grantor (From)	Grantee (To)	D.B.	Pg.	Type	W.D.Cons.
3/30/63	SIMS, Ida.		69	2	WD	
7/19/93	HEMBREE, GARLAND W. (EXECUTRIX)	HEMBREE, LENORA MAE	1530	296	W/D	-0-
7/19/93	HEMBREE, LENORA MAE (EXECUTRIX)	HEMBREE, LENORA MAE	1530	297	W/D	-0-

City	G.M.D.	L.D.	L.L.	Dimensions	Acreage				
		21	1259		Return	Deed	Plat	Comp.	Used
					1	1		1	1

Subdivision	Block	Lot	Plat Book	Page

Brief Legal Description: **1 Ac LL 1259 LD 21**



Property Acquired From: <i>6</i>
Acct. No.

Photo	Call No

<i>15N06</i>		<i>6B</i>
Map	Block	Parcel

Date	Grantor (From)	Grantee (To)	D.B.	Pg.	Type	W.D. Cons			
<i>12/12/06</i>	<i>WOOD, EVELYN DUNCAN</i>	<i>WADE GREEN PARTNERS, LLC</i>	<i>9269</i>	<i>287</i> <i>283</i>	<i>DC</i> <i>LTD</i> <i>LSD</i>	<i>4,990.⁶⁰</i>			
City	G.M.D.	L.D.	L.L.	Dimensions	Acreage				
			<i>1190</i>		Return	Deed	Plat	Comp.	Used
		<i>21</i>	<i>1259</i>			<i>38</i>			<i>38</i>
Subdivision					Block	Lot	Plat Bk.	Page	
Brief Legal Description									



Name On Return:	MAP BLOCK	PAR SUB	21-26		67A
	OLD: 2126	067 A	Map	Block	Parcel
Name On Deed:	NEW: 1506	Photo Call No.			
		007			

Property Address: _____ Acquired From: _____

Acquired By: Deed Will Approximate Date Acquired: _____ Recorded Yes No 1995 Pg. _____ Size (Dim. or Ac.) _____

Bounded By: N. S. E. W.

Date	Grantor (From)	Grantee (To)	D.B.	Pg.	Type	W.D.	Cons.
1981 Return		Chambley, Clara V.			per return		
		used for R/W					

City	G.M.D.	L.D.	L.L.	Dimensions	Acreage				
					Return	Deed	Plat	Comp.	Used

Subdivision	Block	Lot	Plat Book	Page

Brief Legal Description: *found & corrected 11/14/96*

1000
1000

Name On Return:

Photo	Call No.

21-26		67A
Map	Block	Parcel

Name On Deed:

Property Address:

Property Acquired From:

Acquired By:	Deed ___ Will ___	Approximate Date Acquired:	Recorded Yes ___ No ___	D.B. ___ Pg. ___	Size: (Dim. or Ac.)
--------------	-------------------	----------------------------	-------------------------	------------------	---------------------

Bounded By:	N.	S.	E.	W.
-------------	----	----	----	----

Date	Grantor (From)	Grantee (To)	D.B.	Pg.	Type	W.D. Cons.
9-4-75	Byers, George Lee	^{Rep^o} Brown, FORREST E.	186	24	W	12 ⁹⁰
- 76	Fed. Natl Mtg. Co.	Administrator of Veterans Affairs	204	297	W	—
7-18-77	ADMINISTRATOR OF V. A.	HENSON, CLARA V. ALLEN W.	221	779	W	13 ⁵⁰

City	G.M.D.	L.D.	L.L.	Dimensions	Acreage				
		21	1190		Return	Deed	Plat	Comp.	Used
									D.M.

Subdivision	Block	Lot	Plat Book	Page

Brief Legal Description:



Name On Return:	MAP BLOCK PAR SUB OLD: 2126	067 B	21-26	21-26
Name On Deed:	NEW: 1506	Photo 008 Call No.	Map	Block Parcel

Property Address:	Property Acquired From:
-------------------	-------------------------

Acquired By:	Deed Will	Approximate Date Acquired:	Recorded Yes No	D.B. Pg.	Size: (Dim. or Ac.)
--------------	-----------	----------------------------	-----------------	----------	---------------------


Bounded By:	N.	W.
-------------	----	----

Date	Grantor (From)	Grantee (To)	D.B.	Pg.	Type	W.D. Cons.
76	Byers, G. B.	Byers, Terry A. + Edie H.	194	644	W	16 ⁵⁰
8/29	Byers, George A.	Byers, Terry A.	269	481	9/8	-
8/29	Byers, Terry A.	Byers, Terry A.	269	479	9C	-
8/29	Byers, Terry A.	Byers, Terry A.	269	484	W	26 ⁵⁰

City	G.M.D.	L.D.	L.L.	Dimensions	Acreage				
				1190 95x154	Return	Deed	Plat	Comp.	Used

Subdivision	Block	Lot	Plat Book	Page
-------------	-------	-----	-----------	------

Brief Legal Description:



Property Acquired From:
Acct. No.

Photo	Call No
-------	---------


15-06		9
Map	Block	Parcel

Date	Grantor (From)	Grantee (To)	D.B.	Pg.	Type	W.D. Cons
6/6/94	FOGLESONG, RUBY LEE BYERS CHESTER, MARY ELAINE BYERS	BYERS, ELSIE MAE	1844	243	EXECUTORY deed	- 0 -

City	G.M.D.	L.D.	L.L.	Dimensions	Acreeage	4AC			
		21	1190		Return	Deed	Plat	Comp.	Used

Subdivision	Block	Lot	Plat Bk.	Page

Brief Legal Description



MAP BLOCK PAR SUB
 OLD: 21-26 67
 NEW: 15-06 009

FD-1
 21-26 67
 Map Block Parcel

Name On Byers, G.L.
 Return: Acworth, Ga

Name On
 Deed:

Property Address: *E/S WADE GREEN RD.*

Property Acquired From:

Acquired By: Deed Will Approximate Date Acquired: Recorded Yes No D.B. Pg. Size: (Dim. or Ac.)

Bounded By: N. S. E. W.

Date	Grantor (From)	Grantee (To)	D.B.	Pg.	Type	W.D. Cons.
8/27/64	Hughes Carl E + Blunda	Ryers George Lee	89	404	WD	2 ²⁰ / ₁₀₀
2/3/67	TYSON, W. O.		89	405	WD	1 ¹⁰ / ₁₀₀
8/28/64	HUGHES, C. E.		89	484	WD	2 ⁷⁵ / ₁₀₀

City	G.M.D.	L.D.	L.L.	Dimensions	Acreage <i>4.75</i>				
out		21	1190		Return	Deed	Plat	Comp.	Used
					7	4.75	—	3.4	4.75
Subdivision					Block	Lot	Plat Book	Page	

Brief Legal Description: *4.75 Ac LL 1190 LD 21*

89-464

CC 1190 21 $\frac{1}{2}$ D

BP. prop of Ellen Woods + Carl
 1 higher ground on E/SQ Wade
 stream rd, N¹/₂ along E/way
 along W side stream rd 110'
 E¹/₂ 210', S¹/₂ 110'
 where prop of Ellen Woods has
 W¹/₂ along prop " " 210' BP

11.86

- 1.88

9.98

- 1.89

8.09

89/484

89/405

89/406

72/314 - out

94/467

Property Acquired From:
Acct. No.

Photo	Call No
-------	---------

15-06		10
Map	Block	Parcel

Date	Grantor (From)	Grantee (To)	D.B.	Pg.	Type	W.D. Cons
6/6/94	FOGLESONG, RUBY LEE BYERS CHESTER, MARY ELAINE BYERS	BYERS, ELSIE MAE	1844	243	executed deed	- 0 -

City	G.M.D.	L.D.	L.L.	Dimensions	Acreage <u>11.90 AC</u>				
		21	1190	<u>1.21 AC</u> <u>8.19 AC</u>	Return	Deed	Plat	Comp.	Used
Subdivision				<u>123 AC</u>	Block	Lot	Plat Bk.	Page	

Brief Legal Description

100
100
100

Name On Return:	MAP: 21-26	BLOCK: 68	PAR: 1A	SUB:	21-26	68A
Name On Deed:	NEW: 15-016	016	Coil No.		Map	Block
Property Address:	Property Acquired From:					
Acquired By:	Deed Will	Approximate Date Acquired:	Recorded Yes No	D.B. Pg.	Size (Dim. or Ac.)	
Bounded By:	N.	S.	E.	W.		

SEE 94 4167 W/D

Date	Grantor (From)	Grantee (To)	D.B.	Pg.	Type	W.D. Cons.
10/17/74	TYSON, W.O.	BYERS, G.L.	171	8	W	—
7/78	" "	" " "	243	668	W	14 ⁰⁰
4/80	Tyson W.O. estate	" " "	284	722	Construct	-0-

6.96 AC.

City	G.M.D.	L.D.	L.L.	Dimensions	Acreage 11.96 AC.				
	817	21	1190		Return	Deed	Plat	Comp.	Used
								5	5

Subdivision	Block	Lot	Plat Book	Page
			14	149
Brief Legal Description:			17	21



Property Acquired From:
Acct. No. 10


Photo	Call No
-------	---------

15-6		10A
Map	Block	Parcel

Date	Grantor (From)	Grantee (To)	D.B.	Pg.	Type	W.D. Cons
12/14/94	BYERS, ELSIE MAE	LIFE ESTATE BYERS, AARON LED	1991	320	LIFE ESTATE	-0-
5/5/00	BYERS, AARON LED	BYERS, ELSIE MAE	4176	230	QC	0-
5/6/00	BYERS, ELSIE MAE	BYERS, AARON LED	4176	231	QC	0-

City	G.M.D.	L.D.	L.L.	Dimensions	Acreage				
		15	1190		Return	Deed	Plat	Comp.	Used
						1.88	1.88		1.88
Subdivision					Block	Lot	Plat	Bk.	Page
						TRACT II	47		171

Brief Legal Description



Property
 Acquired From:
 Acct. No. 10

Photo
 Call No


15-6
 Map
 Block
 10 B
 Parcel

Date	Grantor (From)	Grantee (To)	D.B.	Pg.	Type	W.D. Cons
12/14/94	BYERS, ELSIE MAE	LIFE ESTATE BYERS, GEORGE TONY	1991	321	LIFE ESTATE	-0-
5/5/00	BYERS, GEORGE TONY	BYERS, ELSIE MAE	4176	224	QC	-0-
5/6/00	BYERS, ELSIE MAE	BYERS, GEORGE TONY	4176	225	QC	-0-

City	G.M.D.	L.D.	L.L.	Dimensions	Acreage				
					Return	Deed	Plat	Comp.	Used
		15	1190			1.89	1.89		1.89

Subdivision	Block	Lot	Plat Bk.	Page
		TRACT I	47	171

Brief Legal Description



Property Acquired From: 10
Acct. No.


Photo	Call No
-------	---------

15ND6		10C
Map	Block	Parcel

REC.
1/4/00

Date	Grantor (From)	Grantee (To)	D.B.	Pg.	Type	W.D. Cons
12/31/99	BYERS, ELSIE MAE	LIFE ESTATE LINGERFELT, MARY E.	3961	128	LIFE ESTATE	-0-
5/19/00	LINGERFELT, MARY E.	BYERS, ELSIE MAE	4176	226	QC	0-
5/20/00	BYERS, ELSIE MAE	LINGERFELT, MARY E.	4176	228	QC	0-

City	G.M.D.	L.D.	L.L.	Dimensions	Acreage				
		15	1190		Return	Deed	Plat	Comp.	Used
						2.32			2.32
Subdivision					Block	Lot	Plat	Bk.	Page
						TRACT 1	61		87
Brief Legal Description									



Property Acquired From: 10
Acct. No.

Photo	Call No

15N06		10D
Map	Block	Parcel


REC.
1/1/00

Date	Grantor (From)	Grantee (To)	D.B.	Pg.	Type	W.D. Cons
12/31/99	BYERS, ELSIE MAE	LIFE ESTATE FOGLESONG, RUBY BYERS	3961	130	LIFE ESTATE	-0-
5/22/00	FOGLESONG, RUBY BYERS	BYERS, ELSIE MAE	4176	232	QC	-0-
5/24/00	BYERS, ELSIE MAE	FOGLESONG, RUBY BYERS	4176	234	QC	-0-

City	G.M.D.	L.D.	L.L.	Dimensions	Acreage				
					Return	Deed	Plat	Comp.	Used
		21	1190			2.32			2.32

Subdivision	Block	Lot	Plat Bk.	Page
		TRACT 2	61	87

Brief Legal Description



Property Acquired From: 10
Acct. No.

Photo	Call No
-------	---------

15ND6		10E
Map	Block	Parcel


REC.
14/60

Date	Grantor (From)	Grantee (To)	D.B.	Pg.	Type	W.D. Cons
12/31/99	BYERS, ELLIE MAE	LIFE ESTATE BYERS, JAMES MARLON	3961	132	LIFE ESTATE	-0-
5/22/00	BYERS, JAMES MARLON	BYERS, ELSIE MAE	4176	222	QC	-0-
5/23/00	BYERS, ELSIE MAE	BYERS, JAMES MARLON	4176	220	QC	-0-

City	G.M.D.	L.D.	L.L.	Dimensions	Acreage				
		21	1190		Return	Deed	Plat	Comp.	Used
						2.32			2.32

Subdivision	Block	Lot	Plat Bk.	Page
		TRACT 3	61	87

Brief Legal Description



Property Acquired From:
Acct. No.

Photo	Call No


15N06		11
Map	Block	Parcel

Date	Grantor (From)	Grantee (To)	D.B.	Pg.	Type	W.D.Cons
6/2/04	SUSAN K. Dwyer, STEPHEN J.	PCNC INVESTMENTS, LLC	7134	49	LTD WD	1,725. ⁰⁰

City	G.M.D.	L.D.	L.L.	Dimensions	Acreage	3.90			
		21	1190		Return	Deed	Plat	Comp.	Used

Subdivision	Block	Lot	Plat Bk.	Page
		TR 1		

Brief Legal Description




Property Acquired From:	MAP OLD: 2126	BLOCK	PAR 068	SUB	2126		68
Acct. No.	NEW: 1506		Photo 011	Call No	Map	Block	Parcel

Date	Grantor (From)	Grantee (To)	D.B.	Pg.	Type	W.D. Cons
10/88	ESTATE, TYSON, W.O.	WADE-GREEN-92, Inc.	746	600	W	3,000.00
1-90	WADE GREEN-92, INC.	BROWN, REGINA ANN TYSON, BILLY V.	844	82	W	-0-
8/14/92	TYSON, BILLY	BROWN, REGINA ANN	1263	53	QC	-0-
4/10/95	BROWN, REGINA ANN	" ANNETTE S. & FREDRIC A. MANN, TIMOTHY V. & ANNETTE S.	2062	156	W/P	220.00
6/16/96	MANN, FREDRIC A.	MANN, TIMOTHY V. & SUSAN K.	2448	1	QC	-0-
7/27/01	ANNETTE S. & MANN, TIMOTHY V. &	DISUER, STEPHEN J. &	4727	38	W/D	1,650.00

City	G.M.D.	L.D.	L.F.	Dimensions	Acreage	Return	Deed	Plat	Comp.	Used
			21	1190	**3.9 AC				4.03	H.P.

Subdivision	Block	Lot	Plat Bk.	Page
			TR I	

Brief Legal Description: X.087 AC ± USED FOR R/W PER 1996 DEED 2418-307, 9/20/92
** ADJUSTED ACREAGE PER 2001 DEED 5377-481, 11/4/02.



Name On Return: Tyson, W.O.
Acworth, Ga. R-3

2-44 86
Photo Call No.

FD-1
21-26 68
Map Block Parcel

Name On Deed:

Property Address: 5/8 ALABAMA RD.

Property Acquired From:

Acquired By: Deed Will Approximate Date Acquired: Recorded Yes No D.B. Pg. Size (Dim. or Ac.)

Bounded By: N. S. E. W.

Date	Grantor (From)	Grantee (To)	D.B.	Pg.	Type	W.D.Cons.
12/29/58	Huey, J.C.	Tyson, W.O.	74	82	WD	
12/1/58	Huey, J.C.	Tyson, W.O.	78	237	WD	
7/22/65	Tyson, Billy U.	Tyson, W.O.	88	87	WD	

City	G.M.D.	L.D.	U.L.	Dimensions	11.04 AC ± Acreage	12.24 AC ±
out		21	1120		Return (Deed)	Plat Comp. Used
		15	1160		262	39 26 26

Subdivision	Block	Lot	Plat Book	Page
1192, 1193, 1194, 1256			UV	347
1193, 1184, 1185, 1191				

Brief Legal Description: 26 AC ± LL 1190 2D21

(over)

74-82 no acc.
on deed

1193, 1184 LH

21 LD

Recorded in Will Book C P 222-224

78-237

no acc.
on deed

1185, 1193 LL

21 LD

Deed BK. VV P. 347

86-87

no acc.
on deed

1191 LL 21 LD

BP - W side of Wade Green Rd. +
Running N 50' from intersection of
Highway of Alabama Rd. + W side
of Alabama Rd. This point being of Wade
Green Rd.

W'ly - 420'

S'ly - 210'

E'ly - 420'

N'ly - 210' to BP

MAP BLOCK PAR SUB
 Property Acquired From: 212 OLD: 2126 068 F
 Acct. No. NEW: 1506 011 A

2126 68F
 Map Block Parcel

Date	Grantor (From)	Grantee (To)	D.B.	Pg.	Type	W.D. Cons
8/14/92	BROWN, REGINA ANNA	TYSON, BILLY	1263	50	QC	-0-
5/15/98	TYSON, BILLY V. 25% INT.	WORLEY, CLYDE E. 250.00 INT. ROACH, THOMAS A. SR.	3123	115	W/D	250.00
12/20/02	ROACH, THOMAS A. SR. MARY LOUISE	ROACH, MARY LOUISE 25% INT.	5776	275	W/D	+TRACTS -0-
12/20/02	ROACH, THOMAS A. SR. ^{1/2} ESTATE	ROACH INVESTMENTS, LLLP 50% INT.	5776	285	W/D	+TRACTS -0-
12/29/05	WORLEY, CLYDE E.	WORLEY 50% INVESTMENTS, LLLP, INT.	8469	470	EX'S DEED	-0-

City	G.M.D.	L.D.	L.L.	Dimensions	Acreage	Return	Deed	Plat	Comp.	Used
		21	1190	*3.95AC±	3.96 AC				403	

Subdivision	Block	Lot	Plat	Bk.	Page

Brief Legal Description X. 069 AC ± USED FOR R/W PER 1995 DEED 2261-70. 6/7/95
X 0.01 AC USED FOR R/W PER 2002 DEED 2298/486 10/7/02.

H.P.




Property Acquired From: 2126	MAP BLOCK PAR SUB OLD: 2126 NEW: 1506	068 G	2126		68G
Acct. No.	NEW: 1506	Photo 011 Call No B	Map	Block	Parcel

Date	Grantor (From)	Grantee (To)	D.B.	Pg.	Type	W.D. Cons
8/14/92	BROWN, REGINA ANN	TYSON, BILLY	12123	50	QC	-0-
11/9/93	TYSON, BILLY V.	THOMAS, BOBBIE J.	1144	45	W/D	60.00

City	G.M.D.	L.D.	L.L.	Dimensions	Acreage				
			1187		Return	Deed	Plat	Comp.	Used
		21	1190					.98	

Subdivision	Block	Lot	Plat Bk.	Page
		TRM		

Brief Legal Description




Property	MAP	BLOCK	PAR	SUB		
Acquired From: 21-26-68	OLD: 2126		068	H	21-26	68H
Acct. No.	NEW: 1506	Pho 11	Cell No		Map	Block
						Parcel

Date	Grantor (From)	Grantee (To)	D.B.	Pg.	Type	W.D. Cons
8/14/92	TYSON, BILLY	BROWN, REGINA ANN	1263	53	QC	-0-
7/22/99	BROWN, REGINA ANN	THOMAS, JOHN	3734	317	W/D	140. ⁰⁰

City	G.M.D.	L.D.	L.L.	Dimensions	Acreage				
		21	1187 1190		Return	Deed	Plat	Comp.	Used
								98	
Subdivision					Block	Lot	Plat Bk.	Page	
						TR IV			
Brief Legal Description									

H.P.




Property Acquired From: 21-21	MAP BLOCK PAR SUB OLD: 2126 068 E	21-26	68E
Acct. No. NEW: 1506	Photo Call No 012	Map	Block Parcel

Date	Grantor (From)	Grantee (To)	D.B.	Pg.	Type	W.D. Cons
10/88	WADE GREEN-92, INC	EMRO MARKETING CO.	746	608	W	1632.00
10/31/02	SPEEDWAY SUPERAMERICA, LLC	INDORE C. STORES, INC	5642	374	LTD W/D	1102.00
10/23/02	INDORE C. STORES, INC	RUT BHARTI, INC	5642	384	LTD W/D	1400.00

City	G.M.D.	L.D.	L.L.	Dimensions	Acreage	*1.66 AC±		
		21	1190	*X 1.35 AC±	Return	Deed	Plat	Comp. Used
								17±

Subdivision	Block	Lot	Plat Bk.	Page


Brief Legal Description ~~X~~.040 AC± USED FOR R/W PER 1996 DEED 2541-46. 1/14/97
~~X~~.308 AC± USED FOR R/W PER 8005 DEED 7803-149. 5/2/05



MAP BLOCK PAR SUB
 Property Acquired From: OLD: 2126 069
 Acct. No. NEW: 1506 013

2126		69
Map	Block	Parcel

Date	Grantor (From)	Grantee (To)	D.B.	Pg.	Type	W.D. Cons
12/91	TYSON, BILLY V. BROWN, REGINA ANN	LIEN, EN-VONG PAI, WU MING	1105 1105	350 349	W QC	175.50 -0-
5/5/01	LIEN, EN-VONG PAI, WU MING	REAL PROPERTY INVESTMENTS, LLC	4589	100	WD	350.00
12/5/03	REAL PROPERTY INVESTMENTS, LLC	SUN INVESTMENT GROUP, INC	6903	24	WSD	440.00
12/5/03	SUN INVESTMENT GROUP, INC	ARTLANTIC, INC	6903	28	WD	555.00
2/11/05	ARTLANTIC, INC	JENNIFER WONG, PAUL	7721	274	WD	650.00
12/30/05	WONG, PAUL JENNIFER	PARKSIDE VILLAGE, INC	8479	158	WD	-0-
City		G.M.D.	L.D.	L.L.	Dimensions	Acreage
			21	1190	*1.86 AC 215 X 315	Return Deed Plat Comp. Used
Subdivision		Block	Lot	Plat Bk.	Page	
				41	172	
Brief Legal Description * .433 AC ± USED FOR R/W PER 2003 DEED 5907-50, 9/4/03						



FD-1

Name On Tyson, Billy
Return: Acworth, Ga. R-3

2-44	85
Photo	Call No.

21-26		69
Map	Block	Parcel

Name On
Deed:

Property Address: 5/8 ALABAMA RD

Property Acquired From:

Acquired By: Deed Will Approximate Date Acquired: Recorded Yes No D.B. Pg. Size: (Dim. or Ac.)

Bounded By: N. S. E. W.

Date	Grantor (From)	Grantee (To)	D.B.	Pg.	Type	W.D. Cons.
7/22/65	Tyson, W. O.	Tyson, Billy V.	80	86	WD	<u>5/5</u> ICS
10/88	TYSON, W. O. ESTATE	WADE GREEN-92, INC.	746	600	W	3,000 ⁰⁰
1-90	WADE GREEN-92, INC.	BROWN, REGINA ANN TYSON, BILLY V.	844	82	W	-

City out	G.M.D.	L.D.	L.L.	Dimensions	Acreage				
					Return	Deed	Plat	Comp.	Used
		21 15	1190	315x315	5	DIM.			DIM
Subdivision					Block	Lot	Plat Book	Page	

Brief Legal Description: H/L LL1190 LD21

58

80-86

LL 1190 21 $\frac{5}{10}$

BP. 5/5 of Alabama rd.

benig 325' from R/W on

E/5 of Wade then rd + Alabama

rd. 315' 51y to station

315' E 1/4

315' 0.1y to Alabama rd

315' 0.1y along " "

to BP

151/86
80/86

688

MAP BLOCK PAR SUB
 Property: OLD: 2126 068 B
 Acquired From:
 Acct. No. NEW: 1506 014

2126		688
Map	Block	Parcel

Found before

Date	Grantor (From)	Grantee (To)	D.B.	Pg.	Type	W.D. Cons
10/88	BROWN, REGINA ANN. TYSON, BILLY V.	WADE GREEN-92, INC.	746	598	W	3,000 ⁰⁰
1/90	WADE-GREEN-92, INC.	BROWN, REGINA ANN. TYSON, BILLY V.	844	82	W	-0
1/20/92	TYSON, BILLY V.	BROWN, REGINA ANN	3734 1118	313 333	CORRECTIVE OC	-0
7/22/99	BROWN, REGINA ANN	THOMAS, JOHN	3734	315	W/D	10. ⁰⁰

City	G.M.D.	L.D.	L.L.	Dimensions	Acreage				
					Return	Deed	Plat	Comp.	Used
		21	1190				1		1
Subdivision					Block	Lot	Plat	Bk.	Page
							14		147
Brief Legal Description							17		21



Name On Return:

Photo	Call No.

21-26		68B
Map	Block	Parcel

Name On Deed:

Property Address:

Property Acquired From:

Acquired By:	Deed <input type="checkbox"/> Will <input type="checkbox"/>	Approximate Date Acquired:	Recorded Yes <input type="checkbox"/> No <input type="checkbox"/>	D.B. <input type="checkbox"/> Pg. <input type="checkbox"/>	Size: (Dim. or Ac.)
--------------	---	----------------------------	---	--	---------------------

Bounded By:	N.	S.	E.	W.
-------------	----	----	----	----


Date	Grantor (From)	Grantee (To)	D.B.	Pg.	Type	W.D.Cons.
7/78	Tyson, W.O.	Tyson, WAYNE	243	670	W	-0-
4/80	Tyson, W.O. estate	" "	284	721	corrected	-0-
5/80	Tyson, WAYNE	BROWN, REGINA ANN	287	868	W	-

City	G.M.D.	L.D.	L.L.	Dimensions	Acreage				
					Return	Deed	Plat	Comp.	Used
		21	1190				1		1

Subdivision	Block	Lot	Plat Book	Page
			14	147


Brief Legal Description:

17 21



Name On Return:	MAP: 2126	BLOCK: 068	PAR: 015	SUB: C	21-26		68C
Name On Deed:	NEW: 1506		015	Call No.	Map	Block	Parcel
Property Address:	Property Acquired From:						
Acquired By:	Deed Will	Approximate Date Acquired:	Recorded Yes No	D.B. Pg.	Size: (Dim. or Ac.)		
Bounded By:	N.	S.	E.	W.			

Date	Grantor (From)	Grantee (To)	D.B.	Pg.	Type	W.D. Cons.			
7/78	Tyson, W.D.	KENDRICK, LARRY	243	666	W	2 ⁰⁰			
4/80	Tyson, W.D. estate	" "	284	723	Constr	-0-			
2/1/06	KENDRICK, LARRY	THOMAS, JOHN S.	8567	131	USD	140. ⁰⁰			
City		G.M.D.	L.D.	L.L.	Dimensions		Acreage		
			21	1190	Return	Deed	Plat	Comp.	Used
							1		1
Subdivision					Block	Lot	Plat Book	Page	
							14	147	
Brief Legal Description:							17	21	



Name On Return:	MAP BLOCK PAR SUB OLD: 2126	068	D	21-26	68D	
Name On Deed:	NEW: 1506	016 to	Call No.			Map

Property Address:	Property Acquired From:
-------------------	-------------------------

Acquired By:	Deed <input type="checkbox"/> Will <input type="checkbox"/>	Approximate Date Acquired:	Recorded Yes <input type="checkbox"/> No <input type="checkbox"/>	D.B. <input type="checkbox"/> Pg. <input type="checkbox"/>	Size: (Dim. or Ac.)
--------------	---	----------------------------	---	--	---------------------


Bounded By:	N.	S.	E.	W.
-------------	----	----	----	----

Date	Grantor (From)	Grantee (To)	D.B.	Pg.	Type	W.D. Cons.
3/80	Tyson, W.S.D. "estate"	BLACK, HERMAN	1742 284	322 89	Exec. Leid	2 50

City	G.M.D.	L.D.	L.L.	Dimensions	Acreage 1 AC ±				
		21	1190		Return	Deed	Plat	Comp.	Used

Subdivision	Block	Lot	Plat Book	Page
			16	203

Brief Legal Description: 1981 deed 284/89 "description in in error."



Property Acquired From:
 Acct. No.

Photo *15*
 Call No

15 N 06
 Map Block Parcel *17*

Date	Grantor (From)	Grantee (To)	D.B.	Pg.	Type	W.D. Cons.
<i>12/10/99</i>	<i>MRS. BETTIE M. GUNSTER, MR. BENJIE M. GUNSTER</i>	<i>GLOBAL INVESTMENT PARTNERS, INC.</i>	<i>3942</i>	<i>275</i> <i>277</i>	<i>Q.C.</i> <i>W/D</i>	<i>2 PARCELS</i> <i>08</i> <i>210.-</i>
		<i>FLINT, L. AUSTIN</i>	<i>4037</i>	<i>157</i>	<i>Re Recorded</i>	
		<i>THE TRUST OF GWYNNE TAYLOR BRUNT JR.</i>				

*DELETE WITH SUN
 ARE IN SAME NAME
 5/23/08*

City	G.M.D.	L.D.	L.L.	Dimensions	Acreage				
					Return	Deed	Plat	Comp.	Used
		<i>21</i>	<i>1190</i>	<i>157x420</i>					
Subdivision					Block	Lot	Plat	Bk.	Page

Brief Legal Description



Name On Return: **P-3**
 Name On Deed: **GUNTER, B.**
 Deed: **GUNTER, B.**

MAP BLOCK PAR. SUB
 OLD: 2126 071
 NEW: 1506 017

FD-1

21-26		71
Map	Block	Parcel

Property Address: **S/OFF ALABAMA RD.**
 Property Acquired From:

Acquired By: Deed Will Approximate Date Acquired: Recorded Yes No D.B. Pg. Size (Dim. or Ac.)

Bounded By: N. S. E. W.

Date	Grantor (From)	Grantee (To)	D.B.	Pg.	Type	W.D.Cons.
3/21/69	BATES, Fuller C	GUNTER, BENNIE M.	100	376	WD	1. $\frac{50}{125}$
7-19-75			195	2	WD	-
1-7-70	GUNTER, BENNIE M. 4/2	GUNTER, BETTY J. 1/2 INT.	104	583	WD	-

City	G.M.D.	L.D.	L.L.	Dimensions	Acreage				
					Return	Deed	Plat	Comp.	Used
		21	1190	157.5x420					DIM
Subdivision					Block	Lot	Plat Book	Page	

Brief Legal Description: **H/L L21190 LD 21**

(over)

DB-102-536 arvd -9/69

Bates-Fuller C.

To Hunter, Bennie M.

OOD DB-102-585 9/6/69

H. M. & Arie Bates

To Bennie M. Hunter

26 1190
 Name On Return:

2-44 84
 Photo Call No.

FD-1
 21-26
 Map Block Parcel

Name On Deed: Hunter Rennie

Property Address: Rte 3 Newville

Property Acquired From: H. M. Bates & W. J. Tyson

Acquired By: Deed Will Approximate Date Acquired: 1969 Recorded Yes No D.B. — Pg. — Size: (Dim. or Ac.)

Bounded By: N. H. M. Bates S. W. J. Tyson E. F. C. Bates W. Tyson

Date	Grantor (From)	Grantee (To)	D.B.	Pg.	Type	W.D. Cons.
3/21/69	Bates, Fuller C.	Gunter, Bennie M.	100	376	WD	1 ⁵⁰ / ₁₀₀ EPS

City	G.M.D.	L.D.	L.L.	Dimensions	Acreage				
					Return	Deed	Plat	Comp.	Used
		21	1190			1/200			

Subdivision	Block	Lot	Plat Book	Page

Brief Legal Description:

100-376

1/2 sec. L L 190 21 20

BP cor 420' S of center

no old adams rd. also

SW/cor of NM. Bats prop.

S 1/4 420'

E 1/4 157 1/2'

N 1/4 420'

W 1/4 along NM. Bats

157 1/2' BP.

Property	MAP	BLOCK	PAR	SUB			
Acquired From:	OLD: 2126		072			2126	
Acct. No.	NEW: 1506		Plat	Call No		Map	Block
			018				Parcel
							72

Date	Grantor (From)	Grantee (To)	D.B.	Pg.	Type	W.D. Cons
10/91	MONRO ALICE MCKINNEY	EMARY, ALICE	1096	302	CW	-0-
12/10/99	MONRO ALICE MCKINNEY EMARY, DERRICK E	GLOBAL INVESTMENT PARTNERS, INC	3942	279	WTD	210. ⁰⁰
		BRUNT, L. AUSTIN TRUST OF GUYNE TAYLOR BRUNT JR.	"4037	156	Re Recording)

DELETE WITH SPATS NAME ARE IN 5/27/00

City	G.M.D.	L.D.	L.L.	Dimensions	Acreage				
				157.5' X 420'	Return	Deed	Plat	Comp.	Used
Subdivision					Block	Lot	Plat Bk.	Page	
Brief Legal Description									

FD-1

Name On Return: R-3 Acworth, GA

2-44	83
Photo	Call No.

21-26		72
Map	Block	Parcel

56

Name On Deed: BATES, FULLER C. 1/2 INT.
 Deed: BATES, HAZEL 1/2 INT.

Property Address: S/OFF ALABAMA RD.

Property Acquired From:

Acquired By:	Deed Will	Approximate Date Acquired:	Recorded Yes No	D.B. Pg.	Size: (Dim. or Ac.)
--------------	-----------	----------------------------	-----------------	----------	---------------------

Bounded By:	N.	S.	E.	W.
-------------	----	----	----	----

Date	Grantor (From)	Grantee (To)	D.B.	Pg.	Type	W.D.Cons.
3/9/69	TYSON, W.D.	BATES, FULLER C.	102 100	587 375	enwd WD	3.00 RTT

12/3/69	BATES, FULLER C.	BATES, HAZEL 1/2 INT	104	296	WD	
---------	------------------	----------------------	-----	-----	----	--

8/79	BATES, HAZEL FULLER C. &	EMARY, DERIC E. & MONRO, ALICE MCKINNEY	268	428	W	34 1/2
------	-----------------------------	--	-----	-----	---	--------

City	G.M.D.	L.D.	L.L.	Dimensions	Acreage				
		21	1190	157.5 x 420	Return	Deed	Plat	Comp.	Used
									DIM

Subdivision	Block	Lot	Plat Book	Page

Brief Legal Description: H/L LL1190 LD21

(over)

DB-102-585 9/6/49

OLD-H. M. & CARIE BATES
TO FULLER R. BATES

22 1180

2140

Name On Return:

2-44	83
Photo	Call No.

Map	Block	Parcel

Name On Deed: Bates, F.C.

Property Address: Rte 3 Newell

Property Acquired From: H. M. Bates

Acquired By:	Deed <u>—</u> Will <u>—</u>	Approximate Date Acquired <u>1969</u>	Recorded Yes <input checked="" type="checkbox"/> No <input type="checkbox"/>	D.B. <u>—</u> Pg. <u>—</u>	Size: (Dim. or Ac.) <u>1 1/2 ac. ±</u>
--------------	--------------------------------	---------------------------------------	--	----------------------------	--

Bounded By:	<u>N. H. M. Bates</u>	<u>S. Tyson</u>	<u>E. Hunter</u>	<u>W. Tyson</u>
-------------	-----------------------	-----------------	------------------	-----------------

Date	Grantor (From)	Grantee (To)	D.B.	Pg.	Type	W.D. Cons.
<u>3/2/69</u>	<u>Tyson, W.D.</u>	<u>Bates, Fuller C.</u>	<u>100</u>	<u>375</u>	<u>WD</u>	<u>3rd</u>

City	G.M.D.	L.D.	L.L.	Dimensions	Acreage				
					Return	Deed	Plat	Comp.	Used
		<u>21</u>	<u>1190</u>			<u>300</u>			

Subdivision	Block	Lot	Plat Book	Page

Brief Legal Description:

100-578

Box

CL 1190

21 ST/_{CP}

BP.

east

420'

5d

Center

of old Alabama rd.

along SW/cor of N m Bats

5 1/2 420' to cor

5 1/2 315' to cor

2 1/2 420'

+ 1 1/2 along N m Bats

3 1/2' to cor BP.

Property Acquired From:
Acct. No.

Photo Call No

15ND6
Map Block Parcel
19

Date	Grantor (From)	Grantee (To)	D.B.	Pg.	Type	W.D. Cons
12/10/99	MRS. BETTY J. GUNTER, MR. BENNIE M. GUNTER	GLOBAL INVESTMENT PARTNERS, INC. FLINT, L. AUSTIN THE TRUST OF GWYNNE TAYLOR BRUNT JR.	3942	277	W/D	2 PARCELS 210.00
			4037	157	Re Recorded	
<p>DELETE COME 800 87-15-1-23/00 WITH 87-15-1-23/00 NAME</p>						
City	S.M.D.	E.D.	L.L.	Dimensions	Acreage	
					Return	Deed
					Plat	Comp.
					Used	
	Subdivision				Block	Lot
					Plat Bk.	Page
Brief Legal Description						



Name On Return:	MAP OLD: 2126	BLOCK	PAR 070	SUB 1A	FD-1	21-26		70A
Name On Deed: <i>GUNTER, B.</i>	NEW: 1506		019	GEN No		Map	Block	Parcel
Property Address: <i>N/S BATES LANE</i>	Property Acquired From:							
Acquired By:	Deed <input type="checkbox"/> Will <input type="checkbox"/>	Approximate Date Acquired:	Recorded Yes <input type="checkbox"/> No <input type="checkbox"/>	D.B. <input type="checkbox"/> Pg. <input type="checkbox"/>	Size: (Dim. or Ac.)			
Bounded By:	N.	S.	E.	W.				

Date	Grantor (From)	Grantee (To)	D.B.	Pg.	Type	W.D. Cons.
9-4-70	BATES FULLER C.	GUNTER, MR. & MRS. BEUNITA	108	247	WD	.50 RTT
7-14-75	Gunter, Bennis M. 1/2	Gunter, Betty J. 1/2	185	1	WD	—

City	G.M.D.	L.D.	L.L.	Dimensions	Acreage				
					Return	Deed	Plat	Comp.	Used
		21	1190	157.5 X 75					
Subdivision					Block	Lot	Plat Book	Page	

Brief Legal Description: *LL 1190 DIST 21*



Property Acquired From:
Acct. No.


Photo	Call No
-------	---------

15ND6		20
Map	Block	Parcel

Date	Grantor (From)	Grantee (To)	D.B.	Pg.	Type	W.D. Cons
12/10/99	BATES, MR. FULLER	GIBBAY INVESTMENT PARTNERS, INC	3942	271	GC	329.20
		ELINT V. AUSTIN		269	WD	
		THE TRUST OF GWYNNE TAYLOR BRUNT JR.	4037	154	Re Recorded	

DELETE W/ COMB SE
 WITH 87 PER
 W/ DWTS W/ JAN 21
 5/23/00

City	G.M.D.	L.D.	L.L.	Dimensions	Acreage = 2.05 AC				
					Return	Deed	Plat	Comp.	Used
Subdivision					Block	Lot	Plat Bk.	Page	
Brief Legal Description					ADJUSTED ACREAGE PER 1999 DEEDS 3942-269 = 371.2/14/00				



Name On Bates, H.M. MAP BLOCK PAR SUB FD-1
 Return: Acworth OLD: 2126 070
 Name On Deed: NEW: 1506 020 Cont No

21-26		70
Map	Block #	Parcel

Property Address: 5/8 ALABAMA RD. Property Acquired From:
 Acquired By: Deed Will Approximate Date Acquired: Recorded Yes No D.B. Pg. Size: (Dim. or Ac.)

Bounded By: N. S. E. W.

Date	Grantor (From)	Grantee (To)	D.B.	Pg.	Type	W.D. Cons.	
6/25/65	Bates, Mrs. Carrie	Bates, H.M.	810	310	W/D	—	
10/19/60	ASHLEY, MRS. MAE		58	123	W/D		
REC. 12/90	BATES, HARLEY ^{ESTATE} MAXWELL	BATES, FULLER CLINTON MR.	931	204	DOA	-0-	
	City	G.M.D.	L.D.	L.L.	Dimensions	Acreage	
	out		21	1190	300X271.5X1RREG. 315X420	Return	Deed
						3	3
							Plat
							Comp.
							Used
							DIM
	Subdivision		Block	Lot	Plat Book	Page	
Brief Legal Description: <u>H/L LL 1190 LD21</u>							

80-310

Book 71 Fol: 0479

1st & 2nd or L L 11 90 21 $\frac{E}{D}$

B.P. 210' from S/S of Alabama rd

210' S1/4

W1/4 315- to W.D. Tyson

210' N1/4 " " " "

315' E1/4 to B.P.
to N.M. Bates

B.P. 21 $\frac{E}{D}$ 215 100 >

Book 68 Fol: 45-3

S/S Alabama rd.

210' from N, S land line

210' S1/4

105' W1/4

210' N1/4

105' to B.P.

71/479

68/453


58/123

Property Acquired From: 21-23-34	MAP BLOCK PAR SUB OLD: 2126 NEW: 1506	034 B	21-26		34B
Acct. No.		FO210	Map	Block	Parcel

Date	Grantor (From)	Grantee (To)	D.B.	Pg.	Type	W.D. Cons
5-5-86	Hairston Associates	Glass Menagerie, The	530	654	WD	240.00
11-26-86	Glass Menagerie, The	Equiprop Investment, Inc.	583	97	WD	290.00
12/29/92	EQUIPROP INVESTMENTS INC.	CHAN JOO LEE, JOSEPH H. &	1364	102	W	160.00

City	G.M.D.	L.D.	L.L.	Dimensions	Acreage				
					Return	Deed	Plat	Comp.	Used
		21	1187			1.073			1.07
Subdivision					Block	Lot	Plat Bk.	Page	

Brief Legal Description



-MAP BLOCK PAR SUB
 Property Acquired From: OLD: 2126 034
 Acct. No. NEW: 1506 022


21-26		34
Map	Block	Parcel

Date	Grantor (From)	Grantee (To)	D.B.	Pg.	Type	W.D. Cons
1/91	FUND 1 & FUND 2 CHEROKEE	FUND 1 & FUND 2 CHEROKEE TUCKER	998	172	Q/C	-0-
8/1/95	FUND I & FUND II TUCKER-CHEROKEE	NATIONSBANK OF GEORGIA	2313	218	LTD W/D	7,000. ⁰⁰
11/1/99	THE BANK OF NEW YORK NATIONSBANK OF GEORGIA	FUND I, II, II-OW, VI AND VII ASSOCIATES	3953	288	LTD W/D	-0-
10/1/01	FUND I, II, II-OW, VI AND VII ASSOCIATES	IPF/CHEROKEE LIMITED PARTNERSHIP	4820	390	LTD WD	8,660. ⁰⁰
10/1/01	FUND I, II, II-OW, VI, AND VII ASSOCIATES	" " " "	4820	396	Q/C	-0-
10/1/01	FUND I, II, II-OW, VI, AND VII ASSOCIATES	" " " "	4820	402	ASSIGNMENT OF DECLARATION	-0-

City	G.M.D.	L.D.	L.L.	Dimensions	Acreage				
				*X 12.31 AC *X 12.41 AC	Return	Deed	Plat	Comp.	Used
		21	1187			12.43			


Subdivision	Block	Lot	Plat Bk.	Page

Brief Legal Description *X. 0.16 AC ± USED FOR R/W PER 2003 DEED 6441-51. 12/18/03
 *X. 10 AC USED FOR R/W PER 2005 DEED 8260-342. 10/26/05



Name On Return:				21-26		34	
Name On Deed:				Photo		Call No.	
Property Address:				Property Acquired From:			
Acquired By:	Deed Will	Approximate Date Acquired:	Recorded Yes No	D.B. Pg.	Size: (Dim. or Ac.)		
Bounded By:	N.	S.	E.	W.			

Date	Grantor (From)	Grantee (To)	D.B.	Pg.	Type	W.D. Cons.					
2/78	BATTLE, Mrs. Emory C.	DONALD TYSON CONST. Co.	234	4	Exc. Deed	48 ⁰⁰					
4-85	Donald Tyson Const.	Hairstan Associates	453	671	WD	645.80					
6-87	HAIRSTAN, ASSOCIATES, INC.	FUND I & FUND II CHEROKEE Co	639	381	4 ^{WD}	767.80					
City		G.M.D.	L.D.	L.L.	Dimensions	1255 AC	Return	Deed	Plat	Comp	Used
			21	1187							
Subdivision							Block	Lot	Plat Book	Page	
Brief Legal Description:											



Name On TYSON, R.E.
 Return: R+3 Ackworth, Ga
 Name On
 Deed:

2-44 89
 Photo Call No.

FD-1
 21-26 34
 Map Block Parcel

Property Address: N/S ALABAMA RD. Property Acquired From: 11440
 Acquired By: Deed ___ Will ___ Approximate Date Acquired: Recorded Yes ___ No ___ D.B. ___ Pg. ___ Size: (Dim. or Ac.)
 Bounded By: N. S. E. W.

Date	Grantor (From)	Grantee (To)	D.B.	Pg.	Type	W.D.Cons.
10/1/35	TYSON, R.E. EST.	DONALD TYSON	1	510	TC	
11/11/74	DONALD TYSON	BATTLE, EMORY ^{1/2 int.} TYSON, DONALD	168	108	W	
2/78	TYSON, DONALD	DONALD TYSON CONST. ^{1/2 int.} Co. INC	234	627	W	28 ⁰⁰
	City	G.M.D.	L.D.	L.L.	Dimensions	Acreage
			21	1107	14.53	17.17
					Return	Deed
					-	-
					Plat	Comp.
					-	-
					Used	26
					26	
	Subdivision	Block	Lot	Plat Book	Page	
Brief Legal Description: 1726 Ac LL 1107 LD 21						

101/71-72-256

LL 1187

8 1/2

④ #44 - 439

② #1 - 510

73/577

68/453

63/513, 515, 528

58/123, 140

Property
 Acquired From: 212
 Acct. No.

MAP BLOCK PAR SUB
 OLD: 2126 034 D
 NEW: 1506 023


<u>2126</u>		<u>34D</u>
Map	Block	Parcel

Date	Grantor (From)	Grantee (To)	D.B.	Pg.	Type	W.D. Cons
3-87	GLASS MENAGERIE, THE	ABBLOTT, ^{BETTY ANN} LAWRENCE E	614	529	W	175. ⁰⁰
5-87	^{BETTY ANN} ABBLOTT, LAWRENCE E	BELLS FERRY, LTD.	627	511	W	175. ⁰⁰

City	G.M.D.	L.D.	L.L.	Dimensions	Acreage				
		21	1187		Return	Deed	Plat	Comp.	Used
						419			42

Subdivision	Block	Lot	Plat Bk.	Page

Brief Legal Description




MAP BLOCK PAR SUB
 OLD: 2126 034 C
 Acquired From: 21-2
 Acct. No. NEW: 1506 024

2126		34C
Map	Block	Parcel

Date	Grantor (From)	Grantee (To)	D.B.	Pg.	Type	W.D. Cons
5-5-86	Hairston Associates,	Glass Menagerie, The	530	657	L.P.	295.00
2/88	THE GLASS MENAGERIE	JIFFY LUBE INTERNATIONAL OF MARYLAND, INC.	694 692	207 83	REPOC W	1. 186.00
12/88	JIFFY LUBE INT. OF MARYLAND, INC.	JIFFY LUBE INSURED INCOME PARTNERS.	775	158	W	1.00

City	G.M.D.	L.D.	L.L.	Dimensions	Acreage			
		21	1187	*.44 AC	Return	Deed	Plat Comp.	Used
						919		92
Subdivision					Block	Lot	Plat Bk.	Page

Brief Legal Description: *.057 AC ± USED FOR R/W PER 2005 DEED 7803-139. 5/2/05



Property Acquired From: 21-26-21	MAP BLOCK PAR SUB. OLD: 2126-21	021	E.	2126	Block	21E
Acct. No.	NEW: 1506	063	Call No			

Date	Grantor (From)	Grantee (To)	D.B.	Pg.	Type	W.D. Cons
7-87	Tyson, W. O. ^{ESTATE}	BROWN, PHYLLIS ANN	646	390	E/D	-0-
7-87	Tyson, Billy	" " " "	646	391	QC	-0-

WITH 2126-21B
 PER OWNERS
 P.A. REQUEST
 9/23/93

City	G.M.D.	L.D.	L.L.	Dimensions	Acreage				
			1260		Return	Deed	Plat	Comp.	Used
						153			
Subdivision					Block	Lot	Plat Bk.	Page	
Brief Legal Description									



Property Acquired From:
 Acct. No.

MAP BLOCK PAR. SUB
 OLD: 2126 021 B
 NEW: 1506 064

21-26 21B
 Map Block Parcel

Apr. 8/15/61

COMBINE

Date	Grantor (From)	Grantee (To)	D.B.	Pg.	Type	W.D. Cons
7/84	Brown, Billy Brown REGINA ANN	LESLIE, REGINA SUE	#18	545	13 Elec dead under power	-0-
10-PT	LESLIE REGINA SUE	BROWN, REGINA ANN	669	259	QC	-0-
9/60	BROWN REGINA ANN B.O.A.	GARNER, NANCY & WILLIAM G	4472	184	Conveyance deed	-

DEED WITH 15% OWNERS RESERVE 3-19-01

City	G.M.D.	L.D.	L.L.	Dimensions	Acreage			
		21	1260		Return	Deed	Plat Comp.	Used
						2.0		2

Subdivision	Block	Lot	Plat Bk.	Page

Brief Legal Description: PARCEL 21-26-21E COMBINED PER OWNER & B.O.A.
 OFFICE REQUEST 9/23/93



Property Acquired From:
Aest. No. 64

Photo Call No

15-6 Map Block 64A Parcel

REC 3/15/01 9:22 AM

Date	Grantor (From)	Grantee (To)	D.B.	Pg.	Type	W.D. Cons
11/7/96	BROWN, REGINA ANN	GARNER, NANCY & WILLIAM G.	3294	189	W/D	-0
9/2000	"	" " "	4472	184	Consecutive deed	-

DELETE & COMBINE WITH 15 NOV-65 PER OWNER & TAX REQUEST 3-19-01

City	G.M.D.	L.D.	L.L.	Dimensions	Acreage				
					Return	Deed	Plat	Comp.	Used
		21	1260			3.53		1.53	1.53
Subdivision					Block	Lot	Plat BK.		Page

Brief Legal Description DEED CALLS FOR 3.53 AC BUT DESCRIPTION ENCL. COVERS 1.53 AC



Property Acquired From:
Acct. No.

MAP BLOCK PAR SUB
OLD: 2126 021 A
NEW: 1506 065

21-26
Map Block Parcel
21A

SEE 9522-90 CORRECTIVE

Date	Grantor (From)	Grantee (To)	D.B.	Pg.	Type	W.D.Cons
7/84	Tyson, Billy Brown, REGINA ANN	GARNER, W. GARY NANCY B.	418	543	Co. Ed deed under power	-0-
10-85	W. Gary Garner Nancy B.	Garner W. G. & WT.	491	27	WD	-0-
4/16/93	WILLIAM T. GARNER, WILLIAM G. &	NANCY B. GARNER W. GARY &	8239 1450	244 34	DE W/D	-0-
3/7/07	NANCY B. GARNER W. GARY &	ANDREW FINANCIAL GROUP, INC	9522	93	WD	501. ⁰⁰
10/23/07	ANDREW FINANCIAL GROUP, INC	THE HOPEQUEST MINISTRY GROUP, INC	990B	38	WD	565. ⁰⁰

City	G.M.D.	L.D.	L.L.	Dimensions	Acreage		5.04		
		21	1260	5.07 *9.57 AC	Return	Deed	Plat	Comp.	Used
						507			507
Subdivision					Block	Lot	Plat	BK.	Page
**ADJUSTED ACREAGE PER 2007 DEED 990B-38. 11/5/07									

Brief Legal Description 11/17/93 Connected acreage back to 5.04 ac for parcel & B.O.E. Not sure where G.O.P came about. * DEED 1450/34 HAS NO DESCRIPTION. ASSUMED THEY MEANT TO COVER ALL THIS PARCEL.

* PARCELS 64, 64A & 66 COMBINED WITH THIS PARCEL PER OWNER'S ASSESSORS REQUEST 3-19-01



Name On Return:	- MAP - BLOCK PAR - SUB - OLD: 2126	021 C	21-26		2/C
Name On Deed:	NEW: 1506	066 to	Map	Block	Parcel

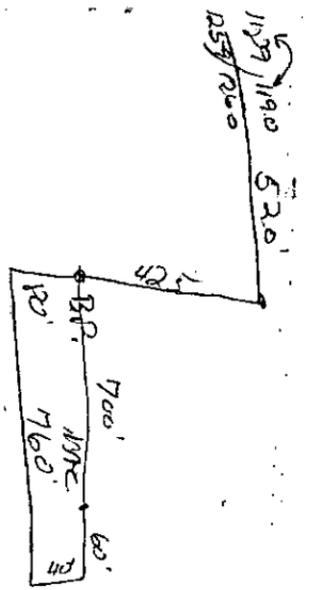
Property Address:	Property Acquired From: 21-26-21				
Acquired By:	Deed Will: <input checked="" type="checkbox"/> <input type="checkbox"/>	Approximate Date Acquired:	Recorded Yes ___ No ___	D.B. ___ Pg. ___	Size: (Dim. or Ac.)
Bounded By:	S.	E.	W.		

Date	Granted (From)	Grantee (To)	D.B.	Pg.	Type	W.D.Cons.
2-85	Tyson, W. Gary & Nancy B. Estate	Garner, W. Gary & Nancy B.	442	117	WD	-0-

City	G.M.D.	L.D.	L.L.	Dimensions	Acreage					
					Return	Deed	Plat	Comp.	Used	
		21	1260			1.0			1.0	
Subdivision					Block	Lot	Plat Book	Page		

Brief Legal Description:

DELETED WITH OWNER'S ASSESSORS 3-19-85



Property Acquired From: 21-6
 Acct. No.

MAP BLOCK PAR SUB
 OLD: 2126 : 021 : D
 NEW: 1506 : 067 : D

21-26		210
Map	Block	Parcel

Date	Grantor (From)	Grantee (To)	D.B.	Pg.	Type	W.D. Cons
1/86	Millholland, Howard	Granhalm, Harold A. & Anne W.	584	398	WD	10.80
11/4/93	GRONHOLM, HAROLD	GREGORY LANE TWO LTD. PARTNERSHIP	1636	137	W/D	1.80


DELETE & COMPLETE WITH 21-26-1993

11/23/13

1/2/94

City	G.M.D.	L.D.	L.A.	Dimensions	Acreage				
		21	100	1/2	Return	Deed	Plat	Comp.	Used
						.00			.66
						1.57			
Subdivision					Block	Lot	Plat	Bk.	Page

Brief Legal Description



Property Acquired From:
Acct. No.:

Photo	Call No
-------	---------

15N06		68
Map	Block	Parcel

Date	Grantor (From)	Grantee (To)	D.B.	Pg.	Type	W.D. Cons
10/30/98	Bradley R. Hicks, James Keith	Hicks, Bradley R. Hicks, James K. E. Patti	3371	112	JNT. W/D	-0-
6/22/04	HICKS, BRADLEY R.	HICKS, PATTI L. JAMES K.	7236	105	QC	-0-

City	G.M.D.	L.D.	L.L.	Dimensions	Acreage 2 AC				
		21	1260		Return	Deed	Plat	Comp.	Used
Subdivision					Block	Lot	Plat Bk.	Page	
GRONHOLM SD						5			
Brief Legal Description									



FD-1

Name On Return:	MAP	BLOCK	PAR	SUB	21-26		18A
Name On Deed:	OLD: 2126		018	A	Map	Block	Parcel
Property Address:	NEW: 1506		068		Acquired From:		
Acquired By:	Deed <input type="checkbox"/> Will <input type="checkbox"/>	Approximate Date Acquired:	Recorded Yes <input type="checkbox"/> No <input type="checkbox"/>	D.B. <input type="checkbox"/> Pg. <input type="checkbox"/>	Size: (Dim. or Ac.)		
Bounded By:	N.	S.	E.	W.			

Date	Grantor (From)	Grantee (To)			D.B.	Pg.	Type	W.D. Cons.	
1973	BUTTRAM, TRAVIS E	Crawley, Robert & Joan			141	673	W	6 ⁰⁰	
10-28-76	CRAWLEY, Robert & Joan	Carpenter, Harley E. + Margaret A.			206	722	W	9 ⁵⁰	
10/2/97	Carpenter, Margaret A. & Harley E.	HICKS, Bradley R. & James Keith			2866	60	W/D	133 ⁵⁰	
City		G.M.B.	L.D.	L.L.	Dimensions		Acreage		
			21	1260	Return	Deed	Plat	Comp.	Used
						2	2	2	2
Subdivision					Block	Lot	Plat Book	Page	
Gronholm S.D.						5			
Brief Legal Description:									

FD-1

Name On Return:

2-44
Photo Call No.

21-26 1BA
Map Block Parcel

Name On Deed: CERLACH, RICHARD, HARRIET

Property Address: W/S S.R. 92

Property Acquired From:

Acquired By: Deed Will Approximate Date Acquired: Recorded Yes No D.B. Pg. Size: (Dim. or Ac.)


Bounded By: N. S. E. W.

Date	Grantor (From)	Grantee (To)	D.B.	Pg.	Type	W.D. Cons.
4/27/70	GRONHOLM		106	203	WD	#3 95
3/27/72	^{Harriett} CERLACH, RICHARD &	MACAULEY, JOHN J.	123	48	W/D	1.00
12-15-73	MACAULEY, JOHN J.	BUTTRAM TRAVIS E.	135	425	W	2.00

City	G.M.D.	L.D.	L.L.	Dimensions	Acreage				
					Return	Deed	Plat	Comp.	Used
	817	21	1260					ZAC	ZAC

Subdivision	Block	Lot	Plat Book	Page

Brief Legal Description: 2 AC LL 1260 LD 21



Name On R-3 MAP - BLOCK PAR. SUB.
 Return: Acwor OLD: 2126 18
 Name On Gronholm NEW: 1506 069
 Deed: Gronholm

FD-1

21-26		18
Map	Block	Parcel

53

Property w/ Address: SR 92 Property Acquired From:
 Acquired Deed Will Approximate Date Acquired: Recorded Yes No D.B. Pg. Size: (Dim. or Ac.)
 Bounded By: N. S. E. W.

Date	Grantor (From)	Grantee (To)	D.B.	Pg.	Type	W.D.Cons.
5/30/64	WALDRIP, G.T. & FLOY	HAROLD & ANNE GRONHOLM	77	162	WD	2
11/4/93	GRONHOLM, HAROLD & ANNE	GREGORY LANE TWO LTD. PARTNERSHIP	11036	137	W/D	125.20
3/31/94	GRONHOLM, HAROLD & ANNE	GREGORY LANE TWO LIMITED PARTNERSHIP	1794	42	CWD	-0-

City	G.M.D.	L.D. ²¹	L. ¹²⁶⁰	Dimensions	Acreage	Return	Deed	Plat	Comp.	Used	
		1260/1225/1296	21/15	*3.29 AC.±	1.3 AC.±	-	50	2126	45	45	
Subdivision					Block	Lot	Plat Book	Page			

Brief Legal Description: 48 AC LL 1260/1225, 1296 LD 21/15 ± PARCEL
2126-21D COMBINED PER 1993 DEED 11036/137 1-27-94 **SEE 1996 DC 2399-279
FROM BOARD OF CHAIRMAN MEMBERS OF CHEYENNE CO TO GREGORY LANE TWO FOR RELEASE OF JUD IN
PART OF GREGORY LANE 977 No CHANGE MADE 2/30/96

GEORGE HOLLY

204c to NOLAN 117-76

ZACT to GERACH → 106-203

3AC TO CHESTER → ~~103-553~~ 103-416

2.20 AC to JOHNSON → 102-209-210

Property Acquired From: 21-2	MAP BLOCK OLD: 12126	PAR SUB 018 J	21-26	18J
Acct. No.	NEW: 1506	Photo Call No 069 A	Map	Block Parcel

Date	Grantor (From)	Grantee (To)	D.B.	Pg.	Type	W.D. Cons
12/14/92	ANNE GRONHOLM, HAROLD F	GREGORY LANE LTD. PARTNERSHIP	1356	299	W	207.20

City	G.M.D.	L.D.	L.L.	Dimensions	Acreage				
					Return	Deed	Plat	Comp.	Used
		21	1260			5.46±			5.46±
Subdivision					Block	Lot	Plat Bk.	Page	

Brief Legal Description

51
111

111111

Property Acquired From:
Acct. No.

Photo	Call No
-------	---------

15-6		70
Map	Block	Parcel

Date	Grantor (From)	Grantee (To)	D.B.	Pg.	Type	W.D. Cons
7/31/97	MARDAN POND ASSOCIATES	DAN POND, INC. 50% Int MARTIN PAUL T. 50% Int	2787	139 145	W/D DC	-0-
2/31/97	MARTIN PAUL T.	50% Int. THE DANIEL FAMILY TRUST	2787	153 147	LTD W/D	2,967. ⁵⁰
4/24/98	DAN POND, INC. THE DANIEL FAMILY TRUST	WALDANVEST, LLC	3101	178	LTD W/D	
1/30/06	WALDANVEST LLC	BELMONT INVESTMENTS, LLC	8542	77	LTD LTD	2 TRACTS 7,360. ⁰⁰
1/20/06	BELMONT INVESTMENTS, LLC	WALDAN POND, LLC	8578	10129 384	REREC W/D	7,750. ⁰⁰

City	G.M.D.	L.D.	L.L.	Dimensions	Acreage 2.25 AC				
		15	1225		Return	Deed	Plat	Comp.	Used
		21	1860						

Subdivision	Block	Lot	Plat Bk.	Page

Brief Legal Description

Property Acquired From:	MAP OLD: 2126	BLOCK	PAR 022	SUB A	21-26		22A
Acct. No.	NEW: 1506		L070	Ca.	Map	Block	Parcel

Date	Grantor (From)	Grantee (To)	D.B.	Pg.	Type	W.D. Cons	
4/85 12/83	REBECCA C. MOTES, MILES JR.	DRUST, DENNIS M.	456 383	517 303	(CWD) W	0- 150.00	
4-16-86	Drust, Dennis M.	Walden Pond Associates	524	77	L/W/O	63.50	
5/86	Hess, Phillip C.	" " "	524	82	LTD W/O	? 1.31A 402.00 *	
6/88	WALDEN POND ASSOCIATES	MARDAN POND ASSOCIATES	721	507	LTD W/O	-0	
6-88	MARDAN POND ASSOCIATES	MARTIN, PAUL T.	761	607	LTD W/O	450.00	
1/2/91	MARTIN, PAUL T.	MARDAN POND ASSOCIATES	1228	809	W	4,650.00	
City		G.M.D.	L.D.	L.L.	Dimensions	Acreage 12.25	
			21	1260		Return Deed Plat Comp. Used	
Subdivision					Block	Lot	Plat Bk. Page
Brief Legal Description * 86 deed 524/82							

6-29-92 REC.




Property Acquired From:	MAP BLOCK PAR SUB OLD: 2126	022	C	21-26		22C
Acct. No.	NEW: 1506	0710	Call No	Map	Block	Parcel

Date	Grantor (From)	Grantee (To)	D.B.	Pg.	Type	W.D. Cons
12/84	NOTES, MILES JR. REBECCA C.	Kelly, JOHN I.	435	544	W	100 ⁰⁰

City	G.M.D.	L.D.	L.L.	Dimensions	Acreage			
					Return	Deed	Plat Comp.	Used
		21	1,260 1,225			.685		.69
Subdivision					Block	Lot	Plat Bk.	Page

Brief Legal Description



Property	MAP	BLOCK	PAR	SUB			
Acquired From: <i>Didn't</i>	OLD: 2126		022	D			
Acct. No. <i>Revised</i>	NEW: 1506		072			21-26	22D
						Map	Block Parcel

Date	Grantor (From)	Grantee (To)	D.B.	Pg.	Type	W.D. Cons	
2/86	MILES JR. MOTES, REBECCA C.	HICKS, GREGORY A. JAMES K.	511	470	W	72.50	
11/1/93	HICKS, GREGORY A.	HICKS, JAMES KEITH	11662	136	QC	2.00	
10/10/00	HICKS, JAMES KEITH MILES MOTES ELECTRICAL CONTRACTOR, INC.	MILES MOTES ELECTRICAL CONTRACTOR, INC.	4357	13	W/D	-0-	
12/11/00	MILES MOTES ELECTRICAL CONTRACTOR, INC.	McCLURE, DONALD E	4401	36	WD	120.00	
City		G.M.D.	L.D.	L.L.	Dimensions	Acreage	
			21	1260		Return	Deed
							Plat
							Comp.
							Used
							.5+
Subdivision/5					1225	Block	Lot
						Plat Bk.	Page
Brief Legal Description							



Name On Return:	Hill, Le	MAP OLD: 2126	BLOCK	PAR 024	SUB	FD#1		
Name On Deed:	Ac	NEW: 1506	073	Coil		21-26		24
						Map	Block	Parcel

Property Address:	w/s SR 92	Property Acquired From:	
-------------------	-----------	-------------------------	--

Acquired By:	Deed Will	Approximate Date Acquired:	Recorded Yes No	D.B. Pg.	Size (Dim. or Ac.)
--------------	-----------	----------------------------	-----------------	----------	--------------------

Bounded By:	N.	E.	W.
-------------	----	----	----

Date	Grantor (From)	Grantee (To)	D.B.	Pg.	Type	W.D. Cons.
8/2/66	Barbara Nell Hardeman Winsle	Hill Lewis J & Barbara J	117	433	WD	12 10 E.R.S
2/8/93	BARBARA JEAN HILL LEWIS	THE REVOCABLE TRUST OF LEWIS J. & BARBARA JEAN HILL	1451	258	QC	-0-

City	G.M.D.	L.D.	LD	Dimensions	296	Acreage 4.2 AC			
out			19 02 24	15 AC	Return	Deed	Plat	Comp.	Used
			1189	2.9 AC	6	2	-	5.5	6

Subdivision	Block	Lot	Plat Book	Page
			PART 3	13

Brief Legal Description: 6 AC. LL 1224/1189 LD 15/31 ~~X~~.05 AC ~~±~~
 USED FOR R/W PER DEED 1475/112.

285-411
 15th 21st
 LL 1224 + 1189

BP intersection of LD between LD 21
 at LD 15 west SW 1/4 R/W of Belle Ferry Rd.
 SE 1/4 along SW 1/4 R/W of " " "
 " " " " " " "
 116' to R/W cor, SE 1/4 along SW 1/4
 R/W of Belle Ferry Rd. 169' to con
 SE 1/4 along SW 1/4 Q/W of Belle Ferry Rd.
 291' to con, N 89° 37' W 188' to con
 on W line of 221224 N 3° 0' W
 along W line of 221224 95' to con
 N 90° 0' W along S line of 221189 460'
 to center of Spring Branch that intersects
 S line of 221189. NW 1/4 along Branch
 265' to con. intersected by ditch
 NE 1/4 along ditch 455' E to pt
 S 90° W center Old Belle Ferry Rd.
 on S bank of ditch, N 90° E
 113' to SW 1/4 R/W of New
 Belle Ferry Rd + BP

1169 0
 399
 399
 399

379
 390
 399

379
 390
 399
 569
 80

Property	MAP	BLOCK	PAR	SUB
Acquired From: 212	OLD: 2126		024	C
Acct. No.	NEW: 1506		073	A

2126		24C
Map	Block	Parcel

Date	Grantor (From)	Grantee (To)	D.B.	Pg.	Type	W.D. Cons
6/5/92	BARBARA J. HILL, LEWIS J.	MYRNA P. HERMAN, MILTON S.	1214	142	W	126. ⁰⁰
6/1/95	MYRNA P. HERMAN, MILTON S.	TRACY L. HERMAN, DOUGLAS S.	2141	337	W/D	-0-
7/18/01	AKA TRACY L. AVIS HERMAN, TRACY	HERMAN, DOUGLAS SAMUEL	* 4727	10	QC	-0-
7/18/01	HERMAN, DOUGLAS SAMUEL	LARKIN, EDWARD M. HERMAN, DOUGLAS S.	* 4727	11	W/D	3,050. ⁰⁰
		D.B.A. PLAZA ENTERPRISE				
10/22/07	HERMAN, DOUGLAS S. LARKIN, EDWARD M.	77723, LLC	9925	327 325	QC QC	713. ⁵⁰
	City	G.M.D.	L.D.	L.L.	Dimensions	Acreage
			15	1224		3.37 AC
			21	1189		
	Subdivision	Block	Lot	Plat	Bk.	Page
Brief Legal Description * PARCELS 73C & 73D COMBINED PER TAX ACCESSORS OFFICE						
REQUEST. 3/5/97 * LEGAL DESCRIPTION DON'T CLOSE? ASSUMED N/C'S						

1994 or 1995

PH # 975-8548


Property	MAP	BLOCK	PAR	SUB	2126	24D	
Acquired From: 2/2'	OLD: 42126		024	D			
Acct. No.	NEW: 1506		Photo	Call No	Map	Block	Parcel
			073	B			

Date	Grantor (From)	Grantee (To)	D.B.	Pg.	Type	W.D.	Cons
8/13/92	HILL, BARBARA J. & LEWIS J.	WILLIS, JOSEPH L.	1270	222	W	93	80

City	G.M.D.	L.D.	L.L.	Dimensions	Acreage *1.247 AC				
		15	1124		Return	Deed	Plat	Comp.	Used
		21	1189	*1.22 AC				125	HP.

Subdivision	Block	Lot	Plat Bk.	Page

Brief Legal Description * .003 AC USED FOR R/W PER 1995 DEED 2041-287, 4/28/95
 ** .031 AC * USED FOR R/W PER 1993 DEED REC 7-10-95 2123-B4, 8/29/95



Property Acquired From:
Acct. No. 73

Photo	Call No
-------	---------


15-6		73C
Map	Block	Parcel

Date	Grantor (From)	Grantee (To)	D.B.	Pg.	Type	W.D. Cons
11/4/94	THE REVOCABLE TRUST OF LEWIS J. HILL	HERMAN, DOUG	1974	27	W/D	129.00
11/4/94	HERMAN, DOUG COMBINE	HERMAN, DOUG TRACY	1974	35	W/D	-0-

DELETE &
WITH 73A PER
ASSESSORS OFFICE
3/5/97

City	G.M.D.	L.D.	L.L.	Dimensions	Acreage				
		15	1224		Return	Deed	Plat	Comp.	Used
		21	1189			1.37			1.37
Subdivision					Block	Lot	Plat	Bk.	Page

Brief Legal Description



Property Acquired From:
Acct. No. 73

Photo	Call No
-------	---------

15-6		73D
Map	Block	Parcel

Date	Grantor (From)	Grantee (To)	D.B.	Pg.	Type	W.D.Cons					
5/5/95	THE REVOCABLE TRUST OF LEWIS J & BARBARA JEAN BULL	HERMAN, TRACY & JONG	2080	293	W/D	127.50					
<p>DELETE & COMBINE WITH 73A PER TAX OFFICE REQUEST 3/5/97</p>											
City			G.M.D.	L.D.	L.L.	Dimensions	Acreage				
				21	1189		Return	Deed	Plat	Comp.	Used
				15	1224			1			1
Subdivision							Block	Lot	Plat	Bk.	Page
Brief Legal Description											



Property Acquired From:
Acct. No.

Photo	Call No
-------	---------

15ND6		74
Map	Block	Parcel

Date	Grantor (From)	Grantee (To)	D.B.	Pg.	Type	W.D. Cons
10/14/99	TURNER, JOHN R.	CPS ENTERPRISES, LLP	3871	133	W/D	2,462.10
6/30/05	CPS ENTERPRISES, LLP	C & V INVESTMENT CORP.	8025	94 89	OC LTD	3,700.18

City	G.M.D.	L.D.	L.L.	Dimensions	Acreage 8.03 AC				
					Return	Deed	Plat	Comp.	Used
		21	1189	*B AC ±					


Subdivision	Block	Lot	Plat Bk.	Page

Brief Legal Description * .025 AC ± USED FOR R/W PER 8023 DEED 6593-408 2/2/04



Name On Return:	MAP: 2126	BLOCK: 025	PAR: 074	SUB: Call No.	21-26		25
Name On Deed:	NEW: 1506				Map	Block	Parcel
Property Address:	Property Acquired From:						
Acquired By:	Deed Will	Approximate Date Acquired:	Recorded Yes No	D.B. Pg.	Size: (Dim. or Ac.)		
Bounded By:	N.	S.	E.	W.			

Date	Grantor (From)	Grantee (To)	D.B.	Pg.	Type	W.D. Cons.	
11/78	SPBE ASSOCIATES INC	BELL'S FERRY ASSOCIATES	251	2	W	-0-	
6/82	BELL'S FERRY ASSOCIATES	BELL'S FERRY LANDING, LTD.	323	440	W	648 ⁰⁰	
6/2/97	BELL'S FERRY LANDING, LTD.	TURNER, JOHN R.	8758	241 237	LTD W/D	2,300 ⁰⁰	
	City	G.M.D.	L.D.	L.L.	Dimensions	Acres	
			21	1189	825 AC -821 AC	9.39 AC	
	Subdivision	*8.247 AC.		Block	Lot	Plat Book	Page
		**8.03 AC					
Brief Legal Description: *0.003 AC ± USED FOR R/W PER 1995 DEED 2041-290 4/28/95							
**ADJUSTED ACREAGE PER 1997 DEED 8758-237. 9/22/97							



Name On Return: *R#3 Acworth, GA*

Name On Deed: *CANTON, GA ROACH, THOMAS A*

Property Address: *w/s SR92*

Property Acquired From:

Acquired By: Deed Will Approximate Date Acquired:

Recorded Yes No

D.B. Pg.

Size: (Dim. or Ac.)

Bounded By:

N.

S.

E.

W.

2-44 58
Photo Call No.

FD-1
21-26 25
Map Block Parcel

Date	Grantor (From)	Grantee (To)	D.B.	Pg.	Type	W.D.Cons.
3/31/66	GODDARD, Ruby C	BARRETT	83	469	WD	15.20 TBS
4/8/66	CARL BARRETT	THOMAS A. ROACH	117	192	WD	—
4/78	ROACH, THOMAS A.	SPB & ASSOCIATES INC	257 237	24 217	Conjunction W	— 225 ⁰¹

City	G.M.D.	L.D.	L.L.	Dimensions	Acreage 10.05				
					Return	Deed	Plat	Comp.	Used
		21	1189		—	15		6	6

Subdivision	Block	Lot	Plat Book	Page

Brief Legal Description: *LL 1189, LD 21*

9.39 AC.

117-192

cup

Property	MAP	BLOCK	PAR	SUB	21-26	25B	
Acquired From: 21-26	OLD: 2126		025	B			
Acct. No.	NEW: 1506		Photo	Call No	Map	Block	Parcel
			074	A			


REC
15-92

Date	Grantor (From)	Grantee (To)	D.B.	Pg.	Type	W.D. Cons
12/23/92	BELLS FERRY LANDING LTD.	WAFFLE HOUSE, INC.	1364	337	LTD W/D	200.00

City	G.M.D.	L.D.	L.L.	Dimensions	Acreage * .54 AC				
		21	1189		Return	Deed	Plat	Comp.	Used
								59	59 HP.

Subdivision	Block	Lot	Plat Bk.	Page

Brief Legal Description * .048 AC. ± USED FOR R/W PER DEED 1542/49.




Property Acquired From:	MAP: 2126	BLOCK: 2126	PAR: 025	SUB: A	2126 Map	Block	25A Parcel
Acct. No.:	NEW: 1506		Photo: 075	Call No:			

Date	Grantor (From)	Grantee (To)	D.B.	Pg.	Type	W.D. Cons
5/90	BAGLEY, CHARLES P. ^{ESTATE}	TRUST CO. BANK	873	596	E/D	-0-
2/15/95	CHEROKEE COUNTY	" "	2052	96	LTD W/D	30'x90' -0-
12/16/97	TRUST CO. BANK	BITHLD LTD.	2995	228	W/D	

City	G.M.D.	L.D.	L.L.	Dimensions	Acreage: 4997 ^{2.46 AC}				
		21	1189		Return	Deed	Plat	Comp.	Used
						.521			

Subdivision	Block	Lot	Plat	Bk.	Page

Brief Legal Description: ~~X~~ .035 AC ± USED FOR R/W PER 1995 DEED 2052-92 6/7/95



Name On Return:

Photo Call No.

21-26 25A
Map Block Parcel

Name On Deed:

Property Address:

Property Acquired From: 21-26-25

Acquired By: Deed Will Approximate Date Acquired: Recorded Yes No D.B. Pg. Size: (Dim. or Ac.)

Bounded By: N. S. E. W.

Date	Grantor (From)	Grantee (To)	D.B.	Pg.	Type	W.D.Cons.
4-85	Bells Ferry Landing, Ltd.	Commercial Dev. Group	450	333	WD	120.00
9-85	Commercial Dev. Group	Continental Corp.	481	345	WD	459.50
REC. 1-3-89	CONTINENTAL CORP.	TRUST CO. BANK w/w CHARLES P. BAGLEY	701	313	WD	410.00
City		G.M.D.	L.D.	L.L.	Dimensions	Acreage 4949 ±
			21	1189		Return Deed Plat Comp Used
Subdivision			Block	Lot	Plat Book	Page

Brief Legal Description:

FOUND & CORSE
7-24-00

Name On Return: Meeks, C.J. Acworth, G.
 Name On Deed:
 MAP .BLOCK PAR SUB
 OLD: 2126 .017
 NEW: 1506 076

FD-1
 21-26 17
 Map Block Parcel

Property Address: 5/5 ALABAMA RD
 Property Acquired From:
 Acquired By: Deed Will Approximate Date Acquired: Recorded Yes No D.B. Pg. Size (Dim. or Ac.)
 Bounded By: N. S. E. W.

Date	Grantor (From)	Grantee (To)	D.B.	Pg.	Type	W.D. Cons.
5/26/62	Goddard, Grady	Meeks, C. J.	67	541	WD	55 IRS
4/85	MEEKS, C.J.	MEEKS, MARY LOU	452	391	DOA	-0-

City out in	G.M.D.	L.D.	L.L.	Dimensions	*1.39AC ± Acreage				
		21	1189		Return	Deed	Plat	Comp.	Used
					2	2.97		117	119

Subdivision	Block	Lot	Plat Book	Page

Brief Legal Description: 1.49AC LL 1189 LD 21 * .098 AC ± USED FOR R/W PER DEED 1486/320.

1.49ac

67-541

42 1189 21 LD

Bp. Intersection of Old Alabama

Rd + Belle Ferry Rd.

5130E along E15 of Belle

Ferry Rd 552'

N 130E 490' to S15 of

Old Alabama Rd.

N 78°W 515 of Old Alabama

Rd 248' to intersection of

Old Alabama Rd + Belle Ferry Rd

+ Bp. Steamship stop

bounded on S by Belle Ferry Rd

E by C. D. Reed N by old

Alabama Rd

Property Acquired From:
Acct. No.

Photo	Call No
-------	---------

15N06		77
Map	Block	Parcel

Date	Grantor (From)	Grantee (To)	D.B.	Pg.	Type	W.D. Cons
		TRICO VII PETROLEUM, INC				
2/15/01	EXXON MOBIL FUELS MARKETING COMPANY	" " " "	4461	473	QC	-0-
1/30/06	TRICO VII PETROLEUM, INC	SEASIDE ENTERPRISES, INC	8580	20	LD	1.105. ¹⁰

City	G.M.D.	L.D.	L.L.	Dimensions	Acreage				
					Return	Deed	Plat	Comp.	Used
		21	1189			1.898			1.90


Subdivision	Block	Lot	Plat Bk.	Page

Brief Legal Description



Property Acquired From: 7	MAP: 2126	BLOCK: 075	PAR: F	SUB: 75F
Acct. No.	NEW: -1506	077		

Date	Grantor (From)	Grantee (To)	D.B.	Pg.	Type	W.D. Cons	
7/83	GODDARD, LEMON	ISAACSON, JOHNNY HARRISON, CARL	363	55	W	110 ⁰⁰	
10-10-86	EDWARDS, GEORGE	EDWARDS, GEORGE	571	219	QCD	—	
10-10-86	ISAACSON, JOHNNY + HARRISON, CARL +	WALLACE ENTERPRISES, INC.	571	221	WD	325 ⁰⁰	
12/8/97	Wallace Enterprises, Inc	B.S.P. Tiger, LLC	2934	325	WD ^{LTd}	1,456 ⁷⁰	
12/8/97	Wallace Enterprises, Inc	B.S.P. Tiger, LLC	2934	330	OC	-0-	
4/4/00	BSP TIGER, LLC	NORTH GEORGIA CONVENIENCE 98-B, LLC	4140 4080	304 163	DUP	450 ⁰⁰	
2/12/01	NORTH GEORGIA CONVENIENCE 98-B, LLC	TRICO III PETROLEUM, INC.	4461	469	WD ^{LTd}	473 ⁵⁰	
City		G.M.D.	L.D.	L.L.	Dimensions	Acreage 1.898	
			21	1189		Return Deed Plat Comp. Used	
						1.947	1.895
Subdivision					Block	Lot	Plat Bk. Page
Brief Legal Description							
Corrective DB 467-663							



Property Acquired From:
Acct. No.

Photo	Call No
-------	---------

15-6		78
Map	Block	Parcel

Date	Grantor (From)	Grantee (To)	D.B.	Pg.	Type	W.D. Cons
2/20/98	OYAMA, YASUHIKO	DUNBARTON PROPERTIES, LLC	3004	1161	W/P	277.00

City	G.M.D.	L.D.	L.L.	Dimensions	Acreage / F				
					Return	Deed	Plat	Comp.	Used
		21	1189						

Subdivision	Block	Lot	Plat Bk.	Page

Brief Legal Description



Property
Acquired From:
Acct. No.

MAP BLOCK PAR SUB
OLD: 2126 75 D
NEW: 1506 078 Call No.

21-26		75D
Map	Block	Parcel


Date	Grantor (From)	Grantee (To)	D.B.	Pg.	Type	W.D. Cons					
6-85	Phillips William Jo ^{1/2 int}	King J.D. ^{1/2 int}	476	258	WD	22.50					
11-85	King J.D. Phillips, William Jo	King & Phillips Prop.	502	319	WD	—					
5-16-86	King & Phillips Properties	Nagel, Ron	537	152	WD	11.70					
12-10-86	Nagel, Ron	Nagel, Ron & Cynthia L.	587	439	WD	-0-					
3/91	RON & NAGEL, CYNTHIA L.	" " RAMPLEY, WAVERLY	982 982	4 1	W W	" 13.30					
1/14/94	Rampley, Waverly	Dvama Yastu hiko	1720	119	WD	89 ⁰⁰					
City		G.M.D.	L.D.	L.L.	Dimensions		Acreage		I		
			21	1189			Return	Deed	Plat	Comp.	Used
Subdivision							Block	Lot	Plat Bk.	Page	
Brief Legal Description											



FD-175A

Name On Return:				21-26		750	
Name On Deed:		Photo		Call No.		Map Block Parcel	
Property Address: SR. 92				Property Acquired From:			
Acquired By:	Deed Will	Approximate Date Acquired:	Recorded Yes No	D.B. Pg.	Size: (Dim. or Ac.)		
Bounded By:	N.	S.	E.	W.			

Date	Grantor (From)	Grantee (To)				D.B.	Pg.	Type	W.D. Cons.
7-2	GODDARD, LEMON	GOODNER, ROSELEE G.				135	189	W/D	-
4-8-3	GOODNER, ROSIE LEE G.	GODDARD, LEMON				382	339	PC	-0-
5-85	Goddard, Lemon	Phillips, William Jo				459	490	WD	see 21-26-75A
City		G.M.D.	L.D.	L.L.	Dimensions	Acreage			
			21	1189		Return	Deed	Plat	Comp. Used
									103
Subdivision					Block	Lot	Plat Book	Page	
Brief Legal Description:									



Property Acquired From:
Acct. NO.

Photo	Call No
-------	---------

15-6		79
Map	Block	Parcel

Date	Grantor (From)	Grantee (To)	D.B.	Pg.	Type	W.D.Cons
		SPENCE, ALLAN D.				
6/4/97	SPENCE BURTON GENERAL PARTNERSHIP	" " "	2803	112	W/D	-0-
2/11/99	Spence, Allan D.	Sheila Grissett Davis, Dennis F	3507	174	W/D	700. ⁰⁰
4/7/03	SHEILA GRISSETT; DAVIS, DENNIS	RHINO PROPERTIES, LLC	6024	342	QC	1. ⁰⁰

City	G.M.D.	L.D.	L.L.	Dimensions	Acreage <u>27</u>				
					Return	Deed	Plat	Comp.	Used
		21		1189' x .78 AC					
Subdivision					Block	Lot	Plat Bk.	Page	

Brief Legal Description: .092 AC ± USED FOR R/W PER 2003 DEED 6412-242 12/18/03
ALSO SEE 6835-287



Property
Acquired From:
Acct. No.

MAP BLOCK PAR SUB
OLD: 2126 .075 A
NEW: 1506 079

21-26		75A
Map	Block	Parcel

Date	Grantor (From)	Grantee (To)	D.B.	Pg.	Type	W.D.Cons
11-85	Goddard, Lemon	Phillips, William Jo King, JD	497	69	QC	—
11-85	Phillips, William Jo King, JD	Joint King & Phillips Prop.	476 497	258 71	WD	100.00
12-3-86	King & Phillips Prop.	Burton, James O. Spence, Allan D.	\$ 585	484	WD	188. ⁰⁰
6/90	BURTON, JAMES O. SPENCE, ALLAN D.	SPENCE BURTON GENERAL PARTNERSHIP	875	279	QC	50. ⁰⁰

5/11/95 BURTON, JAMES O. SPENCE, ALLAN D. 2211 236 QC 625.⁰⁰

City	G.M.D.	L.D.	L.L.	Dimensions	Acreage	Return	Deed	Plat	Comp.	Used	
		21	1189		.87						
Subdivision					Block	Lot	Plat Bk.	Page			

Brief Legal Description corrective DB 502/319



FD-1

Name On Return: *R-3 Acworth, GA*

2-44
Photo Call No.

21-26
Map Block Parcel
75A

Name On Deed: *GODDARD, LEMON ACWORTH GA R-3*

Property Address: *S/S ALABAMA ROAD*

Property Acquired From:

Acquired By: Deed Will Approximate Date Acquired: Recorded Yes No D.B. Pg. Size: (Dim. or Ac.)

Bounded By: N. S. E. W.

Date	Grantor (From)	Grantee (To)	D.B.	Pg.	Type	W.D.Cons.
12/3/65	GODDARD GRADY	GODDARD, LEMON	82	121	RECD	-
2/25/50	GODDARD, I.C.	" "	21	113	WD	-
5-85	Goddard, Lemon	Phillips, William Jo			WD	149.60

City	G.M.D.	L.D.	L.L.	Dimensions	* 3.47 AC Acreage 4.40				
		21	1189	1.52 AC ± 1.87 ±	Return	Deed	Plat	Comp.	Used
								6.6	6.6
Subdivision					Block	Lot	Plat Book	Page	
								3.6 AC	

Brief Legal Description: *6.6 AC ± L.L. 1189 L.D. 21*



Property Acquired From:	MAP BLOCK PAR SUB OLD: 2126	075	B	21-26		75B
Acct. No.	NEW: 1506	P: 086	Call No	Map	Block	Parcel

Date	Grantor (From)	Grantee (To)	D.B.	Pg.	Type	W.D.Cons
10/84	GOODARD, LEMON & JERRY ARELIN, JUDY GOODARD	McCLEAREN JAMES R.	426	12	W	60 ⁰⁰
2/20/98	McCLEAREN, JAMES R	DUNBARTON PROPERTIES, LLC	3004	162	W/D	200 ⁰⁰

City	G.M.D.	L.D.	L.L.	Dimensions	Acreage <u>50 AC ±</u>				
		21	1189	<u>1/4 AC ±</u>	Return	Deed	Plat	Comp.	Used
Subdivision					Block	Lot	Plat Bk.	Page	
Brief Legal Description <u>1/4 .048 AC ± USED FOR R/W PER 2004 DEED 7500-102.12/9/04</u>									



FD-Count 75A

Name On Return: ~~Winniford~~ *Winniford*

Photo Call No.

21-26 Map 75B Block Parcel

Name On Deed: ~~Winniford~~ *Winniford*

Property Address: S.R. 92 ~~Conceded same~~

Property Acquired From: ~~Winniford~~

Acquired By: Deed Will

Approximate Date Acquired: ~~1/1/50~~

Recorded Yes No

D.B. Pg. ~~135~~

Size: Dim. or Area ~~188 w/d~~

Bounded By:


N. S. E. W.

Date	Grantor (From)	Grantee (To)	D.B.	Pg.	Type	W.D. Cons.
72	GODDARD, LEWIS	FRFLIN, JUD GODDARD	135	188	w/d	—

City	S.M.D.	L.D.	L.I.	Dimensions	Acreage .5 ±				
		21	1189		Return	Deed	Plat	Comp.	Used
								LOT	

Subdivision	Block	Lot	Plat Book	Page

Brief Legal Description:




Property Acquired From: 75B	MAP OLD: 2126	BLOCK	PAR 075	SUB E	21-26		75E
Acct. No.	NEW: 1506		Photo 081	Call No	Map	Block	Parcel

Date	Grantor (From)	Grantee (To)	D.B.	Pg.	Type	W.D. Cons
5/83	WEHUNT, JUDY G. ARELIN	BOUNDS, L. B.	353	297	W	20 ⁰⁰
5/91	BOUNDS, L. B.	CHADWICK, LAMAR	992	329	W	120.00
7/11/95	CHADWICK, LAMAR	CHADWICK, Dimple J.	2178	229	QC	-0-

City	G.M.D.	L.D.	L.L.	Dimensions	Acreage				
		21	1189	*.45 AC	Return	Deed	Plat	Comp.	Used
						50			5

Subdivision	Block	Lot	Plat Bk.	Page

Brief Legal Description ***.047 AC ± USED FOR R/W PER 2004 DEED 7111-34. 8/10/04**



Property Acquired From:	MAP BLOCK PAR SUB OLD: 2126	075	C	21-26		75C
Acct. No.	NEW: 1506	P1082	Call No	Map	Block	Parcel

Date	Grantor (From)	Grantee (To)	D.B.	Pg.	Type	W.D.Cons
12/84	McCLEAREN, James R.	HOWREN, RONALD H.	431	201	GC	-0-
9/89	HOWREN, RONALD H.	McCLEAREN, James R.	420	559	W	20.60
2/20/98	McCLEAREN, James R.	DUNBARTON PROPERTIES, LLC	3004	1102	W/D	200.00

City	G.M.D.	L.D.	L.L.	Dimensions	Acreage			
					Return	Deed	Plat Comp.	Used
		21	1189					
Subdivision					Block	Lot	Plat Bk.	Page
Brief Legal Description								



FD-175A

Name-On Return:
 Name On Deed:

Photo Call No.

21-26 75C
 Map Block Parcel

Property Address: S.R. 92

Property Acquired From:

Acquired By: Deed Will — Approximate Date Acquired: Recorded Yes No — D.B. — Pg. — Size: (Dim. or Ac.)

Bounded By: N. S. E. W.

Date	Grantor (From)	Grantee (To)	D.B.	Pg.	Type	W.D.Cons.
72	GODDARD, LEMON	GODDARD, JERRY L.	135	187	N/D	—
6/7?	GODDARD, LEMON	GODDARD, JERRY L.	287	118		
10/84	GODDARD, LEMON, JERRY ARLIN, JUDY GODDARD	McCLEAREN, JAMES R.	426	12	W	60°

City	G.M.D.	L.D.	L.L.	Dimensions	Acreage				
		21	1189		Return	Deed	Plat	Comp.	Used
								0.8±	

Subdivision	Block	Lot	Plat Book	Page

Brief Legal Description:

recorded from 10/84



Recorded Jan. 16, 1980


Name On Return:	MAP: <u>21-26</u> BLOCK: <u>74</u> PAR: <u>C</u> SUB: <u>C</u>	<u>21-26</u>		<u>74C</u>
Name On Deed:	NEW: <u>15-06</u>	<u>083</u>	Call No.	Map Block Parcel

Property Address:	Property Acquired From:				
Acquired By:	Deed Will: <input type="checkbox"/> <input type="checkbox"/>	Approximate Date Acquired:	Recorded Yes <input type="checkbox"/> No <input type="checkbox"/>	D.B. Pg.	Size: (Dim or Ac.)
Bounded By:	N.	E.	W.		

Date	Grantor (From)	Grantee (To)	D.B.	Pg.	Type	W.D. Cons.
12/79	SOUTHERN BANK H. T. BAY	ADDARD MARGARET	279	494	W	10 ⁰⁰

City	G.M.D.	C.D.	P.L.L.	Dimensions	1.85±	Acreage 2 A. 2			
			1189	11/5/94	Return	Deed	Plat	Comp.	Used
					5				5 A.
Subdivision					Block	Lot	Plat Book	Page	
							16	110	

Brief Legal Description:




Property Acquired From:
Acct. No. 83

Photo	Call No
-------	---------

15-6		83A
Map	Block	Parcel

Date	Grantor (From)	Grantee (To)	D.B.	Pg.	Type	W.D. Cons
2/24/94	GOLDARD, LEMON	GOLDARD, MARGARET G. LEMON	1771	265	W/D	2 TRACTS -0-
<p><i>I DELETE & COMBINE WITH 15ND6B-39 PER OWNERS ASSESSORS REQUEST. 2/15/99</i></p>						

City	S.M.D.	L.D.	L.L.	Dimensions	Acreage				
		21	1189		Return	Deed	Plat	Comp.	Used
					.50	.50			.50
Subdivision				Block	Lot	Plat	Bk.	Page	
					TRACT II	46		133	
Brief Legal Description									



Name On Return:	MAP: _____ BLOCK: _____	PAR: _____ SUB: _____	21-26		74E
Name On Deed:	OLD: 21-26	74 E	Map	Block	Parcel
	NEW: 15-06	0840	Call No.		

Property Address:	Property Acquired From: 740
-------------------	-----------------------------

Acquired By:	Deed _____ Will _____	Approximate Date Acquired:	Recorded Yes _____ No _____	D.B. _____ Pg. _____	Size: (Dim. or Ac.)
--------------	-----------------------	----------------------------	-----------------------------	----------------------	---------------------

Bounded By:	N.	S.	E.	W.
-------------	----	----	----	----

COMBINE


Date	Grantor (From)	Grantee	D.B.	Pg.	Type	W.D.	Cons.
2/88	GODDARD, MARGARET	GODNER, ROSIE LEE	282	62	W	2	00
1/81	GODNER, ROSIE LEE	GODDARD, MARGARET	380	436	W	2	00

LEMON, J. P. PER GODNER, ROSIE LEE
10 1/2
1994
1111

City	G.M.D.	L.D.	P.L.L.	Dimensions	Acreage				
		21	1189		Return	Deed	Plat	Comp.	Used
								1.5	1.5±

Subdivision	Block	Lot	Plat Book	Page
			16	110

Brief Legal Description:



Property Acquired From:
Acct. No.

Photo	Call No
-------	---------

15-60		85
Map	Block	Parcel

Date	Grantor (From)	Grantee (To)	D.B.	Pg.	Type	W.D. Cons
2/24/94	LEMON GODDARD, MARGARET	VICKIE GODDARD, JERRY L.	1771	266	W/D	-0-
12/13/06	VICKIE W. GODDARD, JERRY L.	AARON PROPERTIES, LLC	9514	347	WD	351.00

City	G.M.D.	L.D.	L.L.	Dimensions	Acreage 4.5 AC				
		21	1189		Return	Deed	Plat	Comp.	Used

Subdivision	Block	Lot	Plat Bk.	Page
		TRACT I	46	133

Brief Legal Description



257

Name On Return:	MAP: _____ BLOCK: _____ PAR: _____ SUB: _____	OLD: 21-26	74	1D
Name On Deed:	NEW: 15-06	085	Call No.	
		21-26	Map	Block
				Parcel

Property Address: _____ Property Acquired From: 74C

Acquired By:	Deed _____ Will _____	Approximate Date Acquired:	Recorded Yes _____ No _____	D.B. _____ Pg. _____	Size: (Dim. or Ac.)
--------------	-----------------------	----------------------------	-----------------------------	----------------------	---------------------

Bounded By: N. _____ S. _____ E. _____ W. _____

Date	Grantor (From)	Grantee (To)	D.B.	Pg.	Type	W.D. Cons.
2/80	LEMON & GODDARD, MARGARET	JERRY & VICKIE GODDARD	282	61	W	2 ⁰⁰
6/80	GODDARD, VICKIE	GODDARD, JERRY	287	147	W	- 0 -
2/94	LEMON & GODDARD, MARGARET G.	" "	384	410	W	- 0 -

City	G.M.D.	L.D.	L.L.	Dimensions	Acreage 1.7 AC ±				
		21	1189		Return	Deed	Plat	Comp.	Used
								1.5 ±	1.5 ±

Subdivision	Block	Lot	Plat Book	Page
			16	10

Brief Legal Description: ~~PARCELS 74C & 74E COMBINED~~ PER 1994 DEED 1771-2166 & PER SURVEY DRAWING 11/15/94




Property	OLD: 2126	MAP	BLOCK	PAR	SUB.			
Acquired From:				074	A	2126		74A
Acct. No.	NEW: 1506			F086	Call No:	Map	Block	Parcel

SEE 4168 803 QC

Date	Grantor (From)	Grantee (To)	D.B.	Pg.	Type	W.D.Cons
2-27	GODDARD, MARY M. EARLY H. E.	PREFERRED PROP. INTEREST	660	532	W	175.00
3/89	PREFERRED PROPERTIES, INC. GODDARD, MARY M. EARLY H. E.	GODDARD, MARY M. EARLY H. E.	777	402	W	-0-
3/5/95	GODDARD, MARY M. EARLY H. E.	GODDARD, MARY M. EARLY H. E.	2047	250	QC	-0-
6/4/02	GODDARD, CONNIE J. EARLY	GODDARD, MARY M.	5343	482	QC	-0-
6/2/02	GODDARD, MARY M.	AARON PROPERTIES, LLC	5343	484	W/D	293.70

DELETE WITH 2158 2189 2-916 AC

City	G.M.D.	L.D.	W.L.	Dimensions	Acreage				
					Return	Deed	Plat	Comp.	Used
								218	218
Subdivision					Block	Lot	Plat Bk.	Page	
							16	87	
Brief Legal Description									
*ADJUSTED ACREAGE PER PLAT 110-87, 10/24/02									



Name On Return:

Photo Call No.

21-26 74A
Map Block Parcel

Name On Deed:

Property Address:

Property Acquired From:

Acquired By: Deed Will Approximate Date Acquired: Recorded Yes No D.B. Pg. Size: (Dim. or Ac.)


Bounded By: N. S. E. W.

Date	Grantor (From)	Grantee (To)	D.B.	Pg.	Type	W.D.Cons.
12/79	SOUTHERN, BETTIE Jo H. T. &	CHESTER, ELAINE	278	424	W	9 ⁶⁰
3/81	CHESTER, ELAINE	GODDARD, EARLY H.	300	398	W	18 ⁵⁰
9/81	GODDARD, EARLY H.	GODDARD, MARY M. EARLY H. &	310	208	W	-0-

City	G.M.D.	L.D.	L.L.	Dimensions	Acreage				
		21	1189		Return	Deed	Plat	Comp.	Used
								2.18	2.18 [±]

Subdivision	Block	Lot	Plat Book	Page
			16	87

Brief Legal Description:



Property Acquired From:
Acct. No.

Photo	Call No
-------	---------

15N06		87
Map	Block	Parcel

Date	Grantor (From)	Grantee (To)	D.B.	Pg.	Type	W.D.Cons
6/12/02	DLI II, LLC	AARON PROPERTIES, LLC	5343	487	W/D	320. ⁰⁰
City	G.M.D.	L.D.	L.L.	Dimensions	Acreage	4 ACT
					Return	Deed
					Plat	Comp.
					Used	
	Subdivision	Block	Lot	Plat	Bk.	Page
	Brief Legal Description					

DELETE w/ COMBINE
 WITH B7C PER TAX REQUEST
 OWNER ADVISES 2/03




Property Acquired From:
Acct. No.

Photo	Call No
-------	---------

15ND6		87
Map	Block	Parcel

Date	Grantor (From)	Grantee (To)	D.B.	Pg.	Type	W.D. Cons					
		THE TRUST OF GWYNNE TAYLOR BLUNT JR. M.D.									
		FLINT, L. AUSTIN									
		GLOBAL INVESTMENT PARTNERS, INC.									
9/8/00	GLOBAL INVESTMENT PARTNERS LLC.	REAL PROPERTY INVESTMENTS, LLC.	4310	22	Q/C	-0-					
9/8/00	FLINT, L. AUSTIN	" " "	4310	24	Q/C	-0-					
9/8/00	THE TRUST OF GWYNNE TAYLOR BLUNT JR.	" " "	4310	26	Q/C	-0-					
3/2/01	REAL PROPERTY INVESTMENTS LLC.	DLI II, LLC.	4484	379	UND	300 ⁰⁰					
	City	G.M.D.	L.D.	L.L.	Dimensions	Acreage	Return	Deed	Plat	Comp.	Used
			21	1187	13.84 AC ±	13.22 AC ±					
				1188	14.34 AC ±						
				1189	12.84 AC ±						
				1190	9.77 AC ±						
					6.77 AC ±						
					** 4 AC ±						
Brief Legal Description: PARCELS 17, 18, 19, 20 & 89 COMBINED SINCE ALL ARE IN SAME											
NAME: 5/23/00											
** ACRES ADJUSTED PER 2001 DEED 4484/379 - 5/21/01											



Property Acquired From: **OLD: 2126**
 Acct. No. **NEW: 1506**


MAP BLOCK PAR SUB
074 B
 Call No **087**

21-26 **74B**
 Map Block Parcel

Date	Grantor (From)	Grantee (To)	D.B.	Pg.	Type	W.D. Cons
10-27	WOODSTOCK VENTURES LTD	LOWE'S INVESTMENT CORP.	666 666	242 239	QC W	3 TR'S 566.00
1/28/99	LOWE'S HOME CENTERS, INC	THE TRUST OF GWYNNE TAYLOR BRUNT JR	3487	123	W/D	2 PARCELS 632.00
		FLINT, L. AUSTIN GLOBAL INVESTMENT PARTNERS, INC				
1/28/99	LOWE'S HOME CENTERS, INC	THE TRUST OF GWYNNE TAYLOR BRUNT OR.M.D	3940	23	CORP W/D	REREC
		FLINT, L. AUSTIN GLOBAL INVESTMENT PARTNERS, INC.				

City	G.M.D.	L.D.	L.L.	Dimensions	Acreage	Return	Deed	Plat	Comp.	Used
		21	1189	11.32 AC * 12.36 AC	17.42 AC					F F
Subdivision				1188	Block	Lot	Plat	Bk.	Page	

Brief Legal Description **FOR 24 YEAR PARCELS 74E & 74F COMBINED WITH THIS PARCEL & PARCEL 88 COMBINED PER 1999 DEED**
3487-123 DESCRIPTION COVERS BOTH OF THESE PARCELS AS ONE TRACT. 8/11/99



Name On Return:

Photo	Call No.

21-26		74B
Map	Block	Parcel

Name On Deed:

Property Address:

Property Acquired From:

Acquired By:	Deed <input type="checkbox"/> Will <input type="checkbox"/>	Approximate Date Acquired:	Recorded Yes <input type="checkbox"/> No <input type="checkbox"/>	D.B. <input type="checkbox"/> Pg. <input type="checkbox"/>	Size: (Dim. or Ac.)
--------------	---	----------------------------	---	--	---------------------

Bounded By:	N.	S.	E.	W.
-------------	----	----	----	----


Date	Grantor (From)	Grantee (To)	D.B.	Pg.	Type	W.D. Cons.
9/79	H.T. & SOUTHERN, BETTIE JO	TERRY T. & SOUTHERN, DEBBIE W.	274	6	W	- 0 -

12/81	SOUTHERN, DEBBIE W.					
11/84	TERRY T. & SOUTHERN, DEBBIE W.	WOODSTOCK VENTURES LTD	730	142	collective GC ?	- 2 to 2

City	G.M.D.	L.D.	L.L.	Dimensions	Acreage ?				
		21	1189	208.71 x 208.71	Return	Deed	Plat	Comp.	Used
								1	1

Subdivision	Block	Lot	Plat Book	Page

Brief Legal Description:




Property Acquired From: 87
Acct. No.

Photo	Call No
-------	---------

15N06		87A
Map	Block	Parcel

Date	Grantor (From)	Grantee (To)	D.B.	Pg.	Type	W.D. Cons					
7/6/99	TRUST OF GWYNNE T. BRUNT JR ELINT, L.P. AUSTIN GLOBAL PARTNERS, INC.	BLUE RIDGE FARM PROPERTIES, LLC.	3851 3716	216 212	CORRECTIVE W/D	220.00					
10/4/99	BLUE RIDGE FARM PROPERTIES, LLC	DUNBARTON PROPERTIES, LLC.	3865	158	LTD W/D	-0-					
City		G.M.D.	L.D.	L.L.	Dimensions		Acreage				
			21	1188 1189	* .98 AC		Return	Deed	Plat	Comp.	Used
Subdivision							Block	Lot	Plat Bk	Page	
Brief Legal Description							* .06 AC ± USED FOR R/W PER 2004 DEED 7500-110. 12/9/04				



Property Acquired From: **87**
 Acct. No.

Photo Call No

15N06 Block **87B** Parcel

Date	Grantor (From)	Grantee (To)	D.B.	Pg.	Type	W.D. Cons
1/14/00	GLOBAL INVESTMENT PARTNERS FRUIT, L. AUSTIN FRUIT, GUYANNE TAYLOR JR.	QUICKTRIP CORPORATION	3981	232	LTP 16/D	525. ⁰⁰
9/24/01	QUICKTRIP CORPORATION	WESLEY PROPERTIES, INC.	4806	346	LTD W/D	1,734. ⁵⁸

City	G.M.D.	L.D.	L.L.	Dimensions	Acreage				
					Return	Deed	Plat	Comp.	Used
		21	1187	* 1.64 AC					
			1188			1.8796			1.88
			1189						
			1190						

Brief Legal Description * 2.38 AC ± USED FOR R/W PER 2005 DEED 7885-387. 6/21/05



Property Acquired From: 87
Acct. No.


Photo	Call No
-------	---------

15ND6		87C
Map	Block	Parcel

Date	Grantor (From)	Grantee (To)	D.B.	Pg.	Type	W.D. Cons
4/3/00	GLOBAL INVESTMENT PARTNERS, FLINT, L. AUSTIN GWYNNE TAYLOR BREWSTER TRUST.	AARON PROPERTIES, L.L.C.	4088	336	W/D	360. ⁰⁰
		" " "				
10/31/07	BYERS, ELSIE MAE	" " "	9926	443	W/D	For .02 AC 15. ⁰⁰

City	G.M.D.	L.D.	L.L.	Dimensions	Acreage				
		21	1189	17.25 AC	Return	Deed	Plat	Comp.	Used
			1190	17.64 AC		2.50 [±]			2.5 [±]
Subdivision				17.27 AC	Block	Lot	Plat	Bk.	Page

Brief Legal Description ~~X~~ PARCELS B7E, B7E, B7, B6, B7G COMBINED PER OWNER &
 TAX ASSESSORS REQUEST. 4/2/03 ~~X~~ 39 AC[±] USED FOR R/W PER 2005 DEED
 7940-192. 7/5/05



Property Acquired From: 87
Acct. No.

Photo	Call No
-------	---------

15N06		87D
Map	Block	Parcel

Date	Grantor (From)	Grantee (To)	D.B.	Pg.	Type	W.D. Cons
7/10/00	THE TRUST FOR GWYNNE TAYLOR BRUNT, JR., & AUSTIN FRANT & GLOBAL INVESTMENT PARTNERS, INC	REAL PROPERTY INVESTMENTS, LLC	4224	173	W/D	-0-
7/10/00	REAL PROPERTY INVESTMENTS, LLC	NOBLE REALTY, INC	4224	175	W/D	220. ⁰⁰

City	G.M.D.	L.D.	L.L.	Dimensions	Acreage				
		21	1188		Return	Deed	Plat	Comp.	Used
		1189		*.89 AC		1.00			+
Subdivision					Block	Lot	Plat	BK.	Page
Brief Legal Description * .108 AC ± Used For R/W PER 2003 DEED 5984-137. 9/4/03									



Property Acquired From: 87
Acct. No.

Photo	Call No
-------	---------

15ND6		87E
Map	Block	Parcel

REC
8/1/08

Date	Grantor (From)	Grantee (To)	D.B.	Pg.	Type	W.D. Cons
12/10/99	FLINT, L. AUSTIN	REAL PROPERTY INVESTMENTS, LLC	4268	283	QC	-0-
12/10/99	GLOBAL INVESTMENT PARTNERS, INC	" "	4268	285	QC	-0-
12/10/99	THE TRUST OF GWYNNE TAYLOR BRUNT, JR	" "	4268	287	QC	-0-
8/11/00	REAL PROPERTY INVESTMENTS, LLC	HARDY PROPERTIES, LLC	4268	289	QC	1670.00

Handwritten notes:
 DELETE
 WITH OWNERS
 OWNERS
 11/2/0

City	G.M.D.	L.D.	L.L.	Dimensions	Acreage				
			1187		Return	Deed	Plat	Comp.	Used
			1190			3.07			3.07
Subdivision					Block	Lot	Plat Bk.	Page	
Brief Legal Description									

Property Acquired From: 87
Acct. No.


Photo	Call No
-------	---------

15N06		87F
Map	Block	Parcel

Date	Grantor (From)	Grantee (To)	D.B.	Pg.	Type	W.D. Cons
2/5/01	REAL PROPERTY INVESTMENTS	MARION PROPERTIES L.C.	4449	102	WD	240 ⁰⁰

DELETE w/ COMPANY
 WITH FILE w/ A
 OWNERS ASSEMBLY REQUEST
 2/03

City	G.M.D.	L.D.	P.O.	Dimensions	Acreage				
					Return	Deed	Plat	Comp.	Used
		21	189			3.00 [±]			3.00 [±]
Subdivision					Block	Lot	Plat Bk.	Page	
Brief Legal Description									



Property Acquired From: 87
 Acct. No.

Photo Call No

15N06 87G
 Map Block Parcel

Date	Grantor (From)	Grantee (To)	D.B.	Pg.	Type	W.D. Cons
3/8/01	REAL PROPERTY INVESTMENTS	CRONIC, WILLIAM TODD	4482	214	WD	168 ⁰⁰
10/21/02	CRONIC, WILLIAM TODD	AARON PROPERTIES, LLC	51633	483	W/D	180 ⁰⁰
<p><i>DATE W/ COMB W/ CRONIC PER REE 4/2/03</i></p>						

City	G.W.D.	L.D.	L.L.	Dimensions	Acreage				
					Return	Deed	Plat	Comp.	Used
		21	1/89			2.11			2.11
Subdivision					Block	Lot	Plat Bk.	Page	
							72	9	
Brief Legal Description									

DATE WITH ASSESSORS W/ AT




MAP BLOCK PAR SUB
 Property Acquired From: 212 OLD: 2126 073
 Acct. No. NEW: 1506 088 Call #

2126
 73
 Map Block Parcel

Date	Grantor (From)	Grantee (To)	D.B.	Pg.	Type	W.D. Cons	
10-87	WOODSTOCK INVESTORS	LOWE'S INVESTMENT CORP	666	242	QC	-0-	
10-87	PREFERRED PROPA INC	"	666	251	QC	-0-	
1/28/99	HOME CENTERS, INC.	THE TRUST OF SYNNIE TAYLOR BRUNT SR.	3487	123	W/D	2 PARCELS 1032	
		FLORIAN L. AUSTIN					
		GLOBAL INVESTMENT PARTNERS, INC.					
City		V.G.M.D.	LADY	LrL	Dimensions	Acreage	5.4 AC ±
						Return	Deed
						Plat	Comp.
							Used
							6 ±
Subdivision			Block	Lot	Plat Bk.	Page	
Brief Legal Description							

COMBINE WITH 3487
 1999 DEED PARCELS TRACT.
 10/19/99



Name On Return: *HUEY, Paul W.*
 Return: *RT 3 ACKWORTH, GA.*

2-44 *81*
 Photo Call No.

FD-1
21-26 *73*
 Map Block Parcel

Name On Deed:

Property Address: *5/8 ALABAMA RD*

Property Acquired From:


Acquired By: Deed Will Approximate Date Acquired: Recorded Yes No D.B. Pg. Size: (Dim. or Ac.)

Bounded By: N. S. E. W.

Date	Grantor (From)	Grantee (To)	D.B.	Pg.	Type	W.D.Cons.
<i>7/13/63</i>	<i>GODDARD, LEMON</i>		<i>70</i>	<i>89</i>	<i>WD</i>	
<i>7/84</i>	<i>HUEY, PAUL W. & JEAN C.</i>	<i>WOODSTOCK INVESTORS, LTD</i>	<i>411</i>	<i>400</i>	<i>W</i>	<i>250⁰⁰</i>
<i>10-87</i>	<i>WOODSTOCK INVESTORS, LTD.</i>	<i>PREFERRED PROP. INVEST. CORP.</i>	<i>666</i>	<i>246</i>	<i>W</i>	<i>10.00</i>

City	G.M.D.	L.D.	L.L.	Dimensions	Acreage <i>7 AC.</i>				
Subdivision					Block	Lot	Plat Book	Page	
		<i>21</i>	<i>1189</i>		<i>6</i>	<i>1</i>	<i>---</i>	<i>6</i>	<i>76</i>
					<i>SEE --></i>		<i>3</i>	<i>205</i>	

Brief Legal Description: *6 AC LL 1189 LD 21*




Property Acquired From: <u>212</u>	MAP BLOCK PAR SUB	OLD: 2126	073	B	2126	Block	73B
Acct. No. <u>NEW: 1506</u>	089						

Date	Grantor (From)	Grantee (To)	D.B.	Pg.	Type	W.D. Cons
1/88	^{INVESTMENT} PREFERRED PROPERTIES CORP.	MYERS EULALIA	692	264	W	-0-
2/88	MYERS EULALIA	NOWLIN REALTY TRUST, INC.	746	237	W	-
7/90	NOWLIN REALTY TRUST, INC.	CUSTOM PROPERTIES, INC.	885	280	W	40.00
3/2/99	CUSTOM PROPERTIES, INC.	TRUST OF GWYNNE TAYLOR BRUNT JR. AUSTIN FLINT & GLOBAL INVESTMENT	3716	204	W/D	72.00
3/2/99	CUSTOM PROPERTIES, INC.	TRUST OF GWYNNE TAYLOR BRUNT JR. FLINT, L. AUSTIN	3940	21	W/D	REREC
		GLOBAL INVESTMENT PARTNERS, INC.				

City	G.M.D.	L.D.	L.L.	Dimensions	Acreage				
					Return	Deed	Plat	Comp.	Used
				1188 1189 50 X 600				.16 [±]	.16
Subdivision					Block	Lot	Plat Bk.	Page	
							34	53	
Brief Legal Description									

WITH
 NAME



Property Acquired From: **21-2**
 Acct. No.

MAP BLOCK PAR SUB
 OLD: 2126 027 1 H
 NEW: 1506 090

21-26		27H
Map	Block	Parcel

Date	Grantor (From)	Grantee (To)	D.B.	Pg.	Type	W.D. Cons
9-12-86	Murdock, Charles D. JR	First Citizens Bancorp ^{Inc.}	563	468	W	300 ⁰⁰⁰
7-87	MURDOCK CHARLES D. JR.	" " "	645	242	W	-0-
3-87	FIRST CITIZENS BANCORP OF CHEROKEE CO.	CITIZENS BANK	653	304	W	300 ⁰⁰⁰

City	G.M.D.	L.D.	L.L.	Dimensions	Acreage 1.04 AC			
		21	1188	*.90 ACT	Return	Deed	Plat Comp.	Used
					90			

Subdivision	Block	Lot	Plat Bk.	Page

Brief Legal Description **14 AC ADDED TO THIS PARCEL FROM 27C PER DEED 645-242**
***.145 ACT USED FOR R/W PER 2005 DEED 7803-134 5/2/05**

14 AC



Property Acquired From:
Acct. No.

Photo	Call No
-------	---------

15-6		91
Map	Block	Parcel

Date	Grantor (From)	Grantee (To)	D.B.	Pg.	Type	W.D.Cons
12/2/94	TRUST FUNDS KAREN F. MURDOCK, CHARLES DON.	BERT ASSOCIATES	1979	5	W/P	225. ⁰⁰
6/14/96	BERT ASSOCIATES	PRIMAX PROPERTIES, LLC	2415	180	W/P	-0-
6/14/96	PRIMAX PROPERTIES, LLC	BYRUM, JOSEPH, STEPHEN (TRUSTEE) OF THE WILL OF JOSEPH E. BYRUM E/O NANCY B. BYRUM	2415	185	W/P	762. ⁵⁰

City	G.M.D.	L.D.	L.L.	Dimensions	Acreage	Return	Deed	Plat	Comp.	Used
		21	1188	** .82 AC * .93 AC	7.1 AC					
Subdivision	Block	Lot	Plat	Bk.	Page					

Brief Legal Description * ADJUSTED ACREAGE PER 1994 DEED 1979-5 1/24/95
 ** .11 AC USED FOR R/W PER COURT ORDER DEED 8074-91. 8/8/05



Handed Corrected May 03

MAP	BLOCK	PAR	SUB
OLD: 2126		027	B
NEW: 1506		091	

21-26		27B
Map	Block	Parcel

Name On Return: _____
 Name On Deed: _____

Property Address: _____
 Property Acquired From: _____

Acquired By: Deed Will Approximate Date Acquired: _____
 Recorded Yes No D.B. _____ Pg. _____ Size: (Dim. or Ac.) _____


Bounded By: N. _____ S. _____ E. _____ W. _____

Date	Grantor (From)	Grantee (To)	D.B.	Pg.	Type	W.D. Cons.
11/80	GODDARD, EARLY H.	MURDOCK, CHAS. D.	314	771	W	-
3/13/92	50-3637-101 ESTATE MURDOCK, CHARLES D. JR.	426-876-10 CHARLES DON A. (MARITAL TRUST) MURDOCK, KAREN F. TRUSTEE	1149	256	ASSENT OF EX'S	- 0 -
3/13/92	ESTATE MURDOCK, CHARLES D. JR.	(AS TRUSTEES OF RESIDUARY TRUST) CHARLES DON, FURS MURDOCK, KAREN F.	1149	260	ASSENT OF EX'S	- 0 -

City	G.M.D.	L.D.	L.L.	Dimensions	Acreage/10 AC.				
		21	1188		Return	Deed	Plat	Comp.	Used
									27

Subdivision	Block	Lot	Plat Book	Page

Brief Legal Description:



Name On Return:
Name On Deed:

2-44
Photo Call No.

21-26 27B
Map Block Parcel

Property Address: Property Acquired From:

Acquired By: Deed Will _____ Approximate Date Acquired: Recorded Yes _____ No _____ D.B. _____ Pg. _____ Size: (Dim. or Ac.)


Bounded By: N. S. E. W.

Date	Grantor (From)	Grantee (To)	D.B.	Pg.	Type	W.D. Cons.
11/29/74	GODDARD, EARLEY H.	GODDARD, JAMES E.	173	144	W	—
6/80	GODDARD, JAMES EARLEY	GODDARD, EARLEY H.	296	78	9/c	-
11/80	GODDARD, REBECCA D.	" " "	296	76	9/c	-

City	G.M.D.	L.D.	L.L.	Dimensions	Acreage				
					Return	Deed	Plat	Comp.	Used
	817	21	1188			1	1		1

Subdivision	Block	Lot	Plat Book	Page

Brief Legal Description:



Name On Return:	MAP --- BLOCK --- PAR --- SUB --- OLD: 2126	027	E	21-26		27E
Name On Deed:	NEW: 1506	092		Map	Block	Parcel
Property Address:	Property Acquired From:					
Acquired By:	Deed ___ Will ___	Approximate Date Acquired:	Recorded Yes ___ No ___	D.B. ___ Pg. ___	Size: (Dim. or Ac.)	
Bounded By:	N.	S.	E.	W.		

Date	Grantor (From)	Grantee (To)	D.B.	Pg.	Type	W.D. Cons.
2/81	GODDARD, EARLY H.	E & W ENTERPRISES, INC.	360	696	W	60 ⁰⁰
2/7/08	E & W ENTERPRISES, INC.	M & W INVESTMENTS	10085	469	WD	97.5 ⁰⁰

City	G.M.D.	L.D.	L.L.	Dimensions	Acreage				
					Return	Deed	Plat	Comp.	Used
		21	1188	*1.28 AC		8.57		2.57	2.57
Subdivision					Block	Lot	Plat Book	Page	


Brief Legal Description: *1.48 AC ± USED FOR R/W PER 2005 DEED 7706-309, 5/2/05



		MAP	BLOCK	PAR	SUB				
Property Acquired From:	2 E	OLD: 2126		027	G	21-26			27G
Acct. No.		NEW: 1506		P093	Call No	Map	Block		Parcel

Date	Grantor (From)	Grantee (To)	D.B.	Pg.	Type	W.D.Cons
5/84	E & W ENTERPRISES, INC.	EVANS, JOHN W. WILLIS, MILES S.	400	490	W	22 ⁰⁰
11/90	WILLIS, MILES S. & EVANS, JOHN W.	M & W INVESTMENTS	930	210	W	-0-

City	G.M.D.	L.D.	L.L.	Dimensions	Acreage				
		21	1188	*1.08 AC	Return	Deed	Plat	Comp.	Used
						114			114
Subdivision					Block	Lot	Plat Bk.	Page	
Brief Legal Description * .059 AC ± USED FOR R/W PER 2005 DEED 7706-314. 5/2/05									



Name On	GODDARD	MAP	BLOCK	PAR	SUB
Return:	RT 3	OLD: 2126		027	
Name On Deed:		NEW: 1506		094	

21-26		27
Map	Block	Parcel

Property Address:	N/S ALABAMA RD.			Property Acquired From:	
Acquired By:	Deed <input type="checkbox"/> Will <input type="checkbox"/>	Approximate Date Acquired:	Recorded Yes <input type="checkbox"/> No <input type="checkbox"/>	D.B. <input type="checkbox"/> Pg. <input type="checkbox"/>	Size: (Dim. or Ac.)
Bounded By:	N.	S.	E.	W.	

Date	Grantor (From)	Grantee (To)	D.B.	Pg.	Type	W.D. Cons.
6/15/63	GODDARD, GRADY et al		69	689	WD	
3/82	GODDARD, EARLY H.	BILLY JOE BROOKS, LYNDA GALE	319	63	AC	
4-85	BROOKS, B.J. & L.G.	M. & W. Investments	319	65	W	140 ⁰⁰
			455	516	WD	215.00

City	G.M.D.	L.D.	LL.	Dimensions	2.78 AC ± Acreage SAC				
		21	1188 1189	*1.4 AC ±	Return	Deed	Plat	Comp.	Used
					13	20	20717	162	16
Subdivision				Block	Lot	Plat Book	Page		
				6 AC	2.82 AC	PART	3	22B	

Brief Legal Description: AC 66 1188, 1189 LD 21
 *K.062 AC ± USED FOR R/W PER 2005 DEED 7706-319. 5/2/05

Earl G. S. G. G.




Property Acquired From:	MAP BLOCK PAR SUB OLD: 2126	027	F	21-26		27F
Acct. No.	NEW: 1506	095	Call No	Map	Block	Parcel

Date	Grantor (From)	Grantee (To)	D.B.	Pg.	Type	W.D. Cons
11/84	BROOKS, BILLY JOE LUNDA GALE	DOWNNEY J. R.	436	115	LD	95 ²⁰
12/90	ESTATE DOWNNEY, SAMUEL RICHARD	BARBARA S. DOWNNEY MARITAL TRUST	902	98	EX DC	-0-
2/19/07	THE BARBARA DOWNNEY PYLES MARITAL TRUST	SUPERMERCADO LA, PIEDRA INC	9423	152 147	OC LTP	1,050. ⁰⁰

City	G.M.D.	L.D.	L.L.	Dimensions	Acreage			
					Return	Deed	Plat Comp.	Used
		21	1188	X.93 AC		97		97
Subdivision					Block	Lot	Plat Bk.	Page
Brief Legal Description					X.044 AC I USED FOR R/W PER 2003 DEED 6626-196			3/17/04

REC
3-516



Property Acquired From: 26A	MAP OLD: 2126	BLOCK	PAR 026	SUB C	21-26		26c
Acct. No.	NEW: 1506		Photo 096	Call No	Map	Block	Parcel

Date	Grantor (From)	Grantee (To)	D.B.	Pg.	Type	W.D. Cons
2/83	GODDARD, LEMMON	ELLIOTT, COKE	341	27	W	100 ⁰⁰
9/84	ELLIOTT, COKE	PEVERLEY, ENA DENY 5	419	85	W	105 ⁰⁰

City	G.M.D.	L.D.	L.L.	Dimensions	Acreage				
		21	1188	*1.12 AC	Return	Deed	Plat	Comp.	Used
						116			116

Subdivision	Block	Lot	Plat Bk.	Page
			21	115

Brief Legal Description * .039 AC ± USED FOR R/W PER 2005 DEED 7746-5. 5/2/05




Name On Return:	MAR. BLOCK .PAR. SUB OLD: 2126	026	A	21-26		26A
Name On Deed:	NEW: 1506	0970	Call No.	Map	Block	Parcel
Property Address:	Property Acquired From:					
Acquired By:	Deed Will	Approximate Date Acquired:	Recorded Yes No	D.B. Pg.	Size: (Dim. or Ac.)	
Bounded By:	N.	S.	E.	W.		

Date	Grantor (From)	Grantee (To)	D.B.	Pg.	Type	W.D. Cons.
1/17/08	THE MARGARET G. GODDARD TRUST	Goddard, Lemon LORRAINE HOLDINGS, LLC	10038	444	LTD W/D	548.00

City	G.M.D.	L.D.	L.L.	Dimensions	Acreage								
Subdivision					Block	Lot	Plat Book	Page	Return	Deed	Plat	Comp.	Used
		21	1188	*1.29 AC±			21	115			5.1		51

Brief Legal Description: *plat*
 * BLDG. & LAND COMBINED PER OWNER'S REQUEST - 5/6/92 * .031 AC±
 Used For R/W PER 2003 DEED 5967-90. 9/4/03



Name On Return:

Photo	Call No.

21-26		26A 7/8
Map	Block	Parcel

Name On Deed:

Property Address:

Property Acquired From:

Acquired By:	Deed ___ Will ___	Approximate Date Acquired:	Recorded Yes ___ No ___	D.B. ___ Pg. ___	Size: (Dim. or Ac.)
--------------	-------------------	----------------------------	-------------------------	------------------	---------------------


Bounded By:	N.	S.	E.	W.
-------------	----	----	----	----

Date	Grantor (From)	Grantee (To)	D.B.	Pg.	Type	W.D. Cons.
		Dobbins, E.L.				

City	G.M.D.	L.D.	L.L.	Dimensions	Acreage				
					Return	Deed	Plat	Comp.	Used

Subdivision	Block	Lot	Plat Book	Page

Brief Legal Description:



Property Acquired From:
Acct. No.

Photo	Call No
-------	---------

15-06		98
Map	Block	Parcel

Date	Grantor (From)	Grantee (To)	D.B.	Pg.	Type	W.D. Cons
12/9/98	Turner Oil Company, LLC	USR P(Sandra), LLC.	3439	128	LMT. W/O	1,000.00
7/18/00	USR P(SANDRA), LLC.	PETROLEUM HEALTH II, LLC.	4245	327	LTD. WD	800.00

City	G.M.D.	L.D.	L.L.	Dimensions	Acreage				
		21	1188		Return	Deed	Plat	Comp.	Used

Subdivision	Block	Lot	Plat Bk.	Page

Brief Legal Description



Name On Return:	MAP: OLD: 2126	BLOCK: 026	PAR: 026	SUB: I	21-26		26 I
Name On Deed:	NEW: 1506		098	No	Map	Block	Parcel

Property Address:	Property Acquired From: 21-26-26A
-------------------	-----------------------------------


Acquired By:	Deed Will	Approximate Date Acquired:	Recorded Yes No	D.B. Pg.	Size: (Dim. or Ac.)
--------------	-----------	----------------------------	-----------------	----------	---------------------

Bounded By:	N.	S.	E.	W.
-------------	----	----	----	----

Date	Grantor (From)	Grantee (To)	D.B.	Pg.	Type	W.D.Cons.
9-85	Goddard, Lemon J	Venturi, Celestino	481	157	WD	180.00
11-5-86	Venturi, Celestino	Kayo Oil Company	577	636	WD	305.00
12/7/98	Kayo Oil Company	Turner Oil Company, L.L.C.	3439	125	W/D	400.00

City	G.M.D.	L.D.	L.L.	Dimensions	Acreage 64±				
		21	1188		Return	Deed	Plat	Comp.	Used
Subdivision					Block	Lot	Plat Book	Page	

Brief Legal Description:



FD-1

Name On Return:	MAP - BLOCK - PAR - SUB. OLD: 2126 026		
Name On Deed: PHILLIPS, THOMAS MEEK, JR.	NEW: 1506	099	

21-26		26
Map	Block	Parcel

Property Address: **W/S SR 92** Property Acquired From:

Acquired By:	Deed <input type="checkbox"/> Will <input type="checkbox"/>	Approximate Date Acquired:	Recorded Yes <input type="checkbox"/> No <input type="checkbox"/>	D.B. Pg.	Size (Dim. or Ac.)
Bounded By:	N.	S.	E.	W.	

Date	Grantor (From)	Grantee (To)	D.B.	Pg.	Type	W.D. Cons.
11/6/69	TILLMAN, NOWLIN JR.	PHILLIPS, THOMAS M.	103	610	WD	25.00 25. RTT
12/1/69	PHILLIPS, THOMAS M.	MEEK, JACK C. ^{1/2 INT}	104	209	WD	—
5/84	MEEK, JACK C.	PHILLIPS, THOMAS M.	399	89	W	25.00

City	G.M.D.	L.D.	L.L.	Dimensions	92 AC ± Acreage 4.8 ±				
		21	1188 1189	X.88 AC ±	Return	Deed	Plat	Comp.	Used
					-	3	-	5	4.8

Subdivision	Block	Lot	Plat Book	Page

Brief Legal Description: **X.041 AC ± USED FOR R/W PER 2004 DEED 7385-474. 11/19/04**

Field Info



MAP BLOCK PAR SUB

OLD: 2126

026 E

Property
Acquired From:

Acct. No.

NEW: 1506

100

21-26		26E
Map	Block	Parcel

Date	Grantor (From)	Grantee (To)	D.B.	Pg.	Type	W.D.Cons
4/84	PHILLIPS, THOMAS H. MCKEY, JACK C.	GARNER FOOD SYSTEMS INC.	394	612	W	190 ⁰⁰
8/84	GARNER FOOD SYSTEMS	INSURED INCOME PROPERTIES, 1983,	414	186	W	708 ⁰⁰
9/13/03	GE CAPITAL FRANCHISE FINANCE CORPORATION	3747 INVESTMENT COMPANY, LLC	10546	322	LTD WD	550. ⁰⁰

City	G.M.D.	L.D.	L.L.	Dimensions	Acreage \times .85 AC			
		21	1188	\times .849 AC IRR.	Return	Deed	Plat Comp.	Used
						.960		.96
Subdivision					Block	Lot	Plat Bk.	Page

Brief Legal Description \times SEE 1993 TEMP CONST. ESTMT DEED 1602/316. NO CHANGES MADE. \times .11 AC. \pm USED FOR R/W PER 1993 DEED 1602/320. \times .00 AC \pm USED FOR R/W PER 2003 DEED 6204-149



Name On Return: Verner, James L.
 Return: 519 Vanor

MAP BLOCK PAR SUB
 OLD: 2126 016
 NEW: 1506 101 No. 1 No.

FD-1
 21-26 16
 Map Block Parcel 34

Name On Deed: AAA INVESTMENT

Property Address: 1/5 ALABAMA RD.

Property Acquired From:

Acquired Deed By: Will Approximate Date Acquired: _____ Recorded Yes No D.B. Pg. Size: (Dim. or Ac.) _____

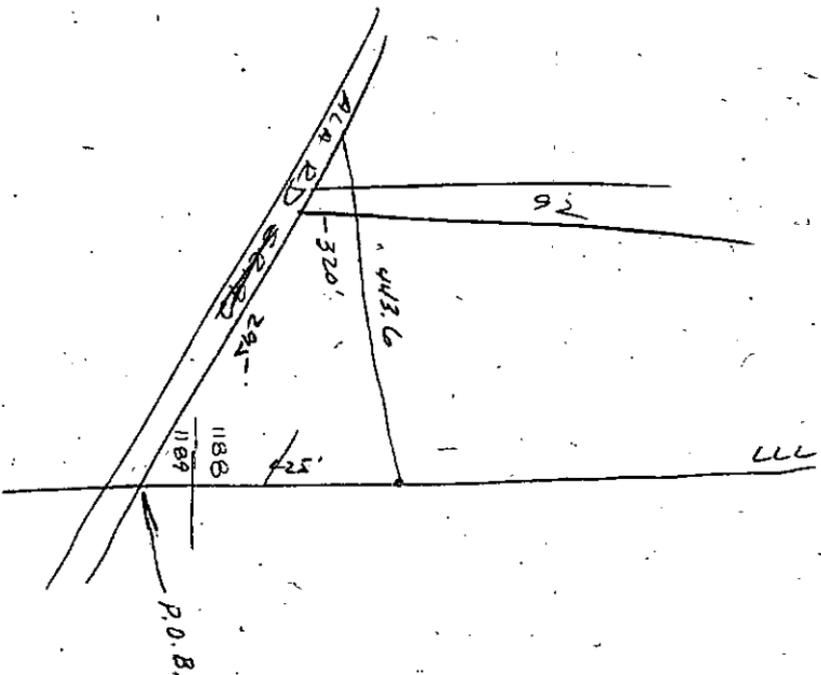
Bounded By: N. S. E. W.

Date	Grantor (From)	Grantee (To)	D.B.	Pg.	Type	W.D. Cons.			
12/29/69	BEGIN, WINIFRED	VERNER, JAMES L.	82	492	IND	22.00 22.1125			
4/22/70	VERNER, JAMES L.	AAA INVESTMENT & DEVELOPMENT CO.	105	14	IND	80 36.875			
7-10-73	AAA Invest & Develop.	BANK of Canton	145	203	W	100.00			
	City	G.M.D.	L.D.	Dimensions	198 30' Plat Book Correct. on				
	out		21	1188 * * 2.85 ACT	Return	Deed	Plat	Comp.	Used
			1189	2.83	3	?	?	3	3
	Subdivision				Block	Lot	Plat Book		Page
							3		236
Brief Legal Description: 3 AC LL 1188, 1189 LD 21 8 88									
FOR 93 TAX, 175 AC. Used FOR R/W PER DEED 1264/340 * * .005 ACT USED FOR R/W									
PER 8005 DEED 77016-324. 5/2/05									

82/492

12-29-65

W. WIMFRED TRIMM




Property Acquired From: Acct. No.	MAP	BLOCK	PAR	SUB	21-216	Block	15A
	OLD: 2126		015	A			
	NEW: 1506		Plat	Call No	Map	Block	Parcel

Date	Grantor (From)	Grantee (To)	D.B.	Pg.	Type	W.D. Cons
?/91	KEUCO, INC	RAKSHA, ENTERPRISES, INC	1037	243	W	215.00

City	G.M.D.	L.D.	L.L.	Dimensions	Acreage \times TBAC \pm			
		21	1188		Return	Deed	Plat	Comp. Used

Subdivision	Block	Lot	Plat Bk.	Page

Brief Legal Description: \times .021 AC \pm USED FOR R/W PER 1995 DEED 2173-257, 10/17/95



Name On Return:

Photo	Call No.

21-26		15A
Map	Block	Parcel

Name On Deed:

Property Address:

Property Acquired From:

Acquired By:	Deed Will	Approximate Date Acquired:	Recorded Yes No	D.B. Pg.	Size: (Dim. or Ac.)
--------------	-----------	----------------------------	-----------------	----------	---------------------

Bounded By:	N.	S.	E.	W.
-------------	----	----	----	----

G. Rec. 8/85

Date	Grantor (From)	Grantee (To)	D.B.	Pg.	Type	W.D. Cons.
8-85	KEVCO, Inc	EMOT Corrected 6-17-87 Stewart, Robert	476	90	WD	8.00
7/84	M ^{rs} DONALDS CORP	KEVCO, INC.	476	86	QC	
8/84	STEWART, ROBERT	" "	476	86	W	8 ⁰⁰ 59 ^{ft}

City	G.M.D.	L.D.	L.L.	Dimensions	Acreage				
		21	1188		Return	Deed	Plat	Comp.	Used

Subdivision	Block	Lot	Plat Book	Page
			25	202

Brief Legal Description:



Name On Return:				21-26		15A
Name On Deed:		Photo	Call No.	Map	Block	Parcel
Property Address:			Property Acquired From:			
Acquired By:	Deed <input type="checkbox"/> Will <input type="checkbox"/>	Approximate Date Acquired:	Recorded Yes <input type="checkbox"/> No <input type="checkbox"/>	D.B. <input type="checkbox"/> Pg. <input type="checkbox"/>	Size: (Dim. or Ac.)	
Bounded By:	N.	S.	E.	W.		

Date	Grantor (From)			Grantee (To)		D.B.	Pg.	Type	W.D.Cons.	
8/78	AAA INVST. & DEVEL. CO.			SHAWMAC INC.		246	355	W	20 ⁰⁰	
2/84	SHAWMAC, INC.			McDONALD'S CORP.		407	556	W	145 ⁰⁰	
7/84	McDONALD'S CORP.			KEVCO, INC.		436	272	QC	Paid in Cash	
City		G.M.D.	L.D.	L.L.	Dimensions	Acreage				
						Return	Deed	Plat	Comp.	Used
Subdivision						Block	Lot	Plat Book	Page	
								14	181	
Brief Legal Description:										

SECRET

SECRET


Property Acquired From:	MAP BLOCK	PAR SUB		
Acct. No.	OLD: 2126	015	21-26	15
	NEW: 1506	Photo 103	Map	Block Parcel

Date	Grantor (From)	Grantee (To)	D.B.	Pg.	Type	W.D. Cons
8/85	KEVCO, INC.	STEWART, ROBERT	476	90	W	8 ⁰⁰
3/89	STEWART, ROBERT 1/2 INT	STEWART, MYRIE J. 1/2 INT	781	281	W	-0-

City	G.M.D.	L.D.	L.L.	Dimensions	Acreage				
					Return	Deed	Plat	Comp.	Used

Subdivision	Block	Lot	Plat Bk.	Page

Brief Legal Description *No Value Change made due to swap in soft strip.*



FD-1

Name On Return: Begin, Winford, C. & Paul S.
590 Armstrong St.
Marietta, Ga.

2-44 —
 Photo Call No.

21-26		15
Map	Block	Parcel

Name On Deed:

Property Address: E/5 SR 92

Property Acquired From:

Acquired By:	Deed Will	Approximate Date Acquired:	Recorded Yes No	D.B. Pg.	Size: (Dim. or Ac.)
--------------	-----------	----------------------------	-----------------	----------	---------------------

Bounded By:	N.	S.	E.	W.
-------------	----	----	----	----

36

Date	Grantor (From)	Grantee (To)	D.B.	Pg.	Type	W.D. Cons.
6/25/65	HANBY, CHRIS		79	608	W/D	5.50 1RS
3-21-73	BEGIN, Winifred	AAA Investmt & Develop ^{Co.}	139	109	W	30 ⁰⁰
9/82	AAA INVESTMT DEV. CO.	STEWART, ROBERT	329	366	W	50 ⁰⁰

City	G.M.D.	L.D.	L.L.	Dimensions	Acreage				
					Return	Deed	Plat	Comp.	Used
out		21	1188		7	—	8.05	5	5

Subdivision	Block	Lot	Plat Book	Page
		less sale	3	236

Brief Legal Description: 54c LL 1188 LD 21

79-608

FD-1

Name On Return: Adwort	MAP — BLOCK — PAR — SUB — OLD: 2126	014				21-26		14
Name On Deed: STEWART	NEW: 1506	Photo 104	Col. No.			Map	Block	Parcel
Property Address: E/S SR 92					Property Acquired From:			
Acquired By:	Deed Will	Approximate Date Acquired:	Recorded Yes No	D.B.	Pg.	Size (Dim. or Ac.)		
Bounded By:	N.	S.	E.	W.				

Date	Grantor (From)	Grantee (To)	D.B.	Pg.	Type	W.D. Cons.				
11/13/69	SHUBERT, A.D.		103	641	WD	75.00 RTT				
3/89	STEWART, ROBERT ^{1/2 INT}	STEWART, MYRTLE J. ^{1/2 INT}	781	280	W	-0-				
10/22/07	STEWART, ROBERT ^{ESTATE}	STEWART, MYRTLE JANICE	9909	257	EX'IS DEED	-0-				
	City	G.M.D.	L.D.	L.L.	Dimensions	Acreage				
			21	1188		Return	Deed	Plat	Comp.	Used
							14.3	-	14	14.3
	Subdivision					Block	Lot	Plat Book	Page	
Brief Legal Description: 14.3 AC LL 1188 LD 21										

Robert Stewart

Property Acquired From:
Acct. No.

Photo	Call No
-------	---------

15-6		105
Map	Block	Parcel

Date	Grantor (From)	Grantee (To)	D.B.	Pg.	Type	W.D.Cons
3/6/97	WILLIAMS, DOROTHY P.	THE REVOCABLE TRUST OF GEORGE HOMER WILLIAMS JR & DOROTHY FARRIS WILLIAMS	2643	257	Corr W/D	-0-
3/4/97	THE REVOCABLE TRUST OF GEORGE HOMER WILLIAMS SR & DOROTHY FARRIS WILLIAMS	STEWART, MYRTLE JANICE	2643	280 281	QC W/D	400. ⁰⁰
10/22/07	^{ESTATE} STEWART, ROBERT	STEWART " "	9909	257	EX'S DEED	-0-
City		G.M.D.	L.D.	L.L.	Dimensions	Acreeage
				21	1188	2.08 AC
		Return	Deed	Plat	Comp.	Used
Subdivision		Block	Lot	Plat	Bk.	Page
				53		68
Brief Legal Description *ADJUSTED ACREAGE PER 1997 DEEDS 8/16/97						



MAP BLOCK PAR SUB

FD-1

Name On WILLIAMS, OLD: 2126
 Return: 635 WESTERIA DR. INDIANAPOLIS

013
1-43 50
 105 to Call No.

<u>21-24</u>		<u>13</u>
Map	Block	Parcel

33

Name On Deed: NEW: 1506

Property NE/
 Address: 1/5 SR 92

Property Acquired From:

Acquired Deed ___ Approximate Recorded
 By: Will ___ Date Acquired: Yes ___ No ___ D.B. ___ Pg. ___ Size: (Dim. or Ac.)

Bounded By: N. S. E. W.

Date	Grantor (From)	Grantee (To)	D.B.	Pg.	Type	W.D. Cons.
<u>10/30/65</u>	<u>ANDERSON, AOA G.</u>		<u>81</u>	<u>543</u>	<u>WD</u>	<u>1.65/RS</u>
<u>10/18/95</u>	<u>WILLIAMS, DOROTHY P.</u>	<u>(TRUSTEES) DOROTHY P. WILLIAMS, GEORGE H. WILLIAMS</u> <u>THE REVOCABLE TRUST OF GEORGE H. WILLIAMS & DOROTHY P. WILLIAMS</u>	<u>2211</u>	<u>185</u>	<u>DC</u>	<u>-0-</u>

City	G.M.D.	L.D.	L.L.	Dimensions	Acreage				
					Return	Deed	Plat	Comp.	Used
		<u>31</u>	<u>1188</u>		<u>3</u>	<u>3</u>	<u>2.51</u>	<u>2.5</u>	<u>2.51</u>
Subdivision					Block	Lot	Plat Book	Page	

Brief Legal Description: 2.51 AC LL 1188 LD 31



Property Acquired From:	MAP BLOCK PAR SUB OLD: 2126 026 F
Acct. No.	NEW: 1506 1060 Call No

21-26		26F
Map	Block.	Parcel


Date	Grantor (From)	Grantee (To)	D.B.	Pg.	Type	W.D. Cons
4/84	MEER, JACK C.	PULLIPS, THOMAS M.	399	86	W	25 ⁰⁰
5/30/02	JIHAROS INC CORP	JANKI USA, INC	5369	37	W/D	173 ⁰⁰

City	G.M.D.	L.D.	L.L.	Dimensions	Acreage $\times .56 AC.$				
		21	1188		Return	Deed	Plat	Comp.	Used
							25,555	89	76±

Subdivision	Block	Lot	Plat BK.	Page
			24	85

Brief Legal Description $\times .033 AC. \pm$ USED FOR R/W PER DEED 1486/325.

* See 1997 deed "QC" 29471061 from Bank of Canton to Kirnaviti Inc. Seems to pertain to lease only. ?? Also see 2947-64 Q. FROM DMB INC TO KIRNAVITI ABOUT LEASE AGREEMENT.



Property Acquired From:	MAP BLOCK PAR SUB OLD: 2126	026	G	21-26		26G
Acct. No.	NEW: 1506	P107	Call No	Map	Block	Parcel

Date	Grantor (From)	Grantee (To)	D.B.	Pg.	Type	W.D. Cons
5/84	PHILLIPS, THOMAS M.	MEER, JACK C.	399	87	W	25 ⁰⁰

City	G.M.D.	L.D.	L.L.	Dimensions	Acreage <i>0.82 AC.</i>			
					Return	Deed	Plat Comp.	Used
		21	1188				36, 136	
Subdivision					Block	Lot	Plat Bk.	Page
							24	85
Brief Legal Description <i>0.82 AC ± USED FOR R/W PER DEED 1486/330</i>								



Property Acquired From:
Acct. No.

MAP BLOCK PAR SUB
 OLD: 2126 026 H
 NEW: 1506 #108 Call no

21-26 26H
 Map Block Parcel

Date	Grantor (From)	Grantee (To)	D.B.	Pg.	Type	W.D. Cons
5/84	PHILLIPS, THOMAS M.	MEEK, JACK C.	399	88	W	25 ⁰⁰
5/84	MEEK, JACK C.	BARBER, JOHN R.	399	90	W	150 ⁰⁰
1-90	BARBER, JOHN R.	CITIZENS BANK	847	29	DUP	250 ⁰⁰
3/90	CITIZENS BANK	ETOWAH BANK	859	641	W	235 ⁰⁰
9/8/95	ETOWAH BANK	FISHER, RALPH	2179	291	LTD WD	255 ⁰⁰

City	G.M.D.	L.D.	L.L.	Dimensions	Acreage 1.01 AC ±				
					Return	Deed	Plat	Comp.	Used
		21	1188						

Subdivision	Block	Lot	Plat Bk.	Page
Deed of Assent 452/393			24	85-B

Brief Legal Description: FOR 94 TAX .02 AC. ± USED FOR R/W PER DEED 1426/250



Property
Acquired From:
Acct. No.

MAP D BLOCK 21 PAR 26 SUB D
 OLD: 2126 026 D
 NEW: 1506 Ph 109 Call No


<u>21-26</u>		<u>26D</u>
Map	Block	Parcel

Date	Grantor (From)	Grantee (To)	D.B.	Pg.	Type	W.D.Cons
		BARBER, JOHN R.	348	150		37.50
4/90	BARBER, JOHN R.	ETOWAH BANK	883 860	583 614	corr Deed	496.00
11/15/93	ETOWAH BANK	EVELYN GARLAND, GEORGE E	1664	102	LTS w/p	375.00
2/17/95	EVELYN GARLAND, GEORGE E	FISHER, RALPH	2031	107	w/D	375.00

City	G.M.D.	L.D.	L.L.	Dimensions	Acreage					
					<u>1.63 AC</u>	Return	Deed	Plat	Comp.	Used
		<u>21</u>	<u>1188</u>							

Subdivision	Block	Lot	Plat	Bk.	Page

Brief Legal Description * FOR 94 TAX .036 AC ± USED FOR R/W PER DEED 1426/254



Property Acquired From:	MAP — BLOCK — PAR — SUB OLD: 2126 . 026 . D	21-26		26D
Acct. No.	NEW: 1506	Photo 109	Call No	Map Block Parcel

Date	Grantor (From)	Grantee (To)	D.B.	Pg.	Type	W.D. Cons.
4/23	PHILIPS, THOMAS III. MEER, JACK C.	BARBER, JOHN R.	301 348	870 150	W	37 ⁵⁰

City	G.M.D.	L.D.	L.L.	Dimensions	Acreage 1.67				
		21	1188		Return	Deed	Plat	Comp.	Used
						.50 AC			5

Subdivision	Block	Lot	Plat Bk.	Page

Brief Legal Description *In 86 lot part of 26B as combined with this parcel*




Property Acquired From: Acct. No.	MAP BLOCK OLD: 2126 NEW: 1506	PAR SUB 026 B Photo 110 Call No	21-26 Map	Block	26B Parcel
---	-------------------------------------	--	--------------	-------	---------------

Date	Grantor (From)	Grantee (To)	D.B.	Pg.	Type	W.D. Cons
3/13/92	55.363% INT ESTATE MURDOCK CHARLES D. JR.	(AS TRUSTEES OF THE MARITAL TRUST CHARLES DOB: 43.637% MURDOCK KAREN F. & INT.	3508 1149	65670 264	ASSENT OF EX'S	-0-
3/13/92	ESTATE MURDOCK CHARLES D. JR.	(AS TRUSTEES OF OF THE RESIDUARY CHARLES DOB TRUST AND MURDOCK KAREN F. 56.363% INT.	3508 1149	65670 264	ASSENT OF EX'S	-0-
3/21/05	THE MARITAL TRUST & THE RESIDUARY TRUST FUND	DAWN M. & MURDOCK DONALD	7B13	30	WD	400. ⁰⁰

City	G.M.D.	L.D.	L.L.	Dimensions	Acreage .84 AC.			
		21	1188		Return	Deed	Plat Comp.	Used
						790		

Subdivision	Block	Lot	Plat Bk.	Page

Brief Legal Description * FOR 93 TAX. 065 AC ± USED FOR R/W PER DEED 1399/77.



Name On Return:				21-26		26B	
Name On Deed:		Photo		Call. No.		Map	
Property Address:		Property Acquired From: 26A					
Acquired By:	Deed ___ Will ___	Approximate Date Acquired:	Recorded Yes ___ No ___	D.B. ___ Pg. ___	Size: (Dim. or Ac.)		
Bounded By:	N.	S.	E.	W.			

Date	Grantor (From)	Grantee (To)	D.B.	Pg.	Type	W.D. Cons.
2/81	GODDARD, LEMON	BARBER, JOHN R.	301	870	W	80 ⁰⁰
3-87	BARBER, JOHN R.	MROZEN, CHARLES D.	607	197	W	345. ⁰⁰

City	G.M.D.	L.D.	L.L.	Dimensions	Acreage				
					Return	Deed	Plat	Comp.	Used
		21	1188					2.1	2.1±
Subdivision					Block	Lot	Plat Book	Page	

Brief Legal Description:

100
100

Property
Acquired From:
Acct. No.

MAP — BLOCK
OLD: 2126
NEW: 1506

PAR — SUB
027 A
Photo Call. No


21-26 27A
Map Block Parcel

Date	Grantor (From)	Grantee (To)	D.B.	Pg.	Type	W.D. Cons
9/91	SANDEASE, LTD COAST HOUSE, LTD	THE ESTATE OF REBECCA WIGHT CHERRY	1118	82	QC	-0-
10/29/99	Estate of Sims, Rebecca Wight Chem	Robert Stewart, Inc	2880	155	WD	385 ^{QC}
7/12/01	ROBERT STEWART, INC	TOWN LAKE STORAGE, LLC	4721	415	WD	1,000. ^{2 TRACTS OD}

City	G.M.D.	L.D.	L.L.	Dimensions	Acreage 6.7 Ac				
		21	1188		Return	Deed	Plat	Comp.	Used
						7.18			

Subdivision	Block	Lot	Plat Bk.	Page

Brief Legal Description * FOR 93 TAX .012 AC I USED FOR R/W PER DEED 1384/189



FD-427

Name On Return:

Photo	Call No.
-------	----------

21-26		27A
Map	Block	Parcel

Name On Deed:

Property Address: S.R. #92 + #205

Property Acquired From:

Acquired By:	Deed Will	Approximate Date Acquired:	Recorded Yes No	D.B. Pg.	Size (Dim. or Ac.)
--------------	-----------	----------------------------	-----------------	----------	--------------------

Bounded By:	N.	S.	E.	W.
-------------	----	----	----	----

Recorded Feb. 1982

Date	Grantor (From)	Grantee (To)	D.B.	Pg.	Type	W.D.Cons.
72	GOODARD, EARLY H.	SIMPSON, MAX TRITT, KNY	133	315	W/D	18.00
4-26-73	SIMPSON & TRITT	Cherry, John W.	141	356	W	26 ⁴⁰
11/81	CHERRY, JOHN W. "estate"	CHERRY, REBECCA W.	316	526	Exec. Deed	- 0 -

City	G.M.D.	L.D.	L.L.	Dimensions	Acreage				
					Return	Deed	Plat	Comp.	Used
		21	1188			7.18			
Subdivision					Block	Lot	Plat Book	Page	

Brief Legal Description:

1000
1000


Property Acquired From:	MAP BLOCK	PAR SUB		
	OLD: 2126	027	C	
Acct. No.	NEW: 1506	Plat No 1112	Call No	

2126		27C
Map	Block	Parcel

Date	Grantor (From)	Grantee (To)	D.B.	Pg.	Type	W.D. Cons
3/13/92	56.363% Int. ESTATE MURDOCK CHARLES D. JR.	43.637% Int. CHARLES DON AS TRUSTEES OF MURDOCK KAREN F. TRUST	3508 1149	65670 256	ASSGMT OF EX'S	-0-
3/13/92	ESTATE MURDOCK CHARLES D. JR.	ESTATE CHARLES DON (TRUSTEES OF) RESIDUARY MURDOCK, KAREN F. TRUST FUND	3508 1149	65670 260	ASSGMT OF EX'S	-0-
8/24/07	ESTATE MURDOCK CHARLES D. JR.	MURDOCK, KAREN F.	9819	43 47	LWD	-0-

City	G.M.D.	L.D.	L.L.	Dimensions	Acreage				
		21	1188	180x42=200	Return	Deed	Plat	Comp.	Used
Subdivision					Block	Lot	Plat	Bk.	Page

Brief Legal Description



Name On Return:

2-44
Photo Call No.

21-26
Map Block Parcel
27C

Name On Deed:

Property Address:

Property Acquired From:

Acquired By: Deed Will Approximate Date Acquired: Recorded Yes No D.B. Pg. Size (Dim. or Ac.)

Bounded By: N. S. E. W.

Date	Grantor (From)	Grantee (To)	D.B.	Pg.	Type	W.D. Cons.
5/21/14	GOODARD, EARLEY	Holbrook, Robert & Shirley	104	345	W	—
76	Holbrook, Robert et ux	Garren, Harold & Nellie	193	675	W	20 ⁰⁰
76	Garren, Harold + Nellie	Murdoch, Charles D.	205	232	W	24 ¹⁰

City	G.M.D.	L.D.	L.L.	Dimensions	Acreage				
					Return	Deed	Plat	Comp.	Used
	817	21	118	180 X 420'					

Subdivision	Block	Lot	Plat Book	Page

Brief Legal Description:




Property	MAP	BLOCK	PAR	SUB			
Acquired From: 21-26-27	OLD: 2126		027	J			
Acct. No.	NEW: 1506		P112	Call No	21-26	Block	275
					Map		Parcel

Date	Grantor (From)	Grantee (To)	D.B.	Pg.	Type	W.D. Cons
5/8/92	CHARLES DON III MURDOCK, KAREN F. &	HARDEN SCOTT R. D.D.S.	1200	247	W	126.60
2/19/04	HARDEN, SCOTT R. DDS	HARDEN REAL ESTATE ENTERPRISES, LLC	6885	159	QC	2 TRACTS -0-

City	G.M.D.	L.D.	L.L.	Dimensions	Acreage				
					Return	Deed	Plat	Comp.	Used
		21	1188	150X195'					
Subdivision					Block	Lot	Plat	Bk.	Page

Brief Legal Description



Property Acquired From:
Acct. No.

Photo	Call No
-------	---------


15N06 Map	Block	113 Parcel
--------------	-------	---------------

Date	Grantor (From)	Grantee (To)	D.B.	Pg.	Type	W.D.Cons
9/21/01	BARRON FAMILY LIVING TRUST	MARY D. BARRON MARITAL TRUST	4847	153	WD	-0

City	G.M.D.	L.D.	L.L.	Dimensions	Acreage 1AC				
		21	1188		Return	Deed	Plat	Comp.	Used

Subdivision	Block	Lot	Plat Bk.	Page
			3	228

Brief Legal Description



Name On Return:	Barron, P. L.	MAP BLOCK PAR SUB	FD-1
	OLD: 2126	033	21-26
Name On Deed:	NEW: 1506	113's Cont. No.	33
			Map Block Parcel

Property Address:	1/3 WADE GREEN RD			Property Acquired From:
Acquired By:	Deed Will	Approximate Date Acquired:	Recorded Yes No	D.B. Pg. Size: (Dim. or Ac.)
Bounded By:	N.	S.	E.	W.

Date	Grantor (From)	Grantee (To)	D.B.	Pg.	Type	W.D. Cons.
6/5/65	GODDARD EARLY		79	336	W/D	1.65/125
4/88	BARRON, P.L.	BARRON, P.L. & MARY D.	704	600	W	-0-
10-21-97	Barron, P.L. + Mary D.	Barron Family Living Trust	3974 3922	3/5 3/5	W/D W/D	-0-

City	G.M.D.	L.D.	L.L.	Dimensions	Acreage 1 AC				
out		21	1188	5'10" X 4'20"	Return	Deed	Plat	Comp.	Used
					2	2	2	5	dim
Subdivision					Block	Lot	Plat Book	Page	
							3	228	

Brief Legal Description: H/L LL 1188 LD 21

79-336

Property Acquired From: 113
Acct. No.

Photo	Call No
-------	---------

15ND4		113A
Map	Block	Parcel

Date	Grantor (From)	Grantee (To)	D.B.	Pg.	Type	W.D. Cons
7/20/01	BARRON FAMILY LIVING TRUST	MINNICK, TERESA E. & MIKE L.	4747	25B	WD	80 ⁰⁰

City	G.M.D.	L.D.	L.L.	Dimensions	Acreage				
		21	1188		Return	Deed	Plat	Comp.	Used
						1 AC			1 AC

Subdivision	Block	Lot	Plat Bk.	Page

Brief Legal Description



FD-1

Name On	ELLIS, OSCAR	MAP	BLOCK	PAR	SUB			
Return:	RT 3	OLD:	2126	032	39	21-26	32	
Name On Deed:		NEW:	1506	11470	Call No.	Map	Block	Parcel

Property Address: E/S WADE GREEN RD			Property Acquired From:		
Acquired By:	Deed <input type="checkbox"/> Will <input type="checkbox"/>	Approximate Date Acquired:	Recorded Yes <input type="checkbox"/> No <input type="checkbox"/>	D.B. <input type="checkbox"/> Pg. <input type="checkbox"/>	Size: (Dim. or Ac.)
Bounded By:	N.	S.	E.	W.	

Date	Grantor (From)	Grantee (To)	D.B.	Pg.	Type	W.D. Cons.
3/14/65	GARRETT, T. J.		78	208	WD	1.65 IRS
6/29/93	ELLIS, OSCAR LEE <small>ESTATE</small>	ELLIS, ELMER	1519	57	EX'S DOA	-0-
11/7/02	ELLIS, ELMER	9875 MAIN, LLC	5659	175	DC	-0-

City	G.M.D.	L.D.	L.L.	Dimensions	Acreage				
					Return	Deed	Plat	Comp.	Used
		21	1188	210 X 420	2	DIM			DIM
Subdivision					Block	Lot	Plat Book	Page	

Brief Legal Description: **H/L LL 1188 LD 21**



FD-1

Name On Return:	MAP -- BLOCK -- PAR -- SUB OLD: 2126	029	A	21-26		29A
Name On Deed:	NEW: 1506	Photo 1-15	Call No	Map	Block	Parcel
Property Address:	Property Acquired From:					
Acquired By:	Deed Will	Approximate Date Acquired:	Recorded Yes No	D.B. Pg.	Size: (Dim. or Ac.)	
Bounded By:	N.	S.	E.	W.		

Date	Grantor (From)	Grantee (To)	D.B.	Pg.	Type	W.D.Cons.
2-16-73	Huy Kendall G.L.	Ellis, O.L.	137	261	W	7 ⁰⁰
6/22/93	ELLIS, OSCAR LEE <i>ESTATE</i>	ELLIS, ELMER	1519	59	DOA	-0-
11/7/02	ELLIS, ELMER	9875 MAIN, LLC	5659	171 175	WD LDC	462.50 -0-

City	G.M.D.	L.D.	L.L.	Dimensions	Acreage				
		21	1188	210 x 308 x 210 132	Return	Deed	Plat	Comp.	Used

Subdivision	Block	Lot	Plat Book	Page

Brief Legal Description:



Property Acquired From:
Acct: No.

Photo	Call No
-------	---------

15-6		116
Map	Block	Parcel

Date	Grantor, (From)	Grantee (To)	D.B.	Pg.	Type	W.D. Cons
12-23-97	Kenneth A. Dowell, Margaret S.	Robert Stewart, Inc	4445 2937	431 208	CORR. W/D W/D	400 2
7/12/01	ROBERT STEWART, INC	TOWN LAKE STORAGE, LLC	4721	415	W/D	2 TRACTS 1,000. 00
5/11/07	TOWNE LAKE STORAGE, LLC	BELLS FERRY INVESTMENT GROUP, LLC	9608	105	W/D	1,000. 00

City	G.M.D.	L.D.	L.L.	Dimensions	Acreage	Return	Deed	Plat	Comp.	Used
		21	1188	2.4 AC	1.23 AC					
Subdivision					Block	Lot	Plat	Bk.	Page	

Brief Legal Description



Name On Return:		MAP BLOCK OLD: 2126	PAR. SUB 029		FD-1 21-26				29
Name On Deed: 2 1/2 2 1/2		NEW: 1506	Photo 116	Coll. No.	Map	Block	Parcel		
Property Address:				Property Acquired From:					
Acquired By:	Deed Will	Approximate Date Acquired:	Recorded Yes No	D.B. Pg.	Size: (Dim. or Ac.)				
Bounded By:	N.	S.	E.	W.					

Date	Grantor (From)	Grantee (To)			D.B.	Pg.	Type	W.D.Cons.			
4/17/72	Kuykendall, R.E. Est.	Kuykendall, G.L.			133	505	W/B				
76	Kuykendall, G.L.	Dowell, Margaret S.			191	658	W	45 ²⁶			
2-87	DOWELL, MARGARET S.	DOWELL, KENNETH A.			600	275	W	-0-			
City		G.M.D.	L.D.	L.L.	Dimensions		Acreage				
			21	1188			Return	Deed	Plat	Comp.	Used
Subdivision					Block	Lot	Plat Book	Page			
See 2nd card											
Brief Legal Description:											

100

100



R-3 Ackworth, GA

FD-1

Name On ~~McKENZIE, ALTON L.~~
Return: ~~RT-3~~ ACKWORTH, GA

2-44	47
Photo	Call No.

21-26		29
Map	Block	Parcel

Name On Deed: KUYKENDALL, R.E.

Property Address: SW 1/5 SR. 92

Property Acquired From:

Acquired By:	Deed <input type="checkbox"/> Will <input type="checkbox"/>	Approximate Date Acquired:	Recorded Yes <input type="checkbox"/> No <input type="checkbox"/>	D.B. <input type="checkbox"/> Pg. <input type="checkbox"/>	Size: (Dim. or Ac.)
--------------	---	----------------------------	---	--	---------------------

Bounded By:	N.	S.	E.	W.
-------------	----	----	----	----

Date	Grantor (From)	Grantee (To)	D.B.	Pg.	Type	W.D. Cons.
2/17/67	GODDARD, Early		89	208	WD	2.20 1RS
11-30-70	McKENZIE, JAMES A. & ALTON	KUYKENDALL, R.E.	109	530	WD	5.00 RTT
11-30-70	" " " "	" " " "	109	531	WD	5.00 RTT

City	G.M.D.	L.D.	L.L.	Dimensions	Acreage				
					Return	Deed	Plat	Comp.	Used
		21	1188	181x465 1RR	5	DIM			DIM
Subdivision					Block	Lot	Plat Book	Page	

Brief Legal Description: H/L LL 1188 LD 21

50


100-100000

100-100000

100-100000

Name On Return:	MAP: OLD: 2126	BLOCK	PAR: 030	SUB	21-26	30	
Name On Deed:	NEW: 1506		170	Call No.	Map	Block	Parcel
Property Address:	Property Acquired From:						
Acquired By:	Deed Will	Approximate Date Acquired:	Recorded Yes No	D.B. Pg.	Size: (Dim. or Ac.)		
Bounded By:	N.	S.	E.	W.			

Date	Grantor (From)	Grantee (To)	D.B.	Pg.	Type	W.D. Cons.
4/78	selling 1/2 YANDLE, JANE	MURDOCK, BOBBY R. ^{1/2 INT.}	243	895	W	1 ⁰⁰
	SEE BACK CARD	MURDOCK, ALBERT ROGER ^{1/2 INT.}				
11/89	MURDOCK, BOBBY RAY	MURDOCK, BOBBY RAY ^{1/2 INT.}	832	482	DOA	-0-
	City	G.M.D.	L.D.	L.L.	Dimensions	Acreage 5 AC.
			21	1188		Return Deed Plat Comp Used
Subdivision			Block	Lot	Plat Book	Page
Brief Legal Description:						



FD-1

Name On Return: **Murdock, Bobby**
 Acworth, Ga. R-1

2-44 38
 Photo Call No.

21-26 30
 Map Block Parcel

Name On Deed:

Property Address: **E/S WADE GREEN RD.**

Property Acquired From:

Acquired By: Deed Will — Approximate Date Acquired: Recorded Yes — No — D.B. — Pg. — Size: (Dim. or Ac.)

Bounded By: N. S. E. W.

Date	Grantor (From)	Grantee (To)	D.B.	Pg.	Type	W.D. Cons.
8/19/67	Wills, George A.	Murdock, Bobby R.	92	96	WD	5-50 IRS
8/2/74	Murdock, Bobby R. 1/2	Murdock, Albert Roger 1/2	170	744	W	—
12-10-74	Murdock, Bobby R.	Yandle, Jane 1/2	175	26	W	500

City	G.M.D.	L.D.	L.L.	Dimensions	Acreage				
out		21	118 1188		Return	Deed	Plat	Comp.	Used
					5	5	—	5.5	5

Subdivision	Block	Lot	Plat Book	Page

Brief Legal Description: **5 Ac LL 1188 LD 21**

(over)

92-96

5 ac.

1188 L 14 L D

on deed

Bp - E side of Wade Green Rd.

800' N 1° 30 min. E from inter-

section of E side of Wade Green

Rd. with N R/way of Hwy 92

S- 82° 21 min. E 182.7' to ditch

N- 0° 00 min. E 210' to SW R/way

of Hwy 92 spur where culvert

Runs under Hwy
W'y - along ditch that divides this
prop. From prop. of Gene Graevly

to pine tree at cor. of Gene

Graevly prop.

N- 188' to original E + W line of N

side of lot 1188
W- 400' to E side of Wade Green

Rd.

S- 380' along E side of Wade

Green Rd to B P

MAP BLOCK PAR SUB
 OLD: 2126 031
 NEW: 1506 118th Call No.

FD-1

21-26		31
Map	Block	Parcel

39

Name On Return: Gravelly, Acworth

Name On Deed:

Property Address: W/S SR 92
 Property Acquired From:

Acquired By: Deed Will Approximate Date Acquired: Recorded Yes No D.B. Pg. Size (Dim. or Ac.)

Bounded By: N. S. E. W.

Date	Grantor (From)	Grantee (To)	D.B.	Pg.	Type	W.D.Cons.
2/11/56	GODDARD, BOBA, EARLY Lemon W m etal	GRAVELLY, Eugene	36	232	WD	✓

City	G.M.D.	L.D.	L.L.	Dimensions	Acreage				
					Return	Deed	Plat	Comp.	Used
out		21	1128		1	/	-	/	/
Subdivision					Block	Lot	Plat Book	Page	

Brief Legal Description: 1 AC 221188 LD 21

36-232

LC 1188 21 $\frac{3}{20}$

BP: W/5 of Bells Ferry Rd

Beginning at S.C. Goddard Est.

E 210', N 210' W 210'

to Bells Ferry Rd

S 210' to 13P,

Bounded on SE by S.C.

Goddard Est. N by Tyson

Prop on W Bells Ferry Rd,

Name On Return: Johnson, G. Acworth,	MAP BLOCK PAR SUB OLD: 2126 NEW: 1506	006	FD-1 21-26	6
Name On Deed:	NEW: 1506	Photo 1-19	Map	Block
		Cell No.	Parcel	

Property Address: E/S SR 92	Property Acquired From:			
Acquired By: Deed Will	Approximate Date Acquired:	Recorded Yes No	D.B. Pg.	Size: (Dim. or Ac.)
Bounded By: N.	S.	E.	W.	

Date	Grantor (From)	Grantee (To)	D.B.	Pg.	Type	W.D. Cons.
9/29/63	Anderson, Ada Gardner	Johnson, Grady W.	71	425	WD	55 FRS
9/78	Johnson, Grady W.	SEAGRAVES, ELIZABETH ANN	250	262	W	15 ⁰⁰
1/14/05	SEAGRAVES, ELIZABETH	MARUCCI, MARIA	8041	157	WD	97.50

City	G.M.D.	L.D.	L.L.	Dimensions	Acreage				
					Return	Deed	Plat	Comp.	Used
out		21	1188	214 x 1RR	1	—	—	—	DIM
Subdivision					Block	Lot	Plat Book	Page	

Brief Legal Description: H/L LL 1188 LD 21

(over)

71-426
1188 AK2122D

NO acc.
undeel

Bp - Intersection of E side of
Bells Ferry Rd. with original
E + W line on N side of lot 1188
E - 289' to cor.

SW'ly - along ditch 197' to inter-
section of said ditch with Bells
Ferry Rd.

N'ly - 214' to Bp

Said prop. bounded by:

W - Bells Ferry Rd.

N - Said original line

SE - By other prop. of Mrs. Ada
Goddard Anderson

Said tract being triangular
in shape

Property Acquired From:	MAP BLOCK OLD: 2126	PAR SUB 007	2126	7
Acct. No.	NEW: 1506	Photo Call No 120	Map	Block Parcel


REC. 10-91

Date	Grantor (From)	Grantee (To)	D.B.	Pg.	Type	W.D.Cons
5/88	FAITH ASSEMBLY OF GOD	BELLS FERRY FAITH ASSEMBLY OF GOD OF ACWORTH	1077	199	W	-0-
2/26/04	BELLS FERRY FAITH ASSEMBLY OF GOD OF ACWORTH, GA	FAITH FAMILY CHURCH, INC	6905	422	QC	-0-
2/13/04	GEORGIA DISTRICT ASSEMBLIES OF GOD, INC	" " "	6905	421	QC	-0-

City	G.M.D.	L.D.	L.L.	Dimensions	Acreage	Return	Deed	Plat	Comp.	Used
		21	1188		3.316 AC					

Subdivision	Block	Lot	Plat Bk.	Page

Brief Legal Description * PARCELS 121 & 122 COMBINED PER RICKY IN TAX ASSESSORS OFFICE. 5/6/99



Name On Return: Gibson, Fred J.
Acworth, Ga. R-1

244 48
Photo Call No.

FD-1
2126 7
Map Block Parcel

Name On Deed:

Property Address: E/5 SR 92

Property Acquired From:

Acquired By: Deed Will Approximate Date Acquired: Recorded Yes No D.B. Pg. Size: (Dim. or Ac.)

Bounded By: N. S. E. W.

Date	Grantor (From)	Grantee (To)	D.B.	Pg.	Type	W.D. Cons.
3/28/64	Anderson Ado Goddard	Gibson, Fred J.	72	625	WD	1000 ⁰² / ₅₀
6/78	GIBSON, POLLY BORINE	GIBSON, DAVID C.	646 241	631 199	OC W	-0- -0-
6/84	GIBSON, DAVID C.	FAITH ASSEMBLY of GOD	406	273	W	12 ⁵⁰

City	G.M.D.	L.D.	L.L.	Dimensions	Acreage 1.3 ±				
out		21	1188	278 x 478 IRR	Return	Deed	Plat	Comp.	Used
					2	dim	-	-	dim
Subdivision					Block	Lot	Plat Book	Page	

Brief Legal Description: A/L LL1188 LD 21

72-685-
1188 LL 211 LD
no ac.
on deed

Bp - SW cor. of prop. of Grady

Johnson located on E side of

Bells Ferry Rd. + which point is

located 214' in a S'ly direction

measured along E side of said rd.

From its intersection with original

E + W line on N side of 1st 1188.

NE 1/4 - 200' + on E cor. of said

Johnson prop. located on original

NE + W line 289' E of intersection

of said original line with E side

of Bells Ferry Rd.

E - 412'

SW 1/4 - 418' + on E side of Bells Ferry

Rd.

NW 1/4 - 278' + on Bp

Name On Return:	MAP BLOCK PAR SUB OLD: 2126	007	A	21-26		7A
Name On Deed:	NEW: 1506	Photo 121	Call No.	Map	Block	Parcel

Property Address:	Property Acquired From:
-------------------	-------------------------


Acquired By:	Deed Will	Approximate Date Acquired:	Recorded Yes No	D.B. Pg.	Size: (Dim. or Ac.)
Bounded By:	N.	S. IN	E.	W.	

Date	Grantor (From)	Grantee (To)	D.B.	Pg.	Type	W.D. Cons.
10/79	GIBSON, FRED J.	FRED W. & DORIE GIBSON	274	386	W	1 ⁰⁰
6-87	GIBSON, FRED W. & DORIE	BELLS FERRY FAITH ASSEMBLY OF GOD OF ALABAMA, INC.	635	82	W	165.00

City	G.M.D.	L.D.	L.L.	Dimensions	Acreage				
120		21	1188		Return	Deed	Plat	Comp.	Used
							1.06		1.06
Subdivision					Block	Lot	Plat Book	Page	
							16	34	

Brief Legal Description:

DEED WITH 120 TAX ASSESS 5/1
 BELL'S FERRY FAITH ASSEMBLY OF GOD OF ALABAMA, INC.



MAP BLOCK PAR SUB
 Name On Return: OLD: 2/26 8
 Name On Deed: NEW: 1506 122

21-26		8
Map	Block	Parcel

Property Address: _____ Property Acquired From: _____

Acquired By: Deed Will _____ Approximate Date Acquired: 6/11/94 Recorded Yes No _____ D.B. Pg. _____ Size: (Dim. or Ac.) _____


Bounded By: N. _____ E. _____ W. _____

Date	Grantor (From)	Grantee (To)	D.B.	Pg.	Type	W.D.Cons.
	Gg. District Assemblies of God, Inc.	Faith Assembly of God	1981 500	48 298	CORR. WD	-0-
3/8/94	Faith Assembly of God	Bella Ferry Faith Assembly of God, Inc.	1836	318	WD	-0-

City	G.M.D.	L.D.	L.L.	Dimensions	Acreage				
					Return	Deed	Plat	Comp.	Used
EV	24	21	1188						

Subdivision	Block	Lot	Plat Book	Page
EV				

Brief Legal Description: ~~FOR 93 TAX .006 AC~~ *USED FOR R/W PER DEED 1339/26, NO VALUE CHANGE MADE DUE TO SMALL AMOUNT.



Name On *MERRITT, John T.*
 Return: *Rt 1 Akworth, Ga.*
 Name On Deed:

2-44 *51*
 Photo Call No.

FD-1
21-26 *8*
 Map Block Parcel

32

Property Address: *NE 1/5 SR 92* Property Acquired From:

Acquired By: Deed Will Approximate Date Acquired: Recorded Yes No D.B. Pg. Size: (Dim. or Ac.)

Bounded By: N. S. E. W.

Date	Grantor (From)	Grantee (To)	D.B.	Pg.	Type	W.D.Cons.
<i>12/14/65</i>	<i>SLOAN, A.C.</i>		<i>83</i>	<i>135</i>	<i>WD</i>	<i>3.30/1RS</i>

~~*12/27/74* *MERRITT, J.T. & Aileen C. Schuerman, Marg L.* *769* *1138* *W* *7.00*~~

<i>7/80</i>	<i>MERRITT, AILEEN C.</i>	<i>GA. DISTRICT ASSEMBLIES of GOD, INC.</i>	<i>290</i>	<i>493</i>	<i>W</i>	<i>15⁰⁰</i>
-------------	---------------------------	---	------------	------------	----------	------------------------

City	G.M.D.	L.D.	L.L.	Dimensions	Acreage				
					Return	Deed	Plat	Comp.	Used
		<i>21</i>	<i>1188</i>	<i>230x325 1RR</i>					

Subdivision	Block	Lot	Plat Book	Page

Brief Legal Description: *H/L LL 1188 LD 21*



MAP BLOCK PAR SUB
 Property OLD: 2126 009
 Acquired From:
 Acct. No. NEW: 1506 123


2126		9
Map	Block	Parcel

Date	Grantor (From)	Grantee (To)	D.B.	Pg.	Type	W.D. Cons
		"RESERVES LIFE ESTATE" SCHUERMAN, MARY L.				
REC. 12/16/93	BENSON, EARL L.	T.C.B. CONST. INC.	1679	163	QC	7.50
3/28/02	T.C.B. CONSTRUCTION, INC.	FARM FAMILY CHURCH, INC.	5276	351	WD	30.00

City	G.M.D.	L.D.	L.L.	Dimensions	Acreage				
					Return	Deed	Plat	Comp.	Used
		21	1188	205 X 135					

Subdivision	Block	Lot	Plat Bk.	Page

Brief Legal Description



Shannon

FD-1

Name On Return: *R-0 Acworth, GA*

2-44	49
Photo	Call No.

21-26		9
Map	Block	Parcel

31

Name On Deed: *SCHLERMAN, MARY L.*

Property Address: *W/5 MERRITT RD.*

Property Acquired From:

Acquired By:	Deed Will <input type="checkbox"/>	Approximate Date Acquired:	Recorded Yes <input type="checkbox"/> No <input type="checkbox"/>	D.B. <input type="checkbox"/> Pg. <input type="checkbox"/>	Size (Dim. or Ac.)
--------------	------------------------------------	----------------------------	---	--	--------------------

Bounded By:	N.	S.	E.	W.
-------------	----	----	----	----

Date	Grantor (From)	Grantee (To)	D.B.	Pg.	Type	W.D.Cons.
2/8/69	MERRITT, J.T. et ux		99	562	WD	1/20 ETT
7/23/74	"	"	167	438	W	10 ⁰
2/88	<i>"Reserve 1/2 acate"</i> SCHLERMAN, MARY L.	BENSON, EARL	689	598	W	-0-

City	G.M.D.	L.D.	L.L.	Dimensions	Acreage				
					Return	Deed	Plat	Comp.	Used
		21	1188	205X135 1RR					dim

Subdivision	Block	Lot	Plat Book	Page

Brief Legal Description: *H/L LL1188 LD 21*

367
111
878

Name On Return:	MAP BLOCK OLD: 2126	PAR SUB 004 A	2-12-14			
Name On Deed:	NEW: 1506	Photo 129	Call No.	Map	Block	Parcel 4A
Property Address:	S.R. # 205		Property Acquired From:			
Acquired By:	Deed Will	Approximate Date Acquired:	Recorded Yes No	D.B. Pg.	Size (Dim. or Ac.)	
Bounded By:	N.	S.	E.	W.		

Date	Grantor (From)	Grantee (To)	D.B.	Pg.	Type	W.D.Cons.				
72	HUEY T. J. JR + RITA	NEALEY, ROBERTA + RITA H.	121	123	W/D	—				
8/29/02	NEALEY, RITA H. + ROBERT A.	THE PEAKS AT BELLS FERRY LIMITED PARTNERSHIP	5490	386	W/D	1,470. ⁶⁰				
	City	G.M.D.	L.D.	L.L.	Dimensions	Acreage 97AC				
			21	1117	15.48 AC	Return	Deed	Plat	Comp.	Used
							1-2			
	Subdivision	Block	Lot	Plat Book	Page					
Brief Legal Description: * FOR 94 TAX .031AC. * USED FOR P/L PER DEED 1406/313.										



Property
Acquired From:
Acct. No.

MAP BLOCK PAR SUB
OLD: 2126
NEW: 1506
Photo 130 Call No

2126
Map Block Parcel
4

Date	Grantor (From)	Grantee (To)	D.B.	Pg.	Type	W.D.Cons
REC. 9/91	ESTATE HUEY, RUTH TYSON	HUEY, T. J., JR.	1053	1-3	"	"
8/15/97	ESTATE HUEY, NELA RUTH	NEALEY, RITA HUEY 1/4 INT.	2808	354 128 125	Ad/D Coll Adm's DEED	-0-
11/5/97	HUEY, T.	THE ESTATE OF T.J. HUEY JR 3/4 INT.	2808	131 134		
11/15/97	ESTATE OF Huey, T.J., Jr.	Nealey, Rita	2886	11	EX DUP	-0-
11/5/97	ESTATE OF Huey, T.J., Jr.	Nealey, Rita	2886	13 116 19	EX DUP	-0-
12-2000	Nealey, Ri	Newar Investment, LLC	9295	273	WD	100.00

City	G.M.D.	L.D.	L.L.	Dimensions	Acreage	Return	Deed	Plat	Comp.	Used
		21	1117 1118	1.43 AC ±	15.91 AC					

Subdivision	Block	Lot	Plat Bk.	Page

Brief Legal Description: * FOR 94 TAX .061 AC. ± USED FOR R/W PER DEED 1399/81.

10/10/10

10/10/10

10/10/10

10/10/10

10/10/10

10/10/10

10/10/10

10/10/10

10/10/10

10/10/10

10/10/10

10/10/10

10/10/10

Name On Huey, T.J. Jr.
 Return: Acworth, Ga. R-3
 Name On Deed:

2-44 17
 Photo Call No.

FD-1
 2126 4
 Map Block Parcel

22

Property Address: ON SR 92
 Property Acquired From:

Acquired Deed ___ Approximate Recorded Size:
 By: Will ___ Date Acquired: Yes ___ No ___ D.B. ___ Pg. ___ (Dim. or Ac.)

Bounded By: N. S. E. W.

Date	Grantor (From)	Grantee (To)	D.B.	Pg.	Type	W.D. Cons.
10/14/61	Tyson, Andy E.	Huey, T.J. Jr + Ruth	64	355	WD	—
4/20/65	TYSON, ANDY E Jr. et al		82	483	WD	—

City	G.M.D.	L.D.	L.L.	Dimensions	Acreage				
					Return	Deed	Plat	Comp.	Used
out		25 21	1118 1117		17	—	—	18±	17

Subdivision	Block	Lot	Plat Book	Page
		PART →	3	2091

Brief Legal Description: 17 Ac LL 1117, 1118

64-1555-

LL 1118, 1117 2, ST
10

BP W/S of Bell's Ferry rd (Hung '92)

11146' N from where W/S of rd.

intersects W/S of Old Fields rd.

N along W/S of Bellefong rd (Hung '92

100', W184' to W line of

LL 1117 (E original line of LL 1118)

W L. L. 1118 for 55'

5' for 100'

E for 55' to pin in E original

LL 1118 (W line of LL 1117)

E 171' to W/S of Bell's

Ferry rd (State Hwy 92) SP

FD-1

Name On Return: Tyson, And Act	MAP OLD: 2126	BLOCK PAR SUB 005	
Name On Deed:	NEW: 1506	131 No	

21-26		5
Map	Block	Parcel

Property Address: ON SR 92	Property Acquired From:			
Acquired By: Deed Will	Approximate Date Acquired:	Recorded Yes No	D.B. Pg.	Size: (Dim. or Ac.)
Bounded By: N.	S.	E.	W.	

SEE 5407 79

Date	Grantor (From)	Grantee (To)	D.B.	Pg.	Type	W.D. Cons.
4/20/65	Huey, Ruth Tyson ^{et al}	Tyson, Andy E. Elsie B.	82	598	WD	—

City	G.M.D.	L.D.	L.L.	Dimensions	Acreage 17.5 AC				
out		15 31	1117	2.6 AC ± 17.4 ± 17.48 ±	Return	Deed	Plat	Comp.	Used
					TR	3	—	18 ±	18
Subdivision					Block	Lot	Plat Book	Page	
						PART →	3	209	

Brief Legal Description: 18 AC LL 1117 * FOR 93 TAX, 021 AC ± USED FOR R/W PER DEED 1339/38, * FOR 93 TAX, 083 AC ± USED FOR R/W PER DEED 1339/42.

9271509

Property Acquired From:
Acct. No.

Photo	Call No
-------	---------

15N016		132
Map	Block	Parcel

Date	Grantor (From)	Grantee (To)	D.B.	Pg.	Type	W.D. Cons
4/22/04	HATCH, PATRICIA	ALLEGIANCE LAND PROPERTIES TWO, LLC	70216	142	LTD WD	261.00
4/22/04	ELSI E. TYSON, ANDY E. JR.	" " "	70216	139 135	QC LTD WD	FOR 14.74 AC 1110.60
4/22/04	HATCH, PATRICIA	" "	70216	1412	QC	-0-
<p><i>Handwritten:</i> D of HI for TYSON WOODS</p>						
City		G.M.D.	L.D.	L.L.	Dimensions	Acreage <u>50 AC ±</u>
					15.24 AC	
Subdivision		Block	Lot	Plat Bk.	Page	
				3	209	
Brief Legal Description						



Name On Return:	MAP — BLOCK OLD: 2126	PAR — SUB 005 A	21-26		5A
Name On Deed:	NEW: 1506	Photo 132	Coll No.	Map	Block Parcel
Property Address:	Property Acquired From:				
Acquired By:	Deed — Will —	Approximate Date Acquired:	Recorded Yes — No —	D.B. — Pg. —	Size: (Dim. or Ac.)
Bounded By:	N.	S.	E.	W.	

Date	Grantor (From)	Grantee (To)	D.B.	Pg.	Type	W.D.Cons.
12/30/75	TYSON, ANDY & ELSIE ^{Jr.}	TYSON, PATRICIA JUNE	191	309	W	—
1/79	TYSON, PATRICIA JUNE	HATCH, PATRICIA T. ^{AUBURN FRANK}	254	170	W	-0-
8/26/95	HATCH, AUBURN FRANK	HATCH, PATRICIA T.	1592	178	QC	-0-

City	G.M.D.	L.D.	L.L.	Dimensions	Acreage				
					Return	Deed	Plat	Comp.	Used
		21	1117						
Subdivision					Block	Lot	Plat Book	Page	
						PT →	3	209	

Brief Legal Description:



FDI

Name On Return: <i>R-3 AC</i>	MAP OLD: 2126	BLOCK	PAR 003	SUB C	
Name On Deed: <i>JOINER, JOH</i>	NEW: 1506		133		

21-26		3C
Map	Block	Parcel

Property Address: <i>MERRITT ROAD</i>	Property Acquired From: _____			
Acquired By: Deed _____ Will _____	Approximate Date Acquired: _____	Recorded Yes _____ No _____	D.B. _____ Pg. _____	Size: (Dim. or Ac.)
Bounded By: N. _____	E. _____	W. _____		

Date	Grantor (From)	Grantee (To)	D.B.	Pg.	Type	W.D. Cons.
11-14-69	<i>McLAUGHLIN, GEORGE L</i>	<i>JOINER, JOHN W. & ERNIE M.</i>	104	48	WD	3 ⁰⁰ / _{PTT}
12/21/04	<i>JOINER, JOHN W. & ERNIE M.</i>	<i>LEGIANCE-TYSON WOODS II PROPERTIES, LLC</i>	7597	375 371	QC WD	200 ⁰⁰

City	G.M.D.	L.D.	L.L.	Dimensions	Acreage <i>2.0</i>				
	817	21	1117	184 X 473	Return	Deed	Plat	Comp.	Used
Subdivision					Block	Lot	Plat Book	Page	

Brief Legal Description: *PART LN 1117 DIST. 21*



Property Acquired From:
Acct. No.

Photo	Call No
-------	---------

15NDX6		134
Map	Block	Parcel

Date	Grantor (From)	Grantee (To)	D.B.	Pg.	Type	W.D. Cons
4/24/02	KATE SCOTT, PAUL F. &	KATE W. SCOTT, PAUL F. &	* 5270	241	WD	D
12/21/04	SCOTT, PAUL F.	ALLEGIANCE-TYSON WOODS PROPERTIES, LLC.	7597	388 385	QC LSD	126. ⁰⁰

City	G.M.D.	L.D.	L.L.	Dimensions	Acreage 3.16				
		21	1117	6.66 AC **1.09 AC	Return	Deed	Plat	Comp.	Used
Subdivision					Block	Lot	Plat Bk.	Page	
							3	209	

Brief Legal Description * DESCRIPTION COVERED 3 PARCELS (134, 135 & 138) ONLY SHOWED GRANTOR OWNING 139 ASSUMED NIC ??? * Records 15NDX-133, 135 + 138 Combined 6-12-07
 ** 5.77 AC Used For Tyson Woods Phase 2 6-12-07

(over)

89-162

576 ac.
conded

1117 LK 21RD

Bp - located on S original line of lot 1117 located 411' W of original S/E cor of lot

N. Parallel to E original line of said lot 473,

W- 475'

S- 473'

N- $89^{\circ} 00'$ E 475' to Bp

The Grants Reserve a 15' $\frac{R}{way}$ across S portion of Prop.

MAP BLOCK PAR SUB

FD-1

Name On Return: *R-3 AC*
 OLD: 2126

011	24	32'
135 to	Call No.	

21-26		11
Map	Block	Parcel

Name On Deed: *WORTHY*
 NEW: 1506

Property Address: *E/OFF SR 92*

Property Acquired From:


Acquired By: Deed Will Approximate Date Acquired: Recorded Yes No D.B. Pg. Size: (Dim. or Ac.)

Bounded By: N. S. E. W.

Date	Grantor (From)	Grantee (To)	D.B.	Pg.	Type	W.D. Cons.
12/21/68	FOSTER, THOMAS D		99	98	WD	1.00 RTT
12/21/04	WORTHY, BENNY	ALLEGIANCE-TYSON WOODS II PROPERTIES, LLC	7597	395 391	WD	150 ^{sq}

City	G.M.D.	L.D.	L.L.	Dimensions	Acreage .75				
		31	1117	185x472 ²³⁵	Return	Deed	Plat	Comp.	Used
					-	DIM			DIM
Subdivision					Block	Lot	Plat Book	Page	

Brief Legal Description: *H/L 221117 LD 31*



Property
Acquired From:
Acct. No.

Photo	Call No

15N06		136
Map	Block	Parcel

Date	Grantor (From)	Grantee (To)	D.B.	Pg.	Type	W. D. Cons
12/21/04	TOUHY, CAROL ANN	ALLEGIANCE - TYSON WOODS II PROPERTIES, LLC	7597	368 363	QC WJD	136. ⁷⁰

City	G.M.D.	L.D.	L.L.	Dimensions	Acreage	3.25 AC			
		21	1117		Return	Deed	Plat	Comp.	Used

Subdivision	Block	Lot	Plat Bk.	Page
			74	120

Brief Legal Description



Name Of Touhy, Robert
Return: Acworth, Ga.

MAP BLOCK PAR SUB
OLD: 2126 012
NEW: 1506 1369 all No

FD-1

21-26		12
Map	Block	Parcel

Name On Deed:

Property Address: *E/OFF SR 92*

Property Acquired From:

Acquired By:	Deed Will	Approximate Date Acquired:	Recorded Yes No	D.B. Pg.	Size: (Dim. or Ac.)
--------------	-----------	----------------------------	-----------------	----------	---------------------

Bounded By:	N.	S.	E.	W.
-------------	----	----	----	----

Date	Grantor (From)	Grantee (To)	D.B.	Pg.	Type	W.D. Cons.
5/5/67	MERRITT, John T. AILEEN C.	Touhy, Robert M.	90	309	WD	—
2-20-68	MERRITT, JOHN T. AILEEN C. ESTATE	Touhy, Robert M.	95	292	W/O	
7/10/03	TOUHY, ROBERT M.	TOUHY, CAROL ANN	16323	1	EX'S DEED	-0-

City	G.M.D.	L.D.	L.L.	Dimensions	Acreage <i>2.26 AC</i>				
out		21	1117	411' x 330' 683	Return	Deed	Plat	Comp.	Used
					10	10			DMA

Subdivision	Block	Lot	Plat Book	Page
XX 3.25 AC			74	120

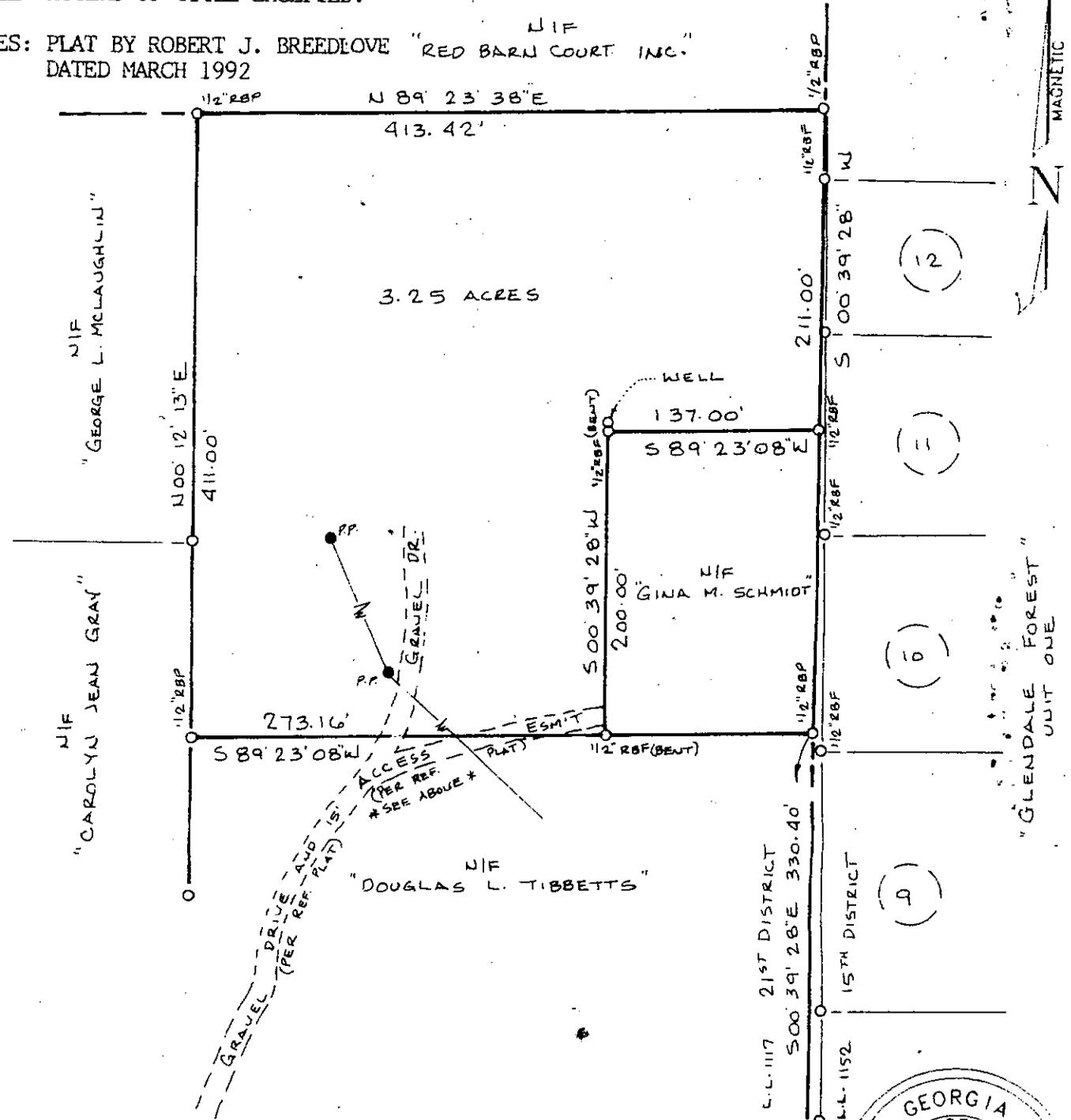
Brief Legal Description: *H/L LL117 LD21 XX ADJUSTED ACREAGE PER PLAT ATTACHED 7/10/03*



The field data upon which this map or plat is based has a closure precision of one foot in 19,000 feet and an angular error of 07' per angle point and was adjusted using COMP rule. This map or plat has been calculated for closure and is found to be accurate within one foot in 70,000 feet.


NOTES: PROPERTY SUBJECT TO ALL EASEMENTS AND RESTRICTIONS OF RECORD.
ALL MATTERS OF TITLE EXCEPTED.

REFERENCES: PLAT BY ROBERT J. BREEDLOVE "RED BARN COURT INC."
DATED MARCH 1992



SURVEY FOR:	CAROL ANN TOUHY
PROPERTY LOCATED AT:	
LOT	
LAND LOT	1117, 21st District 2nd Section Cherokee County Ga.
DATE:	05-31-2000
SCALE	1" = 100'
THIS PROPERTY (IS) (IS NOT) LOCATED IN A FEDERAL FLOOD AREA AS INDICATED BY FIA OFFICIAL FLOOD HAZARD MAPS.	


FOSTER SURVEYING, INC.
185 Stockwood Drive
Suite 170
Woodstock, GA 30188
(770) 592-4145
FAX: 770-592-2472



G. Thomas Foster, Jr.
REGISTERED LAND SURVEYOR #2695


GRAPHIC SCALE

EQUIPMENT USED: NIKON DTM 300



Property Acquired From: <u>2/20/92</u>	MAP BLOCK PAR SUB OLD: 22126 NEW: 1506	012 B	2126		2B	
Acct. No.		Photo 136	Call No A	Map	Block	Parcel

Date	Grantor (From)	Grantee (To)	D.B.	Pg.	Type	W.D. Cons.																												
3/20/92	TOUHY, ROBERT M	TIBBETTS, DOUGLAS L	1166	119	LW	FOR 89 AC. 7.00																												
3/20/92	TOUHY, ROBERT M.	" " "	1156	289	LW	FOR 2.22 AC. 81.00																												
12/21/04	TIBBETTS, DOUGLAS LENAED	ALLEGIANCE-TYSON WOODS II PROPERTIES, LLC	7597	409 405	QC LWD	444.40																												
<table border="1"> <tr> <td>City</td> <td>G.M.D.</td> <td>L.D.</td> <td>L.L.</td> <td>Dimensions</td> <td colspan="2">Acreage .89 + 2.22 AC = 3.11 AC</td> </tr> <tr> <td></td> <td></td> <td>21</td> <td>1117</td> <td></td> <td>Return</td> <td>Deed</td> </tr> <tr> <td></td> <td></td> <td></td> <td></td> <td></td> <td>Plat</td> <td>Comp.</td> </tr> <tr> <td></td> <td></td> <td></td> <td></td> <td></td> <td>Used</td> <td></td> </tr> </table>							City	G.M.D.	L.D.	L.L.	Dimensions	Acreage .89 + 2.22 AC = 3.11 AC				21	1117		Return	Deed						Plat	Comp.						Used	
City	G.M.D.	L.D.	L.L.	Dimensions	Acreage .89 + 2.22 AC = 3.11 AC																													
		21	1117		Return	Deed																												
					Plat	Comp.																												
					Used																													
Subdivision			Block	Lot	Plat Bk.	Page																												
Brief Legal Description																																		



Property Acquired From:
Acct. No.

Photo	Call No
-------	---------

15-6		137
Map	Block	Parcel


Date	Grantor (From)	Grantee (To)	D.B.	Pg.	Type	W.D. Cons	
		^{1/2} INT. SCHMIDT, GINA M.					
9/24/98	SCHMIDT, GLEN RUSSELL	^{1/2} INT. SCHMIDT, DUSTIN KENNETH	3299	37	W/D	15. ⁰⁰	
12/14/01	SCHMIDT, DUSTIN KENNETH	^{1/2} INT. SCHMIDT, GLEN R.	5014	25B	QC	-0-	
12/21/04	SCHMIDT, GLEN R. & GINA M.	AWEGIANCE-TYSON WOODS II PROPERTIES, LLC	7597	416 412	QC W/D	166. ⁰⁰	
City		G.M.D.	L.D.	L.L.	Dimensions	Acreage	103
			21	1117	137x260	Return	Deed
Subdivision		Block	Lot	Plat	Bk.	Page	Used
Brief Legal Description							



Name On Return:	MAP BLOCK PAR. SUB OLD: 2126 012 A	21-26	12A	
Name On Deed:	NEW: 1506 137-1st - City No.			Map

Property Address:	Property Acquired From:				
Acquired By:	Deed <input type="checkbox"/> Will <input type="checkbox"/>	Approximate Date Acquired:	Recorded Yes <input type="checkbox"/> No <input type="checkbox"/>	D.B. <input type="checkbox"/> Pg. <input type="checkbox"/>	Size: (Dim. or Ac.)
Bounded By:	N.	S.	E.	W.	

Date	Grantor (From)	Grantee (To)	D.B.	Pg.	Type	W.D.Cons.
11/82	TOUHY, ROBERT M.	TOUHY, ROBERT C.	331	803	W	-0-
4-87	TOUHY, ROBERT C.	TOUHY, ROBERT C. E. ANGELA W.	621	347	W	-0-
4/90	TOUHY, ROBERT C. ANGELA W.	SCHMIDT, GLEN R. GINA M.	871	421	W	60.00
	City	G.M.D.	L.D.	L.L.	Dimensions	Acreage
			21	1117	137 X 200	Return Deed Plat Comp Used
						.63 .63
	Subdivision	Block	Lot	Plat Book	Page	
Brief Legal Description:						



Property Acquired From: **21-26-11**
 Acct. No. **NEW: 1506**

MAP BLOCK PAR SUB
OLD: 2126
011 A
NEW: 1506
138 Call No

21-26 **11A**
 Map Block Parcel

Date	Grantor (From)	Grantee (To)	D.B.	Pg.	Type	W.D.Cons
3/90	WORTHY, BENNY J.	GRAY, CAROLYN JEAN	859	203	W	-0-
3/25/91	GRAY, CAROLYN JEAN	WORTHY, BENNY J.	1344	221	W	-0-
6/6/97	Worthy, Benny J.	Gray, Carolyn Jean	2786	161	WD	-0-
12/21/04	GRAY, CAROLYN JEAN	INTEGRATED-TYSONS WOODS II PROPERTIES, LLC	7597	398	WD	150. ⁰⁰

Handwritten: **COMBINE**
6/15/15

City	G.M.D.	L.D.	L.L.	Dimensions	Acreage	Return	Deed	Plat	Comp.	Used
				235x185	.95					
Subdivision					Block	Lot	Plat Bk.	Page		
							38	169		

Brief Legal Description

FD-1

Name On Return: <i>R-3</i>	MAP BLOCK PAR SUB OLD: 2126 003 D		
Name On Deed: <i>McLAUGHLIN</i>	NEW: 1506	139	

21-26		3D	
Map	Block	Parcel	

Property Address: <i>OFF MERRITT ROAD</i>	Property Acquired From:
---	-------------------------

Acquired By:	Deed <input type="checkbox"/> Will <input type="checkbox"/>	Approximate Date Acquired:	Recorded Yes <input type="checkbox"/> No <input type="checkbox"/>	D.B. <input type="checkbox"/> Pg. <input type="checkbox"/>	Size: (Dim. or Ac.)
--------------	---	----------------------------	---	--	---------------------

Bounded By:	N.	S.	E.	W.
-------------	----	----	----	----

Date	Grantor (From)	Grantee (To)	D.B.	Pg.	Type	W.D. Cons.
7-22-68	MERRITT, AILEEN C. JT	McLAUGHLIN, GEORGE L.	96	501	WD	—
9/21/01	McLAUGHLIN, GEORGE L.	McLAUGHLIN, GEORGE LOHR & ALLENA RAE	4863	280	WD	—0
12/31/04	McLAUGHLIN, GEORGE LOHR & ALLENA RAE	ALLEGIANCE-TYSON WOODS PROPERTIES, LLC	7597	360 355	QC WD	83.50

City	G.M.D.	L.D.	L.L.	Dimensions	Acreage				
					Return	Deed	Plat	Comp.	Used
	817	21	1117	199 X 210					

Subdivision	Block	Lot	Plat Book	Page

Brief Legal Description: *PT L.L. 1117 DIST. 21*

over for research

Released July 1981

to
Serial 96-501

from 104-208

Serial 109-385

It seems that Mrs. Longhorn
does still work

Property Acquired From:
Acct. No.

Photo	Call No
-------	---------

15N06		140
Map	Block	Parcel

Date	Grantor (From)	Grantee (To)	D.B.	Pg.	Type	W.D. Cons
5/19/04	MACDONALD, SCOTT A	GLOBAL HOMES, INC	7215	90	WD	2 TRACTS 722.40
3/4/05	GLOBAL HOMES, INC	CAPITAL DESIGN & CONSTRUCTION, INC	7846	498	WD	2 PARCELS 1,478.00

DELETE THIS PAGE
ALL DETAILS FOR COMMONS
3/31/05


City	G.M.D.	L.D.	L.L.	Dimensions	Acreage				
					Return	Deed	Plat	Comp.	Used
		21	1117	268 X 475					
Subdivision					Block	Lot	Plat Bk.	Page	
Brief Legal Description									



Property Acquired From:	MAP BLOCK PAR SUB OLD: 2126 003 B	2126		3B
Acct. No.	NEW: 1506	Map	Block	Parcel

Rec'd 6-8-77

Date	Grantor (From)	Grantee (To)	D.B.	Pg.	Type	W.D. Cons
1-86	HALL, JOHNNY ^{1/2 INT.}	HALL, MARY ^{1/2 INT.}	635	566	W	-0-
7-87	HALL, JOHNNY & MARY	BROOKVIEW PARK, LTD.	645	321	W	27 ^{RS} 251. ⁴⁰
3/89	BROOKVIEW PARK, LTD.	CUMMING, JAMES B.	790	27	W	27 ^{RS} 80. ⁸⁰
3/89	CUMMING, JAMES B.	SIR, ROBERT A.	790	25	QC	20. ⁸⁰
6/3/94	Sir, Robert A.	MacDonald, Scott A.	1850	243	WD	300 ⁰⁰
6/3/94	Sir, Robert A.	MacDonald, Scott A.	1850	261	QC	-0-
	City	G.M.D.	L.D.	L.L.	Dimensions	Acreage
			21	1117		Return Deed Plat Comp. Used
	Subdivision	Block	Lot	Plat Bk.	Page	
Brief Legal Description						



FD-1

Name On Return: *R-3 Acworth, GA*

2-44	
Photo	Call No.

21-26		3B
Map	Block	Parcel

Name On Deed: *WILLIAMS, MARSHALL IRMA JEAN*

Property Address: *OFF MERRITT ROAD*

Property Acquired From:

Acquired By:	Deed <input type="checkbox"/> Will <input type="checkbox"/>	Approximate Date Acquired:	Recorded Yes <input type="checkbox"/> No <input type="checkbox"/>	D.B. <input type="checkbox"/> Pg. <input type="checkbox"/>	Size: (Dim. or Ac.)
--------------	---	----------------------------	---	--	---------------------

Bounded By:	N.	S.	E.	W.
-------------	----	----	----	----

Date	Grantor (From)	Grantee (To)	D.B.	Pg.	Type	W.D. Cons.
11/14/66	<i>McLAUGHLIN, GEORGE L.</i>	<i>IRMA JEAN WILLIAMS, MARSHALL</i>	104	208	UD	4 ³⁰ / _{RTT}
11/80	<i>WILLIAMS, IRMA JEAN</i>	<i>GODFREY, JAMES B.</i>	295	910	W	30 ⁰⁰
1-82	<i>GODFREY, JAMES B.</i>	<i>HALL, JOHNNY</i>	635	562	W	20 ⁰⁰

REC 6-8-87

City	G.M.D.	L.D.	L.L.	Dimensions	Acreage				
	817	21	1117	225 X 475 X 210 X 475	Return	Deed	Plat	Comp.	Used
Subdivision					Block	Lot	Plat Book	Page	

Brief Legal Description: *PART LL 1117 DIST. 21*

(over)

11/5/78

(N) DB 109-265
ped on Road

Leslie L. McLaughlin to Williams

(N) DB 109-266 ped Merritt to Williams

(N) DB 109-332 - ped Joe Blood to McLaughlin

MAP BLOCK PAR SUB
 OLD: 2126 002
 NEW: 1506 141

2126 2
 Map Block Parcel

Date	Grantor (From)	Grantee (To)	D.B.	Pg.	Type	W.D. Cons
8/85	STEWART ROBERT	RED BARN MOBILE HOME PARK, INC.	795	481	W	100.00
2/28/97	RED BARN MOBILE HOME PARK, INC.	RED BARN COURT, INC.	2644	336	WD	1,850.00
5/10/02	RED BARN COURT, INC.	CA-1 LLC	5300	194 Q/C	LTD	2 PARCELS
10/19/04	CA-1, LLC	WADE GREEN ASSOCIATES, INC.	7515	33	QC	2 PARCELS
12/2/04	WADE GREEN ASSOCIATES, INC.	RED BARN GROUP, LLC	7568	420	WD	2,150.00
6/21/06	RED BARN GROUP, LLC	CAPITAL DESIGN HOMES, LLC	8974	230	WD	3,500.00
City			Acreage		Return Deed Plat Comp. Used	
Subdivision			Block Lot		Plat Bk. Page	
Brief Legal Description			ADJUSTED ACREAGE PER 2006 DEED 8974-230, 8/29/06			

REC-6-89

HIRE LAWYERS

ADJUSTED FOR HOUSE

3/21 1117 *10.98 AC

3 209

The first part of the document discusses the importance of maintaining accurate records of all transactions. It emphasizes that every entry should be supported by a valid receipt or invoice. This ensures transparency and allows for easy verification of the data.

Furthermore, it is noted that regular audits are essential to identify any discrepancies or errors in the accounting process. By conducting these audits frequently, potential issues can be resolved before they become significant problems.

In conclusion, the document stresses that a robust accounting system is the foundation of a successful business. It requires consistent attention and adherence to established principles and standards.

The second section of the document focuses on the role of technology in modern accounting. It highlights how software solutions have revolutionized the way financial data is collected, processed, and analyzed. These tools not only save time but also reduce the risk of human error.

However, it is also pointed out that while technology is a powerful asset, it cannot replace the expertise of a skilled accountant. The human element remains crucial for interpreting the data, making informed decisions, and providing strategic advice to management.

Therefore, the document advocates for a balanced approach that combines the best of both worlds: advanced technology supported by professional expertise.

The final part of the document addresses the challenges of financial reporting. It discusses the complexity of preparing financial statements that comply with various regulatory requirements. This process often involves a significant amount of data collection and analysis.

To overcome these challenges, the document suggests implementing strong internal controls and maintaining clear communication with stakeholders. It also recommends staying up-to-date with the latest accounting standards and regulations to ensure compliance.

Overall, the document provides a comprehensive overview of key accounting concepts and offers practical advice for managing financial affairs effectively.

Name On *P-3*
Return: *Acworth, GA*

2-44 *26*
Photo Call No.

FD-1
21-26 *2*
Map Block Parcel

Name On Deed: *STEWART, Mrs. F. F.*

Property Address: *5/8 UN-NAMED RD.*

Property Acquired From:

Acquired By: Deed Will Approximate Date Acquired: Recorded Yes No D.B. Pg. Size: (Dim. or Ac.)

Bounded By: N. S. E. W.

Date	Grantor (From)	Grantee (To)	D.B.	Pg.	Type	W.D. Cons.
<i>3/88</i>	<i>MANIS, KEN R. et ux</i>		<i>97</i>	<i>313</i>	<i>W.D</i>	<i>7.80 RT</i>
<i>7/80</i>	<i>STEWART, FERMAN E.</i>	<i>STEWART, Mrs. F. E.</i>	<i>288</i>	<i>548</i>	<i>Q/K</i>	<i>-</i>
<i>8-85</i>	<i>Stewart Mrs. F. E.</i>	<i>Stewart, Robert</i>	<i>474</i>	<i>675</i>	<i>W.D</i>	<i>500.00</i>

City	G.M.D.	L.D.	L.L.	Dimensions	Acreage <i>11.6</i>				
					Return	Deed	Plat	Comp.	Used
		<i>21</i>	<i>1117</i>		<i>-</i>	<i>11.6</i>	<i>-</i>	<i>72</i>	<i>11.6</i>

Subdivision	Block	Lot	Plat Book	Page
			<i>3</i>	<i>209</i>

Brief Legal Description: *11.6 Ac LL1117 LD21*

100

Property Acquired From:
Acct. No.

Photo	Call No
-------	---------

15ND6		142
Map	Block	Parcel

Date	Grantor (From)	Grantee (To)	D.B.	Pg.	Type	W.D. Cons
5/19/04	MACDONALD, SCOTT A.	GLOBAL HOMES, INC.	7215	90	WD	2 TRACTS 122.40
3/24/05	GLOBAL HOMES, INC.	CAPITAL DESIGN & CONSTRUCTION, INC.	7846	498	WD	2 PARCELS 1,428.00

ALL OF THIS PROPERTY IS USED FOR PAPER COMM 3/31/05

City	G.M.D.	L.D.	L.L.	Dimensions	Acreage				
					Return	Deed	Plat	Comp.	Used
		21	1117	280 X 626					
Subdivision					Block	Lot	Plat	Bk.	Page
Brief Legal Description									



Property Acquired From:	MAP BLOCK OLD: 2126	PAR SUB 003	21-26		3
Acct. No.:	NEW: 1506	F142	Map	Block	Parcel

REC'D 10-8-84

Date	Grantor (From)	Grantee (To)	D.B.	Pg.	Type	W.D. Cons
1-86	HALL, JOHNNY ^{1/2 Int.}	HALL, MARY ^{1/2 Int.}	635	564	W	-0-
7-87	HALL, JOHNNY & MARY	BROOKVIEW PARK, LTD.	645	321	W	2 TR'S 251.40
3/89	BROOKVIEW PARK, LTD	CUMMING, JAMES B	790	27	W	2 TR'S 80.80
3/89	CUMMING, JAMES B.	SIR, ROBERT A.	790	25	QC	80.80
6/3/94	Sir, Robert A.	MacDonald, Scott A.	1850	243	WD	300.00
6/3/94	Sir, Robert A.	MacDonald, Scott A.	1850	261	QC	-0-

City	G.M.D.	L.D.	L.L.	Dimensions	Acreage				
		21	1117	280x626	Return	Deed	Plat	Comp.	Used

Subdivision	Block	Lot	Plat Bk.	Page

Brief Legal Description



Name On: MERRITT, J. T.
 Return: ~~BT~~ ACKWORTH, GA.

<u>2-44</u>	<u>42</u>
Photo	Call No.

<u>21-26</u>		<u>3</u>
Map	Block	Parcel

Name On Deed: MCCRACKEN, HUGH F.

Property Address: 1/2 UNAMED RD.

Property Acquired From:

Acquired By: <u>Will</u>	Deed <u> </u>	Approximate Date Acquired:	Recorded Yes <u> </u> No <u> </u>	D.B. <u> </u> Pg. <u> </u>	Size: (Dim. or Ac.)
--------------------------	------------------	----------------------------	---	----------------------------------	---------------------

Bounded By:	N.	S.	E.	W.
-------------	----	----	----	----

Date	Grantor (From)	Grantee (To)	D.B.	Pg.	Type	W.D. Cons.
<u>6/25/65</u>	<u>MERRITT, J. T. et ux</u>	<u>BANK OF ACKWORTH</u>	<u>79</u>	<u>707</u>	<u>SD</u>	
<u>2/10/66</u>	<u>MERRITT, AILEEN C. & J. T.</u>	<u>MCCRACKEN, HUGH F.</u>	<u>83</u>	<u>28</u>	<u>WD</u>	<u>8⁸⁰/_{1RS}</u>

City	G.M.D.	L.D.	L.L.	Dimensions	Acreage				
					Return	Deed	Plat	Comp.	Used
	<u>8/7</u>	<u>21</u>	<u>1117</u>	<u>280 X 626</u>	<u>2</u>	<u>35.43</u>	<u>35.43</u>	<u>10.7</u>	<u>10.7</u>
Subdivision					Block	Lot	Plat Book	Page	
					<u>PART 3</u>		<u>3</u>	<u>209</u>	

Brief Legal Description: 10 AC LL1117 LD 21

J. T. Murrill

Wilson G. Murrill

83-156

83-261

82-135

RED

3-4-66

83/361

Name On Return: *R-3 Acworth, GA*

Name On Deed: *MARSHBURN, ROGER*

Photo	Call No.

FD-1

<i>21-26</i>		<i>3</i>
Map	Block	Parcel

Property Address: *S/S UNAMED RD.*

Property Acquired From:

Acquired By: Deed Will Approximate Date Acquired: Recorded Yes No D.B. Pg. Size: (Dim. or Ac.)


Bounded By: N. S. E. W.

Date	Grantor (From)	Grantee (To)	D.B.	Pg.	Type	W.D.Cons.
<i>3-11-68</i>	<i>McCRACKEN, HUGH F.</i>		<i>94</i>	<i>525</i>	<i>w/d</i>	<i>-</i>
<i>3/81</i>	<i>MARSHBURN, ROGER</i>	<i>J & J ENTERPRISES</i>	<i>301</i>	<i>639</i>	<i>w</i>	<i>53⁸⁰</i>
<i>1-86</i>	<i>GODFREY, JAMES B.</i>	<i>HALL, JOHNNY</i>	<i>635</i>	<i>560</i>	<i>w</i>	<i>10⁰⁰</i>

REC
6-87

City	G.M.D.	L.D.	L.L.	Dimensions	Acreage				
					Return	Deed	Plat	Comp.	Used
	<i>817</i>	<i>21</i>	<i>1117</i>	<i>280 X 626</i>					
Subdivision					Block	Lot	Plat Book	Page	

Brief Legal Description:



Property
Acquired From:
Acct. No.

Photo Call No

15ND6 143
Map Block Parcel

Date	Grantor (From)	Grantee (To)	D.B.	Pg.	Type	W.D. Cons
12/2/04	WADE GREEN ROAD ASSOCIATES, INC	RED BARN GROUP, LLC	7568	420	LSD	2 PARCELS 2,150.00
6/21/06	RED BARN GROUP, LLC	CAPITAL DESIGN HOMES, LLC	8974	230	LSD	2 TRACTS 3,500.00

*DELETE THIS PARCEL
ALL OF THIS PARCEL
USED FOR WILSHIRE COMMUNITY
NEW HOUSE # 2
3/14/07*

City	G.M.D.	L.D.	L.L.	Dimensions	Acreage					
				210X210	1 AC	Return	Deed	Plat	Comp.	Used
Subdivision		21	1116							
					Block	Lot	Plat Bk.	Page		
Brief Legal Description										



Property Acquired From:	MAP BLOCK PAR SUB OLD: 2126	001 J	21-26		1J
Acct. No.	NEW: 1506	Plat No	Map	Block	Parcel

Date	Grantor (From)	Grantee (To)	D.B.	Pg.	Type	W.D.Cons
9/90	BYRD, DAVID CHESTER H. ESTATE	INEZ K. FREE, CHESTER H.	904	24	W	-0-
4/5/96	FREE, INEZ	BYRD DAVID R.	2500	8	W/D	-0-
10/11/96	BYRD, DAVID R.	RED BARN MOBILE HOME PARK, INC.	2523	118	W/D	30.00
2/28/97	RED BARN MOBILE HOME PARK, INC.	RED BARN COURT, INC.	2642	310	W/D	30.00
5/10/02	RED BARN COURT, INC.	CA-1 LLC.	5300 5300	174 PL 192	L/D W/D	2 PARCELS 740.00
10/19/04	CA-1, LLC.	WADE GREEN ASSOCIATES, INC.	7515	33 30	QC W/D	2 PARCELS -0-
City		G.M.D.	L.D.	L.L.	Dimensions	Acreage
			21	1116	210 X 210'	
Subdivision			Block	Lot	Plat Bk.	Page
Brief Legal Description						



Name On Return:

Photo	Call No.

21-26		15
Map	Block	Parcel

Name On Deed:

Property Address:

Property Acquired From:

Acquired By:	Deed <input type="checkbox"/> Will <input type="checkbox"/>	Approximate Date Acquired:	Recorded Yes <input type="checkbox"/> No <input type="checkbox"/>	D.B. <input type="checkbox"/> Pg. <input type="checkbox"/>	Size: (Dim. or Ac.)
--------------	---	----------------------------	---	--	---------------------


Bounded By:	N.	S.	E.	W.
-------------	----	----	----	----

Date	Grantor (From)	Grantee (To)	D.B.	Pg.	Type	W.D.Cons.
6/81	FREE, C. H.	BYRD, DAVID	312	57	W	-0-
1/82	BYRD, DAVID	NEWBY, SANDRA J.	316	258	W	-0-
10/82	NEWBY, SANDRA J.	BYRD, DAVID	335	420	W	-0-

City	G.M.D.	L.D.	L.L.	Dimensions	Acreage				
					Return	Deed	Plat	Comp.	Used
		21	1116			1			1

Subdivision	Block	Lot	Plat Book	Page

Brief Legal Description:



Name On Return:	OLD: 2126	MAP BLOCK PAR SUB			
Name On Deed:	NEW: 1506	001	K		
		144	Call No	21-26	1K
				Map	Block Parcel

Property Address:	Property Acquired From:				
Acquired By:	Deed Will	Approximate Date Acquired:	Recorded No.	D.B. Pg.	Size: (Dim. or Ac.)
Bounded By:	N.	E.	W.		

Date	Grantor (From)	Grantee (To)	D.B.	Pg.	Type	W.D. Cons.
6/81	FREE, K. P.	BYRD, DEARAH	312	59	W	-0-
8/84	FREE, DEARAH	FREE, C. H.	431	268	W	1 ¹⁰

City		G.M.D.	L.D.	L.L.	Dimensions	Acreage				
TAX ASSESSOR			21	1116		Return	Deed	Plat	Comp.	Used
Subdivision						Block	Lot	Plat Book	Page	

Brief Legal Description:

COMBINE
DELETE PER OWNER
REQUEST
3/19/11

BROUGHT IN



Property Acquired From:
Acct. No.

Photo	Call No


15 N 06		145
Map	Block	Parcel

Date	Grantor (From)	Grantee (To)	D.B.	Pg.	Type	W.D. Cons
10/28/98	STOVER, DEBRA J.	J. P. I. HOLDINGS, INC.	3349	29	W/D	40.00
City	G.M.D.	L.D.	L.L.	Dimensions	Acreage	
		21	1116	200 X 300	1.38 AC	
					Return	Deed
					Plat	Comp.
					Used	
	Subdivision	Block	Lot	Plat Bk.	Page	
Brief Legal Description						
X ADJUSTED ACREAGE PER 1998 DEED 3349-29, 2/8/99						

Name On Return:		MAP BLOCK PAR SUB OLD: 2126	001	C	21-26		IC
Name On Deed:		NEW: 1506	145 th	Call No.	Map	Block	Parcel
Property Address:				Property Acquired From:			
Acquired By:	Deed _____ Will _____	Approximate Date Acquired:	Recorded Yes _____ No _____	D.B. _____ Pg. _____	Size: (Dim. or Ac.)		
Bounded By:	N.	S.	E.	W.			

Date	Grantor (From)			Grantee (To)		D.B.	Pg.	Type	W.D.Cons.	
2-28-77	FREE, C.H.			Newby, Jerry W. & Sandra J.		215 212	77 492	W	—	
6-86	NEWBY, SANDRA J.			STOVER, DEBRA J.		636	320	W	—	
City		G.M.D.	L.D.	L.L.	Dimensions	Acreage				
			21	1116		Return	Deed	Plat	Comp.	Used
							1 ac. ±			
Subdivision						Block	Lot	Plat Book	Page	
Brief Legal Description:										

REC
6-28-87



Property Acquired From:
Acct. No.

Photo	Call No
-------	---------

15N06		146
Map	Block	Parcel

Date	Grantor (From)	Grantee (To)	D.B.	Pg.	Type	W.D. Cons	
9/3/98	ESTATE FREE, CHESTER H.	FREE, INEZ K.	3275	184	DOA	-0-	
9/3/98	ESTATE FREE, INEZ K.	DANIELL, SANDRA JEAN N. LANDERS, WILMA B. &	3275	188	DOA	-0-	
9/3/98	DANIELL, SANDRA JEAN NEWBY LANDERS, WILMA B. (ESTATES)	MYRTLE JANICE STEWART, BRIAN A. &	3275	192	WD	375. ⁰⁰	
12/18/98	CHEROKEE COUNTY	" " "	3426	257	QC	FOR. 41 AC R/W -0-	
4/19/00	MYRTLE JANICE & STEWART, BRIAN A.	COLUMBIA AT BELLS FERRY PARTNERS, L.P.	4105	84 90	LAD W/D QC	1,200. ⁰⁰	
City		G.M.D.	L.D.	L.L.	Dimensions	Acreage 20 AC, 20.4 AC	
			21	1116	*20.28 AC	Return	Deed
Subdivision		Block		Lot	Plat Bk.	Page	
Brief Legal Description at 198-00 block 3275/184							
*ADJUSTED ACREAGE PER 2000 DEEDS 4105-84 & 90, 7/31/00							



Name-On Free, C.H. MAP BLOCK PAR SUB
 Acworth, Ga OLD: 2126 001
 Name On Deed: NEW: 1506 146

21-26		
Map	Block	Parcel

Property Address: *01 5200* Acquired From:

Acquired Deed _____ Approximate Recorded
 By: Will _____ Date Acquired: Yes _____ No _____ D.B. _____ Pg. _____ Size: _____
 (Dfm. or Ad.)

Bounded By: N. S. E. W.


Date	Grantor (From)	Grantee (To)	D.B.	Pg.	Type	W.D.	Cons.
12/15/34	FREE, A. J.		44	460	WD		
7/31/67	BIRD W & E		94	364	WD		

City	G.M.D.	L.D.	L.L.	Dimensions	Return	Deed	Plat	Comp.	Used
		1157	1117	58.94 60 ± 55.6	61				
out		1111	1118	58.94 60 ± 55.6	65			63	63.5

Subdivision	Block	Lot	Plat Book	Page
1125, 1126 516 AC				
20 AC				
37.1 AC				

Brief Legal Description: *65.5 66 1116 1045 1021*
 * PARCEL 144 COMBINED PER OWNER & TAX ASSESSORS OFFICE & PER PLATS BROUGHT INTO OFFICE 3/19/97

FIELD INFO ALSO

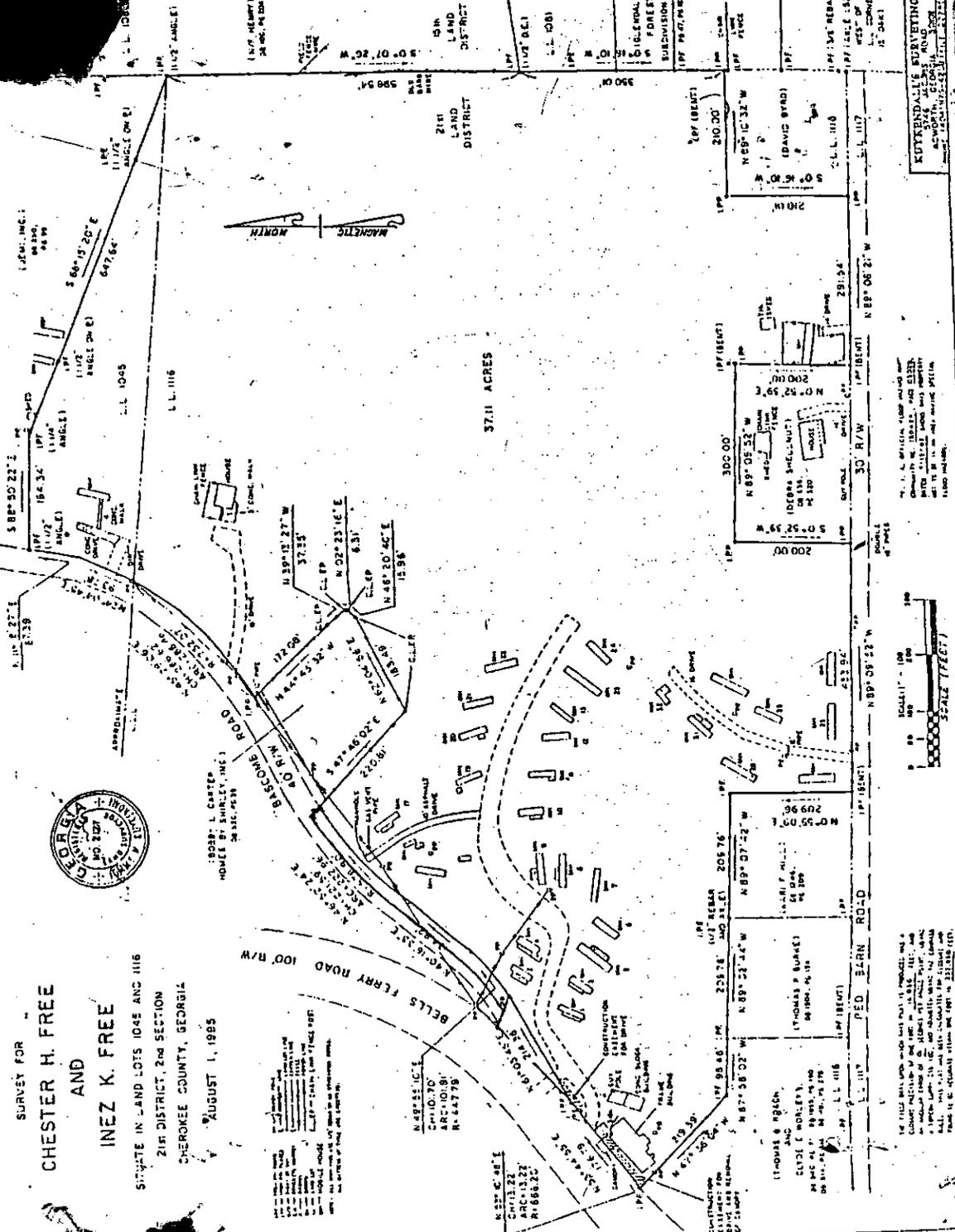
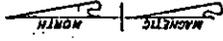


SURVEY FOR
CHESTER H. FREE
 AND
INEZ K. FREE

SITuate IN LAND LOTS 1045 AND 1116
 21st DISTRICT, 2nd SECTION
 CHEROKEE COUNTY, GEORGIA

AUGUST 1, 1985


BY: **ROBERT L. CARTER**
 HOME OF SHIRLEY, INC.
 2400 W. 10th St.
 WOODBRIDGE, GA 30188




REC-12-2198-AU
 CLERK, SUPERIOR COURT OF CHEROKEE COUNTY

KUTNERVILLE SURVEYING
 1000 W. 10th St.
 WOODBRIDGE, GEORGIA 30188
 TEL: 706-947-1234

PLAT OF SURVEY FOR LAND LOTS 1045 AND 1116
 21st DISTRICT, 2nd SECTION
 CHEROKEE COUNTY, GEORGIA
 MADE BY ROBERT L. CARTER
 11/10/85





Property Acquired From:
Asct. No. 146

Photo	Call No
-------	---------

15-6		146A
Map	Block	Parcel

Date	Grantor (From)	Grantee (To)	D.B.	Pg.	Type	W.D. Cons
4/10/95	FREE, C. H.	EMERALD DEVELOPMENT CORP.	4016 2062	23 97	W/D	90. ⁰⁰
2/11/00	EMERALD DEVELOPMENT CORP.	DURHAM, DONNIE R.	4016	24	W/D	100. ⁰⁰
10/9/01	DURHAM, DONNIE R.	LANGLEY, SHEILA L.	4836	322	QC	-0-
11/9/06	LANGLEY, SHEILA L.	BELLS FERRY RENTAL, LLC	9227	201	QC	-0-

City	G.M.D.	L.D.	L.L.	Dimensions	Acreage				
					Return	Deed	Plat	Comp.	Used
		21	116			1.19			1.19

Subdivision	Block	Lot	Plat Bk.	Page

Brief Legal Description

Property Acquired From:
Asst. No. 146

Photo	Call No
-------	---------

15-10		146B
Map	Block	Parcel

REC
5-4-95

Date	Grantor (From)	Grantee (To)	D.B.	Pg.	Type	W.D. Cons
4/6/92	FREE, C. H. & IRENE	TRACI LYNN BIRD, PHILLIP E.	2075	220	WD	-0-
5-8-06	Byrd, Phillip E. & Tracy Lynn	Landers, Charles	9781	408	WD	150.00

DELETE & Amend
WITH 15 N 06 F-49 P
TAX 11/2/09
Request

City	G.W.D.	L.D.	L.L.	Dimensions	Acreage				
					Return	Deed	Plat	Comp.	Used
			1410					1.75	1.75
Subdivision					Block	Lot	Plat Bk.	Page	

Brief Legal Description



Property Acquired From:
Acct. No. 1410

Photo	Call No
-------	---------

15-60		146C
Map	Block	Parcel

Date	Grantor (From)	Grantee (To)	D.B.	Pg.	Type	W.D. Cons					
8/25/95	FREE, C.H. & INER	WORLEY, CLYDE E. & BOACH, THOMAS A. SR	2105	257 256	w/d	11.00					
<p>DELETE & COMP WITH 153 PER FAX IN REQUEST GADDIS OFFICE 4/24/96</p>											
City		G.M.P.	L.D.	L.L.	Dimensions		Acreage				
RICKY							Return	Deed	Plat	Comp.	Used
ASSESSORS			21	1116				.63			.63
Subdivision						Block	Lot	Plat	Bk.	Page	
Brief legal Description											




Property
 Acquired From:
 Aest. No. 146

Photo
 Call No

15-6
 Map Block Parcel
 146D

Date	Grantor (From)	Grantee (To)	D.B.	Pg.	Type	W.D. Cons
9/3/98	ESTATE LANDERS, WILMA B.	DANIELL, SANDRA JEAN N.	3275	203	DC	-0-
8/4/99	DANIELL, SANDRA JEAN N.	ELLEN S. BERNSTEIN ARNOLD SHIRLEY G. BERNSTEIN, JERRY W.	3773	46	LTP W/D	62.50
2/27/01	JERRY W. BERNSTEIN, ARNOLD ELLEN S.	DOMINION/BELLS FERRY, LLC	4484	497	LTD W/D	586.50
2/27/01	BERNSTEIN, SHIRLEY G.	" " " "	4485	1	LTD W/D	195.50

City	G.M. or L.D.	L.L.	Dimensions	Acreage				
				Return	Deed	Plat	Comp.	Used
PARCEL GRANTHAM	11/22/02	21	1045 1116		17.11±			17.11±
Subdivision				Block	Lot	Plat Bk.	Page	
Brief Legal Description								



Property Acquired From:
Acct. No.

Photo	Call No
-------	---------

15N04e		147
Map	Block	Parcel

Date	Grantor (From)	Grantee (To)	D.B.	Pg.	Type	W.D. Cons
6/30/02						
6/30/02	CHEROKEE SELF STORAGE, INC	COLBERT INVESTMENTS, INC	5504	367	W/D	100. ⁰⁰
10/25/05	COLBERT INVESTMENTS, INC	COLBERT, JOSEPH III	8336	378	W/D	500. ⁰⁰

City	G.M.D.	L.D.	L.L.	Dimensions	Acreage 1 AC ±				
		21	1116		Return	Deed	Plat	Comp.	Used

Subdivision	Block	Lot	Plat Bk.	Page

Brief Legal Description



Name On Return:	MAP OLD: 2126	BLOCK	PAR 001	SUB F.	21-26		1F
Name On Deed:	NEW: 1506		Photo 147	Call No.	Map	Block	Parcel
Property Address:	Property Acquired From:						
Acquired By:	Deed _____ Will _____	Approximate Date Acquired:	Recorded Yes _____ No _____	D.B. _____ Pg. _____	Size: (Dim. or Ac.)		
Bounded By:	N.	S.	E.	W.			

Date	Grantor (From)	Grantee (To)	D.B.	Pg.	Type	W.D.Cons.
1-31-86 5/81	FREE, C.H.	CARTER, Bobby L.	520 303	39 855	corr w/9 20	0-00 8-00
8-85	Carter, Bobby L.	Homes by Shirley, Inc	478	359	WD	1.00

City	G.M.D.	L.D.	L.L.	Dimensions	Acreage				
Subdivision					Block	Lot	Plat Book	Page	
		21	1116						
						955			96

Brief Legal Description:

1954

1955

1956

1957

1958

1959

1960

1961

1962

1963

1964

1965


Property	MAP	BLOCK	PAR	SUB			
Acquired From: 21-26	OLD: 2126		001	M			1M
Acct. No.	NEW: 1506		Plat 48	Call No	Map	Block	Parcel

Date	Grantor (From)	Grantee (To)	D.B.	Pg.	Type	W.D.Cons
7-85	C.H. & Free, Inez K.	Ensley, Robert F.	468	97	WD	125:00

City	G.M.D.	L.D.	L.L.	Dimensions	Acreage 2.66±			
		21	1116		Return	Deed	Plat	Comp. Used

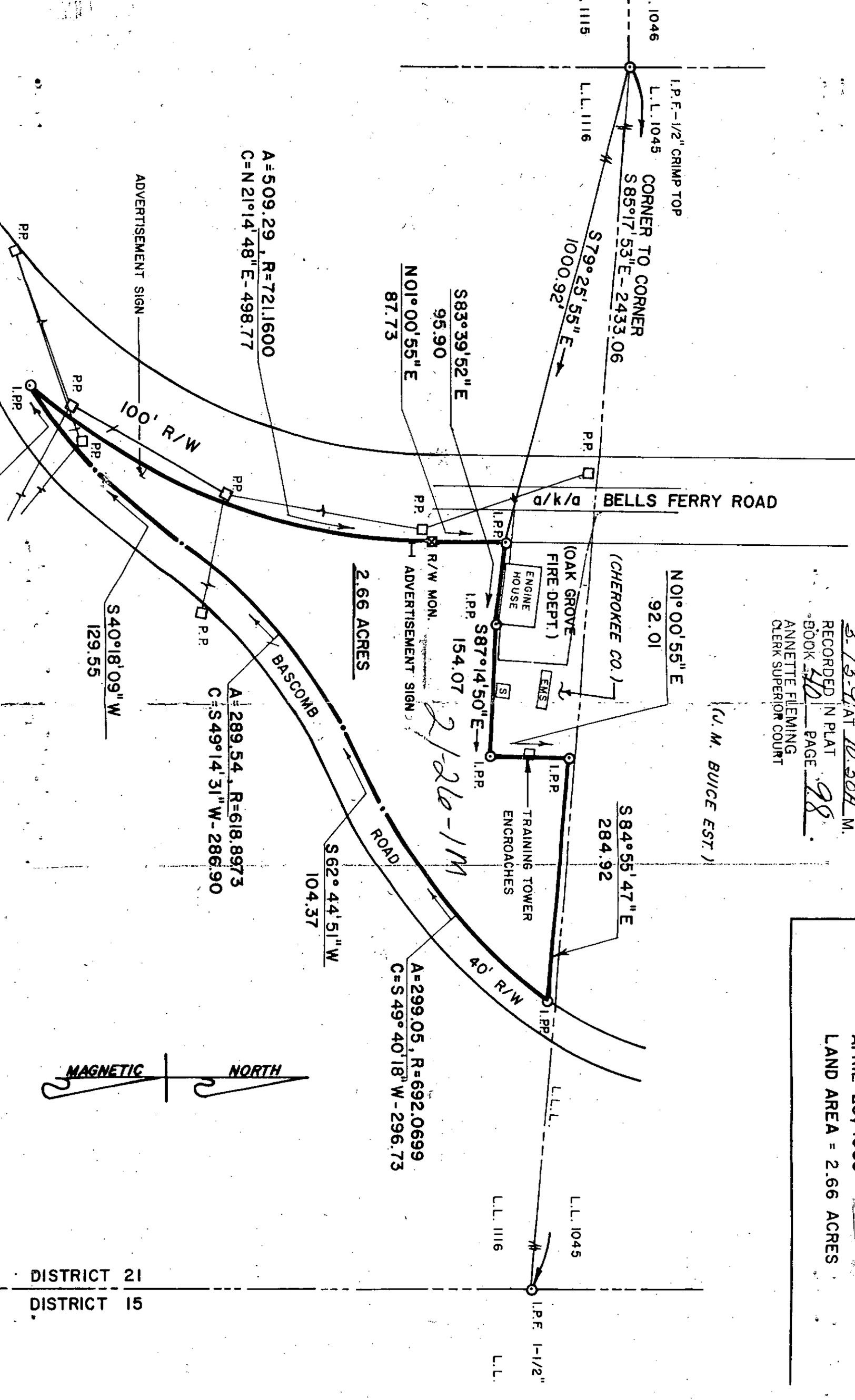
Subdivision	Block	Lot	Plat Bk.	Page

Brief Legal Description




RECORDED IN PLAT BOOK 40 PAGE 98
 ANNETTE FLEMING
 CLERK SUPERIOR COURT

LAND AREA = 2.66 ACRES



DISTRICT 21
 DISTRICT 15



Name On Return:	MAP OLD: 2126	BLOCK	PAR 001	SUB B	21-26		1B
Name On Deed:	NEW: 1506		Photo 149	Call No.	Map	Block	Parcel
Property Address:	Property		Acquired From:				
Acquired By:	Deed _____ Will _____	Approximate Date Acquired:	Recorded Yes _____ No _____	D.B. _____ Pg. _____	Size: (Dim. or Ac.)		
Bounded By:	N.	S.	E.	W.			

Date	Grantor (From)	Grantee (To)	D.B.	Pg.	Type	W.D. Cons.
5/25	C. H. & FREE, TNEZ	(FIRE DEPT) CHEROKEE COUNTY	-	-	wd	-

City	G.M.D.	L.D.	L.L.	Dimensions	Acreage				
					Return	Deed	Plat	Comp.	Used
		21 15	1116	166 x 250					
Subdivision					Block	Lot	Plat Book	Page	

Brief Legal Description:



WARRANTY DEED

STATE OF GEORGIA, CHEROKEE COUNTY

THIS INDENTURE, Made this 2nd day of May in the year of our Lord One Thousand Nine Hundred and Seventy-Five between C. H. Free and Inez K. Free

of the State of Georgia and County of Cherokee of the first part, and Cherokee County, Georgia

of the State of Georgia and County of Cherokee of the second part:

WITNESSETH, That the said parties of the first part, for and in consideration of the sum of Ten Dollars and Other Valuable Considerations... granted, bargained, sold and conveyed, and by these presents do grant, bargain, sell and convey unto the said party of the second part its heirs and assigns, all that tract or parcel of land lying and being in the 21st District and 2nd Section of Cherokee County, Georgia and being a portion of Land Lot No. 1116 and being more particularly described as follows:

BEGINNING at a point formed by the intersection of the easterly right of way of Bells Ferry Road, State Route 205, with the original East and West land lot line North of Land Lot No. 1116; thence along said land lot line South 89 degrees 00 minutes East a distance of 250 feet to a point; thence South 100 feet to a point; thence a westerly direction a distance of 250 feet to a point located on the easterly right of way of Bells Ferry Road, State Route 205; thence a northerly direction along said right of way a distance of 100 feet, more or less, to the point of beginning.

This property is bounded on the North by property of J. M. Buice, on the East and South by other lands of C. H. Free and Inez K. Free, and on the West by Bells Ferry Road, State Route 205.

TO HAVE AND TO HOLD, The said bargained premises, together with all and singular the rights, members and appurtenances thereof, to the same being, belonging or in anywise appertaining to the only proper use, benefit and behoof of Cherokee County, Georgia the said party of the second part, its heirs and assigns forever in Fee Simple.

And the said parties of the first part, for their heirs, executors and administrators, will warrant and forever defend the right and title to the above described property unto the said party of the second part its heirs and assigns, against the claims of all persons whomsoever.

IN WITNESS WHEREOF the said parties of the first part have hereunto set their hands and affixed their seals the day and year first above written.

Signed, sealed and delivered in presence of:

Sharon Adams, Thomas H. Kersch (Notary Public), C. H. Free, Inez K. Free (Seal)



Property Acquired From: -
Acct. No.

Photo	Call No
-------	---------


15-6		150
Map	Block	Parcel

Date	Grantor (From)	Grantee (To)	D.B.	Pg.	Type	W.D. Cons
6/20/97	KARI F & HILL, ERIC J	KERI, JOZSEF	2751	277	W/D	74.20
7/28/06	KERI, JOSEF	NAGY, STEVEN	9055	36	W/D	116.00

City	G.M.D.	L.D.	L.L.	Dimensions	Acreage	1.0 AC
		15	1116		Return	Deed
					Plat	Comp.
						Used

Subdivision	Block	Lot	Plat Bk.	Page

Brief Legal Description



DB/4/12/90 recorded 4/12/90

MAP	BLOCK	PAR	SUB
OLD: 2126	001	E	
NEW: 1506	150%	Cell No.	

Name On Return:	OLD: 2126
Name On Deed:	NEW: 1506

21-26		1E
Map	Block	Parcel

Property Address:	Property Acquired From:				
Acquired By:	Deed Will	Approximate Date Acquired:	Recorded Yes No	D.B. Pg.	Size: (Dim. or Ac.)
Bounded By:	N.	S.	E.	W.	

Date	Grantor (From)	Grantee (To)	D.B.	Pg.	Type	W.D. Cons.
12/79	C.H. & FREE, INEZ K.	LANDERS, KENNETH W.	284	764	W	-0-
2/90	LANDERS, KENNETH W.	HILL, ERIC J.	854	434	W	50 ⁰⁰
7/16/92	HILL, ERIC J.	HILL, KARI F.	1246	209	W	-0-

City	G.M.D.	L.D.	L.L.	Dimensions	Acreage 1.01 AC				
		15	1116		Return	Deed	Plat	Comp.	Used

Subdivision	Block	Lot	Plat Book	Page

Brief Legal Description: *SEE DC 854-432



Property Acquired From:
Acct. No.

Photo	Call No
-------	---------

15-6		151
Map	Block	Parcel

Date	Grantor (From)	Grantee (To)	D.B.	Pg.	Type	W.D.Cons
4/29/97	ESTATE FREE, CHESTER H	BURKE, THOMAS P.	2727	74	QC	-0-
4/29/97	BURKE, THOMAS P.	VICKI L. NIX, RICHARD A. &	2727	79 77	W/D QC	98. ⁰⁰ -8-

City	G.M.D.	L.D.	L.L.	Dimensions	Acreage				
					Return	Deed	Plat	Comp.	Used
		21	1116						1+


Subdivision	Block	Lot	Plat Bk.	Page
			DB 2727	81

Brief Legal Description



Name On Return:	MAP: 2126	BLOCK: 001	PAR: 151	SUB: D	21-26	1D
Name On Deed:	NEW: 1506	Photo: 151	Call No.	Map	Block	Parcel
Property Address:	Property Acquired From:					
Acquired By:	Deed <input type="checkbox"/> Will <input type="checkbox"/>	Approximate Date Acquired:	Recorded Yes <input type="checkbox"/> No <input type="checkbox"/>	D.B. <input type="checkbox"/> Pg. <input type="checkbox"/>	Size: (Dim. or Ac.)	
Bounded By:	N.	S.	E.	W.		

Date	Grantor (From)	Grantee (To)	D.B.	Pg.	Type	W.D.Cons.
3/79	FREE, C. H.	LANDERS, DONNA P. Winters, Donna E.	268	703	W	-0-
5/28/93	WINTERS, DONNA	BURKE THOMAS P.	1504	174	W/D	80.50
	City	G.M.D.	L.D.	L.L.	Dimensions	Acreage
			21	1116		Return Deed Plat Comp Used
						2.01 1 ±
	Subdivision	Block	Lot	Plat Book	Page	
Brief Legal Description:						



Property Acquired From: 212
 Acct. No.


MAP BLOCK PAR SUB
 OLD: 2126 001 IN
 NEW: 1506 152 511

2126		1N
Map	Block	Parcel

Date	Grantor (From)	Grantee (To)	D.B.	Pg.	Type	W.D. Cons
3-6-86	Free, C. H.	Worley, Clyde E. Rogers, Thomas A.	514	316	W/D	4.49
<p>COMBIN DELETE WITH 21-26-1A PER B.O.A. OFFICE 7-15-93</p>						

City	G.M.D.	L.D.	L.L.	Dimensions	Acreage				
		21	1m6		Return	Deed	Plat	Comp.	Used
Subdivision					Block	Lot	Plat Bk.	Page	
							28	26	

Brief Legal Description



Property Acquired From:
Acct. No.

Photo	Call No
-------	---------

15N06		153
Map	Block	Parcel

Date	Grantor (From)	Grantee (To)	D.B.	Pg.	Type	W.D. Cons
		50% INT. WORLEY, CLYDE E				
12/20/02	25% INT. ROACH, THOMAS A. SR	25% INT. ROACH, MARY LOUISE	5776	275	W/D	+ TRACTS - 0 -
12/20/02	MARY LOUISE ROACH, THOMAS A. SR.	50% INT. ROACH INVESTMENTS, LLLP	5776	285	W/D	+ TRACTS - 0 -
12/29/05	ESTATE WORLEY, CLYDE E.	WORLEY 50% INVESTMENTS, LLLP INT.	8469	468	EX'S DEED	- 0 -

City	G.M.D.	L.D.	L.L.	Dimensions	Acreage 2.74 AC				
		21	1116 1117		Return	Deed	Plat	Comp.	Used
Subdivision					Block	Lot	Plat Bk.	Page	

Brief Legal Description



Name On Return: <i>R-3</i>	MAP OLD: 2126	BLOCK 001	PAR A	SUB	<i>FD-1</i>		
Name On Deed: <i>BROOKS</i>	NEW: 1506	153		21-26		1A	
Property Address: <i>E/S SR 205</i>				Property Acquired From:			
Acquired By:	Deed Will	Approximate Date Acquired:	Recorded Yes No	D.B. Pg.	Size: (Dim. or Ac.)		
Bounded By:	N.	S.	E.		W.		

Date	Grantor (From)	Grantee (To)	D.B.	Pg.	Type	W.D.Cons.	
9-1-65	<i>CARLISLE, Mrs. GRACE</i>		81	134	<i>w/o</i>	<i>10.45/RS</i>	
10-85	<i>BROOKS, Richard M.</i>	<i>WORLEY, Clyde E.</i>	491	278	<i>WD</i>	135.00	
9/91	<i>WORLEY, CLYDE E.</i>	<i>ROACH, THOMAS A.</i>	1055	190	<i>less W</i>	-0-	
	City	G.M.D.	L.D.	L.L.	Dimensions	3.27 AC Acreage	
		817	21	1116	<i>*2.11 AC</i>	<i>*2.74 AC</i>	
					<i>2.63 AC</i>		
	Subdivision	1117			Block	Lot	Plat Book
							Page

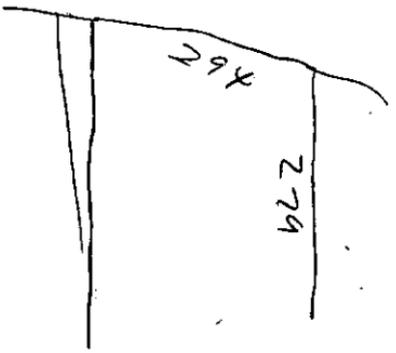
Brief Legal Description: ** FOR 93 TAX .072 AC ± USED FOR R/W PER DEED 1384/173*

** PARCELS 2126-1L EIN COMBINED PER OWNER E.B. O.A. OFFICE REQUEST 7-15-93*

** CORRECTED ACREAGE PER PLAT IN OFFICE ON 8/5/93 * PARCEL 1416C COMBINED PER RICKY GARDIS*

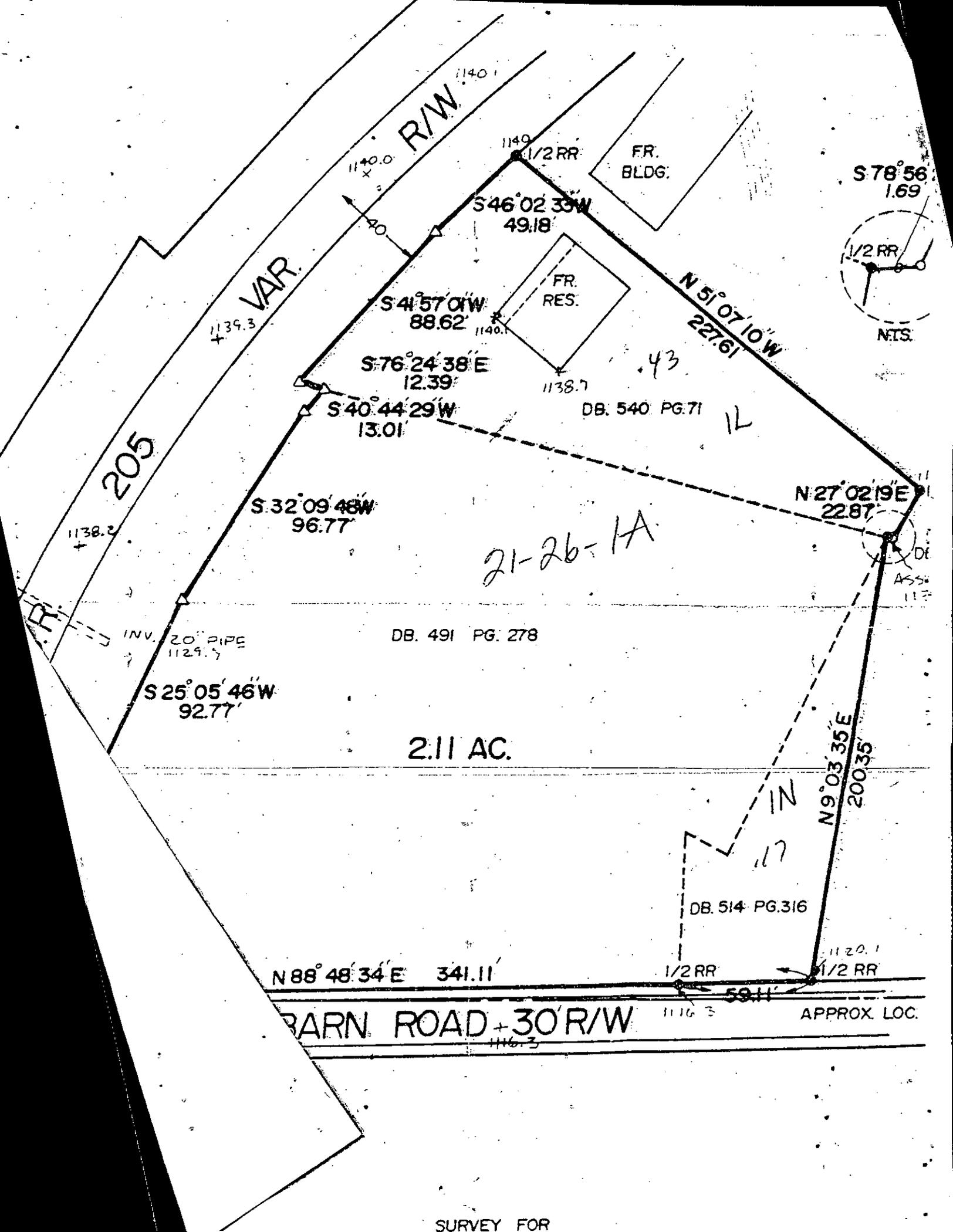
IN TAX ASSESSORS OFFICE REQUEST. 4/24/96 SEE OVER FOR OTHER NOTES

SEE 1998 RD & BOUNDARY LINE AGREEMENT DEED
1970-199, NO DESCRIPTIONS, MENTIONS PROPERTIES BEYOND
DOTTED BELLS FEES, RD & EAST EDGE OF SIDEWALK, NO CHANGE IN
AVERAGE MADE 1/29/99

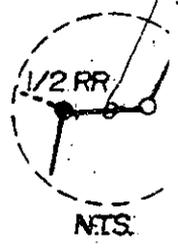


294 @ Aborn

S 74° E	279
S 38° W	156
N 74° W	21
S 90° W	67.5
S 89° W	282 @ RD



S 78° 56' 1.69"



R/W

VAR.

FR. BLDG.

FR. RES.


205

21-26-1A

2.11 AC.

BARN ROAD + 30' R/W

SURVEY FOR



Name On Return: OLD: 2126		MAP	BLOCK	PAR	SUB
Name On Deed: NEW: 1506		154 th		2nd No	
		21-26		12	
		Map	Block	Parcel	

Property Address:	Property Acquired From:				
Acquired By:	Deed Will	Approximate Date Acquired:	Recorded Yes No	D.B. Pg.	Size: (Dim. or Ac.)
Bounded By:	N.	E.	W.		

Date	Grantor (From)	Grantee (To)	D.B.	Pg.	Type	W.D.Cons.
10/82	FRANK C. W.	BYRD, PHILLIP E.	335	422	W	-0-
12/83	BYRD, PHILLIP E.	STOVER, DEBRA J.	397	612	W	1 ⁰⁰
6-19-86	Stover, Debra J.	Roach, Thomas A. Worley, Clyde E.	540	71	WO	55 ⁰⁰

City	G.M.D.	L.D.	L.L.	Dimensions	Acreage				
		21	1116		Return	Deed	Plat	Comp.	Used
						.43			.43
Subdivision					Block	Lot	Plat Book	Page	

Brief Legal Description:

Rec. 5-14-84


OFFICE

DELETED

21-26

D.P.

REQUEST



Property Acquired From:
Aqct. No.

Photo	Call No
-------	---------

15N06		155
Map	Block	Parcel

Date	Grantor (From)	Grantee (To)	D.B.	Pg.	Type	W.D. Cons
9/16/04	DANIELL, SANDRA JEAN N.	LANDERS, CHARLES E.	7692 1378	461 264	CORRECTIVE WD	60.00

DELETE & COMBINE
 WITH 15N06 F-49
 TAX ASSESSOR
 RELEV 1/27/05

City	G.M.P.	L.D.	L.L.	Dimensions	Acreage 3.30 AC				
			1116		Return	Deed	Plat	Comp.	Used
Subdivision					Block	Lot	Plat Bk.	Page	
							19	113	
Brief Legal Description									



Name On Return:		MAP	BLOCK	PAR	SUB		
Name On Deed:		OLD: 2126		001	G		
		NEW: 1506		1550	Coil No	21-26	16
Property Address:				Property Acquired From:		Map	Block
Acquired By:	Deed Will	Approximate Date Acquired:	Recorded Yes No	D.B.	Pg.	Size: (Dim. or Ac.)	
Bounded By:	N.	S.	E.	W.			

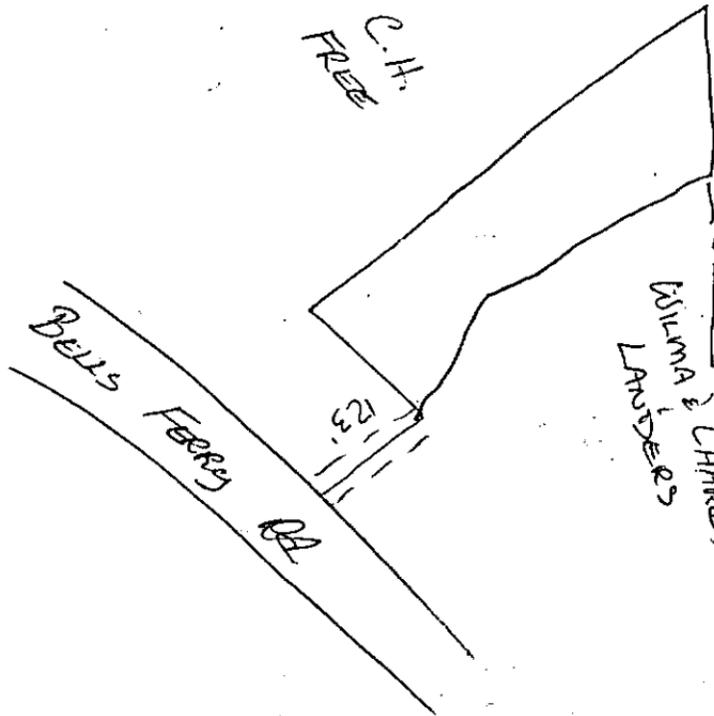
Date	Grantor (From)	Grantee (To)	D.B.	Pg.	Type	W.D.	Cons.
6/81	FREE, C. H.	BYRD, PHILLIP E.	312	55	W	-	0-
10/82	BYRD, PHILLIP E.	FREE, C. H.	335	421	W	-	0-
2/19/99	ESTATES FREE, C. H. & INEZ K.	LANDERS, CHARLES E. & DANIEL, SANDRA JEAN N.	3518	204	EX'S DEED	-	0-
	City	G.M.D.	L.D.	L.L.	Dimensions	*3.3 AC Acreage	
			21	1116		Return	Deed
						Plat	Comp.
						Used	Lot
	Subdivision		Block	Lot	Plat Book	Page	
					19	113	
Brief Legal Description: *PART OF PARCEL 146 ADDED TO THIS PARCEL PER PLATS BROUGHT INTO OFFICE 3/19/97							

C.H.
FREE

WILMA & CHARLES
LANDERS

BELL'S FERRY RA

23'



Property Acquired From:	MAP SOLD: 2126	BLOCK	PAR 019	SUB G	2126		196
Acct. No.	NEW: 1506		Photo 163	Call No	Map	Block	Parcel

Found & Corp
P-21, 20

Date	Grantor (From)	Grantee (To)	D.B.	Pg.	Type	W.D. Cons
2/3/83	DANIELL, L.F. & MARLOW, C.W. LIVINGSTON, HARRY W JR	SUNSET DEV. CO., INC.	340	123	W	-0-

City	G.M.D.	L.D.	L.L.	Dimensions	Acreage				
		15	1296		Return	Deed	Plat	Comp.	Used

Subdivision	Block	Lot	Plat Bk.	Page

Brief Legal Description



Name On Return:
 Name On Deed:

Photo Call No.

21-26 19G
 Map Block Parcel

Property Address:

Property Acquired From: *Was shown previously as part of 19C*

Acquired By: Deed Will _____ Approximate Date Acquired: _____ Recorded Yes _____ No _____ D.B. _____ Pg. _____ Size: _____ (Dim. or Ac.)

Bounded By: N. _____ S. _____ E. _____ W. _____

Date	Grantor (From)	Grantee (To)	D.B.	Pg.	Type	W.D.Cons.
10/21	TRANS-COBB INVESTORS	LIVINGSTON, HARRY W. JR. ^{1/2 int.} DANIELL, L. F. ^{1/4 int.} MARLOW, C. W. ^{1/4 int.}	316	608	W	15 ⁰⁰
	City	G.M.D. L.D. L.L.	Dimensions		Acreage	
			Return	Deed	Plat	Comp. Used
		15 1296				
	Subdivision	Block	Lot	Plat Book	Page	

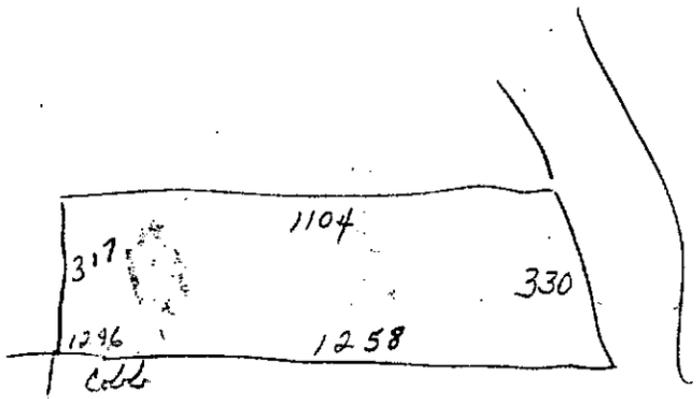
Brief Legal Description: 1981 deed states property is now owned by the following L. F. DANIELL ^{1/4 int.} C. W. MARLOW JR. ^{1/4 int.} & HARRY W. LIVINGSTON JR. ^{1/2 int.}

Researcher (Researched deeds but didn't find how this parcel was split out originally..)

~~15-12-16~~

~~353-375~~

~~356-412~~




Name On Return:	MAP OLD: 2126	BLOCK	PAR 019	SUB B	21-26		198
Name On Deed:	NEW: 1506		Photo 164	Call No.	Map	Block	Parcel
Property Address:	Property Acquired From:						
Acquired By:	Deed <input type="checkbox"/> Will <input type="checkbox"/>	Approximate Date Acquired:	Recorded Yes <input type="checkbox"/> No <input type="checkbox"/>	D.B. <input type="checkbox"/> Pg. <input type="checkbox"/>	Size: (Dim. or Ac.)		
Bounded By:	N.	S.	E.	W.			

Date	Grantor (From)	Grantee (To)	D.B.	Pg.	Type	W.D. Cons.
'76	Dean, Charles R.	Cash, Harvey L.	202	70	W	25 ⁰⁰

City	G.M.D.	L.D.	L.L.	Dimensions	Acreage				
					Return	Deed	Plat	Comp.	Used
		21	1296			1.9999			1.99
Subdivision					Block	Lot	Plat Book	Page	

Brief Legal Description:



Property Acquired From:	MAP OLD: 2126	BLOCK	PAR 019	SUB	21-26		19
Acct. No.	NEW: 1506		Photo 165	Call No	Map	Block	Parcel

Date	Grantor (From)	Grantee (To)	D.B.	Pg.	Type	W.D. Cons
11/86	Mc PHAIL, H. RAY	CHILDREN'S WORLD, INC	585	595	W	155.00
4-87	" " "	" " "	621	472	QC	-0-
3/27/98	CHILDREN'S WORLD, INC	TAWADROS, DR. AZMI M.	30666	56 53	LTD W/D	QC 100.00
4/12/02	TAWADROS, DR. AZMI M.	TRI, INC.	5283	373	Q/C	0

City	G.M.D.	L.D.	L.L.	Dimensions	Acreage	X 1.25 AC			
		15	1296		Return	Deed	Plat	Comp.	Used
									128


Subdivision	Block	Lot	Plat Bk.	Page

Brief Legal Description: 1986 deed 585/595 description lot and "see QC 585/594"
 X 0.035 AC ± USED FOR R/W PER 1998 DEED 30666-51 10/29/98



Name On Return:				21-26		19	
Name On Deed:		Photo		Call No.		Map	
Property Address:				Property Acquired From:			
Acquired By:	Deed _____ Will _____	Approximate Date Acquired:	Recorded Yes _____ No _____	D.B. _____ Pg. _____	Size: (Dim. or Ac.)		
Bounded By:	N.	S.	E.	W.			

Date	Grantor (From)			Grantee (To)			D.B.	Pg.	Type	W.D.Cons.	
9/82	COOK, JAMES WALTER			BRAMLET CONST. Co.			331	526	QC	-0-	
12/82	BRAMLET CONST. Co.			WATERS, RAYMOND			337	156	W	15 ⁰⁰	
5/84	WATERS, RAYMOND			McPHAIL, H. RAY			403	70	W	32 ⁰⁰	
City		G.M.D.	L.D.	L.L.	Dimensions		Acreage				
			15 27	1296			Return	Deed	Plat	Comp.	Used
Subdivision							Block	Lot	Plat Book	Page	
Brief Legal Description:											



21-26 19

Name On Return:

Photo Call No.

21-26 Map Block Parcel

Name On Deed:

Property Address:

Property Acquired From:

Acquired By: Deed Will Approximate Date Acquired Recorded Yes No D.B. Pg. Size (Dim. or Ac.)


Bounded By: N. S. E. W.

Date	Grantor (From)	Grantee (To)	D.B.	Pg.	Type	W.D. Cons.
12/79	DEAN, CHARLES	HAMILTON MORTGAGE CORP.	278	361	Lease Under power	54 79
9/80	HAMILTON CORP.	BRAMLET CONST. Co.	291	144	LTD W/D	61 70
8/82	BRAMLET CONST. Co. ^{1/2 int.}	COOK, JAMES WRITER ^{1/2 int.}	327	907	W	1 00

City	G.M.D.	L.D.	L.L.	Dimensions	ACREAGE	Return	Deed	Plat	Comp.	Used
			1235		177 AC ±					
		21	1296				38.1			28.0 ±
							-10.08			

Subdivision	Block	Lot	Plat Book	Page

Brief Legal Description:



Name On ~~WOOD, MRS EVELYN L~~
 Return: ~~Box 281, KENNESHAW, GA.~~

2-44
 Photo Call No.

FD-1
 21-26 19
 Map Block Parcel

Name On Deed:


Property W/ OFF SR 92
 Address:

Property Acquired From:

Acquired Deed ___ Approximate Recorded
 By: Will ___ Date Acquired: Yes ___ No ___ D.B. ___ Pg. ___ Size: (Dim. or Ac.)

Bounded By: N. S. E. W.


Date	Grantor (From)	Grantee (To)	D.B.	Pg.	Type	W.D.Cons.
1/6/69	SARGENT, G.W.		99	193	AFF	
9/73	Wood, Evelyn DUNCAN	FALES, M. CLARK	149	309	W	227 ¹⁰
9-24-73	FALES M. CLARK	Charles DEAN	149	147	W	158 ⁴⁰
City		G.M.D.	L.D.	L.L.	Dimensions	106.74 AC. Acreage 110.78'
			21	1261	26.71 AC ⁺ 28.02 AC ⁻ 100.71	Return Deed Plat Comp. Used 100 112 1/2 99 99
Subdivision			Block	Lot	Plat Book	Page
Brief Legal Description: 92 AC LL 1261 LD 21						



Name On Return:	MAP. BLOCK PAR. SUB OLD: 21-26 1 19 14	21-26	19H
Name On Deed:	NEW: 15-06 1166	Map	Block Parcel

Property Address:	Property Acquired From:				
Acquired By:	Deed Will	Approximate Date Acquired:	Recorded Yes No	D.B. Pg.	Size: (Dim. or Ac.)
Bounded By:	N.	S.	E.	W.	

Date	Grantor (From)	Grantee (To)	D.B.	Pg.	Type	W.D. Cons.
8/82	BRAMLETT CONST. Co. INC	SAXTON R. JR. GASKIN, GLENDA A.	326	665	W	3 ⁵⁰
1/5/93	GLENDA A. & GASKIN, SAXTON R. JR.	BAIRD, JAMES G.	1365	296	SHERIFFS DEED	1. 66
2/3/94	BAIRD, JAMES G.	GLENDA A. & GASKIN, SAXTON R. JR.	1732	106	QC	1. 10
	City	G.M.D.	L.D.	L.L.	Dimensions	Acreage \pm 7AC. \pm
			15 2	1296		Return Deed Plat Comp Used
						DM CCP
	Subdivision	Block	Lot	Plat Book	Page	
Brief Legal Description: \pm 0.39 AC. \pm USED FOR R/W PER 1994 DEED 1815-169. 11-14-94						



FD-1

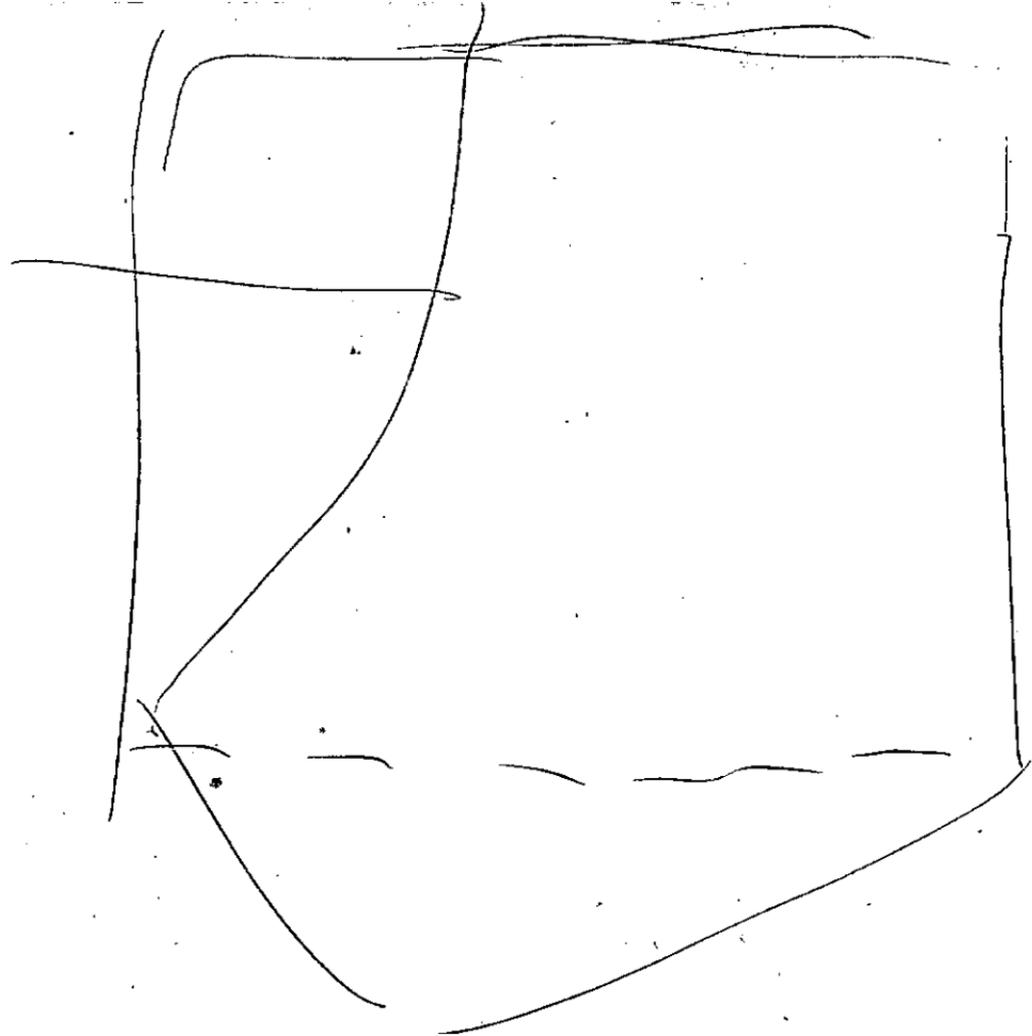
Name On Return:	MAP: <u>21-26</u>	BLOCK: <u>1</u>	PAR: <u>19</u>	SUB: <u>A</u>	21-26		19A
Name On Deed:	NEW: <u>15-06</u>		Photo: <u>167</u>		Map	Block	Parcel

Property Address:				Property Acquired From:			
Acquired By:	Deed Will: <input type="checkbox"/> <input type="checkbox"/>	Approximate Date Acquired:	Recorded Yes <input type="checkbox"/> No <input type="checkbox"/>	D.B. <input type="checkbox"/>	Pg. <input type="checkbox"/>	Size: (Dim. or Ac.)	
Bounded By:	N. <input type="checkbox"/>	S. <input type="checkbox"/>	E. <input type="checkbox"/>	W. <input type="checkbox"/>			

Date	Grantor (From)	Grantee (To)	D.B.	Pg.	Type	W.D. Cons.
7-3-74	DEAN, CHARLES CHEROKEE	CHEROKEE PRESBYTERIAN HERITAGE	167	16	W	40 ⁰⁰
12/89	PRESBYTERIAN PROPERTIES, INC.	PRESBYTERIAN CHURCH, INC.	246	470	W	-0

City	G.M.D.	L.D.	L.L.	Dimensions	* 8.06 AC. Acreage 8.08				
	817	21	1296 1261		Return	Deed	Plat	Comp.	Used
						4.0600	4.0400		4.04
Subdivision					Block	Lot	Plat Book	Page	
							1 10	104	

Brief Legal Description: * .023 AC USED FOR R/W PER 1994 DEED 1913-192. 11/23/04



Property Acquired From:
Acct. No.

Photo	Call No
-------	---------

15N06		168
Map	Block	Parcel

Date	Grantor (From)	Grantee (To)	D.B.	Pg.	Type	W.D. Cons
3/14/08	BELLS FERRY ROAD, LLC	COLBERT, JOSEPH JR.	10127	423	LTD LSD	1,875.00

City	G.M.D.	L.D.	L.L.	Dimensions	Acreage					
		15	1225		3.02 AC	Return	Deed	Plat	Comp.	Used

Subdivision	Block	Lot	Plat Bk.	Page

Brief Legal Description



MAP BLOCK
 Property Acquired From: 212, OLD: 2126
 Acct. No. NEW: 1506

PAR SUB
 018 H
 168' Coll. No

2126 184
 Map Block Parcel

Date	Grantor (From)	Grantee (To)	D.B.	Pg.	Type	W.D. Cons
4-87	KIRBY & PHILLIPS PROPERTIES	PHILLIPS, J. RUSSELL ^{1/2 INT.}	621	327	W	2 TRACTS 10.00
4-87	PHILLIPS, J. RUSSELL ^{Wm. JOE}	PHILLIPS, Wm. JOE ^{1/2 INT.}	621	330	W	0
7-87	PHILLIPS, J. RUSSELL &	BROWN, LARRY T.	641	502	W	1.00
3/31/06	BROWN, LARRY T.	BELLS FERRY PROPERTIES, LLC	8105	299	QC	2 PARCELS -0-
3/6/07	BROWN, LARRY T.	CAPITAL MORTGAGE CORPORATION ETAL.	9762	445	DUP	2 PARCELS 3458.00
3/12/07	CAPITAL MORTGAGE CORPORATION	BELLS FERRY ROAD, LLC	9762	448	QC	2 PARCELS -0-
City		G.M.D.	L.D.	L.L.	Dimensions	Acreage X 3.02 AC
			15	1225		Return Deed Plat Comp. Used
						135
Subdivision			Block	Lot	Plat Bk.	Page
Brief Legal Description * PARCELS 169 & 170 COMBINED PER RICKY IN TAX ASSESSORS OFFICE, 5/6/99						



Property Acquired From:
Acct. No.

Photo	Call No
-------	---------

15-60		169
Map	Block	Parcel

Date	Grantor (From)	Grantee (To)	D.B.	Pg.	Type	W.D. Cons
1/31/96	TARA TOOT GARY SCHAEMAN, STEVE	ALT COMMUNICATIONS, INC	2295	175	W/D	115.00
10/3/97	ALT COMMUNICATIONS, INC	Brown, Larry T.	2864	235	W/D	2 TRACTS 265.00

DELETE
 WITH 102 PER RICE
 ASSESSORS OFFICE
 5/26/99

City	U.M.D.	L.D.	L.L.	Dimensions	Acreage				
					Return	Deed	Plat	Comp.	Used
		15	1225					.671	
Subdivision					Block	Lot	Plat	Bk.	Page
Brief Legal Description									



Property Acquired From: 2126	MAP	BLOCK	PAR	SUB
Acct. No.	NEW: 1506	018	G	
		169	Call	

2126		186
Map	Block	Parcel

Date	Grantor (From)	Grantee (To)	D.B.	Pg.	Type	W.D. Cons	
4-87	KING & PHILLIPS PROPERTIES	PHILLIPS, J. RUSSELL ^{1/2 INT.}	621	327	W	10.00	
4-87	PHILLIPS, J. RUSSELL	PHILLIPS, WM. JOE ^{1/2 INT.}	621	330	W	-0-	
7-87	PHILLIPS, J. RUSSELL	MCCRARY, G. L. ^{1/2 INT.}	645	25	W	-0-	
7-87	MCCRARY, G. L.	PHILLIPS, WM. JOE	645	27	W	-0-	
11-87	PHILLIPS, WM. JOE	OWENS, JUDSON DAVID ^{ETAL.}	676	135	IND	85.00	
3/91	OWENS, JUDSON DAVID	TARATOOT, GARY A. & SCHAEMAN, STEVE	996	67	QC	-0-	
City		G.M.D.	L.D.	L.L.	Dimensions	Acreage	
			21	1225		Return	Deed
							Plat
							Comp.
							Used
						67±	
Subdivision						Block	Lot
						Plat	Bk. Page
Brief Legal Description							



Property Acquired From:	MAP: 2126	BLOCK: 2126	PAR: 018	SUB: C	2126		18C
Acct. No.:	NEW: 1506		Photo: 170	Call No:	Map	Block	Parcel

Date	Grantor (From)	Grantee (To)	D.B.	Pg.	Type	W.D. Cons
1/89	PHILLIPS, Wm. Joe. KING, J. D.	THE CHEROKEE INVESTMENT GROUP, Inc.	765	609	W	150.00
9/5/96	THE CHEROKEE INVESTMENT GROUP, INC.	ALT COMMUNICATIONS, INC.	2493	227	W/D	150.00
10/3/97	ALT Communications, Inc.	(Brown), Larry T.	2864	235	W/D	2 TRACTS 265.00

DELETE
 WITH 1/2 PER
 LESSORS OF
 5/6/99


City	G.M.D.	L.D.	L.L.	Dimensions	Acreage				
					Return	Deed	Plat	Comp.	Used
		15	225			1			
Subdivision					Block	Lot	Plat Bk.	Page	
Brief Legal Description							36	160	



FD-1

Name On Return:		2-44		21-26		18C	
Name On Deed: CHESTER, LINDA S F WILLIAM D.		Photo		Call No.		Map Block Parcel	
Property Address: W/S S.R. 92				Property Acquired From:			
Acquired By:	Deed Will	Approximate Date Acquired:	Recorded Yes No	D.B. Pg.	Size: (Dim. or Ac.)		
Bounded By:	N.	S.	E.	W.			

Date	Grantor (From)	Grantee (To)			D.B.	Pg.	Type	W.D. Cons.
10/17/69	GRONHOLM	LINDA S. CHESTER, WILLIAM D. +			103	416	WD	\$5 ²⁰
12/10/85	LINDA S. CHESTER, WILLIAM D. +	KING & PHILLIPS PROPERTIES			501	294	WD	169 ⁹⁰
1/89	KING & PHILLIPS PROPERTIES	PHILLIPS, Wm. JOE; KING, J. D.			765	606	W	150. ⁰⁰
City -		G.M.D.	L.D.	L.L.	Dimensions		Acreage / AC. =	
		817	15	1296	453 X 270 X 276 X 526		Return	Deed
							Plat	Comp.
							Used	
							2 AC	2 AC
Subdivision				1225	Block	Lot	Plat Book	Page
Brief Legal Description:				2 AC LL 1296 LD 21				



Name On Return:	MAP OLD: 1509	BLOCK	PAR 023	SUB B	15-9	23B	
Name On Deed:	NEW: 1506		Frnto 171	Call No			Map


Property Address:			Property Acquired From:			
Acquired By:	Deed <input type="checkbox"/> Will <input type="checkbox"/>	Approximate Date Acquired:	Recorded Yes <input type="checkbox"/> No <input type="checkbox"/>	D.B. <input type="checkbox"/>	Pg. <input type="checkbox"/>	Size: (Dim. or Ac.)
Bounded By:	N.	S.	E.	W.		

Date	Grantor (From)	Grantee (To)	D.B.	Pg.	Type	W.D. Cons.
8/79	DEAN, CHARLES R.	CASH, HARVEY L.	270	125	W	16 ⁰⁰
9/79	CASH, HARVEY L. ^{1/2 int.}	CASH, SHIRLEY SCOTT ^{1/2 int.}	271	713	W	- 0 -
12/21/92	CASH, HARVEY L. & SHIRLEY SCOTT	CASH, HARVEY L. & SHIRLEY S.	1371	293	W	- 0 -

City	G.M.D.	L.D.	L.L.	Dimensions	Acreage				
		15	1295		Return	Deed	Plat	Comp.	Used
			1296			1.33			1.33
Subdivision				Block	Lot	Plat Book	Page		

Brief Legal Description: ~~1.00 AC~~ USED FOR R/W PER 1996 DEED 2459-3, NO ACREAGE CHANGE MADE DUE TO SMALL AMOUNT 9/20/96

REC. 1-13-93



Property	MAP	BLOCK	PAR	SUB			
Acquired From:	OLD: 2126		18	B	2126		18B
Acct. No.			Photo	Call No	Map	Block	Parcel


NEW: 1506	172
-----------	-----

Date	Grantor (From)	Grantee (To)	D.B.	Pg.	Type	W.D.Cons
8/91	HICKS, MARY E.	GREGORY A. HICKS, JAMES KEITH	1047	228	W	-0-
8/10/94	HICKS, GREGORY A.	HICKS, JAMES KEITH	1896	095	QC	-0-

City	G.M.D.	L.D.	L.L.	Dimensions	Acreage 1.35 AC				
		21	1260		Return	Deed	Plat	Comp.	Used
		15	11225					2	2

Subdivision	Block	Lot	Plat Bk.	Page

Brief Legal Description 417 Gregory Lane



FD-1

Name On Return:

2-94	
Photo	Call No.

21-26		18B
Map	Block	Parcel

Name On Deed: *HENRY GRADY E. TINSLEY, NELLIE O.*

Property Address: *W/S S.R. 92*

Property Acquired From:

Acquired By: Deed Will Approximate Date Acquired: Recorded Yes No D.B. Pg. Size: (Dim. or Ac.)


Bounded By: N. S. E. W.

Date	Grantor (From)	Grantee (To)	D.B.	Pg.	Type	W.D. Cons.
10/27/76	GRONHOLM		105	553	WD	4
10/3/72	<i>Nellie O. Tinsley, Henry Grady E.</i>	<i>Hicks, James W.</i>	132	706	W/D	5.00

City	G.M.D.	L.D.	L.L.	Dimensions	Acreage				
					Return	Deed	Plat	Comp.	Used
	817	$\frac{21}{15}$	$\frac{1260}{1225}$					2	2

Subdivision	Block	Lot	Plat Book	Page

Brief Legal Description: *2 AC LL 1260-1225 LD 21 & 15*



Property Acquired From:
Acct. No. 172

Photo	Call No
-------	---------

15/NOV		172A
Map	Block	Parcel

Date	Grantor (From)	Grantee (To)	D.B.	Pg.	Type	W.D.Cons
8/22/97	HICKS, James Keith	HICKS, ^{Patti L.} James Keith &	2864	135	WD	-0-
8/3/04	HICKS, PATTI L.	HICKS, JAMES KEITH	7293	345	QC	-0-

City	G.M.D.	L.D.	L.L.	Dimensions	Acreage				
					Return	Deed	Plat	Comp.	Used
		15	1225			.65			
Subdivision					Block	Lot	Plat Bk.	Page	

Brief Legal Description



MAP . BLOCK . PAR. SUB
 Property Acquired From: OLD: 2126 018 D
 Acct. No. NEW: 1506 173 C11

2126		18D
Map	Block	Parcel

Date	Grantor (From)	Grantee (To)	D.B.	Pg.	Type	W.D. Cons
5/19/92	HABERSHAM FEDERAL SAVINGS & LOAN ASSOC.	CLARK, REECE	1213	144	QC	540. ⁰⁰
5/14/95	CLARK, REECE	JONES, JOHN HARDY	20816	208	W/D	725. ⁰⁰

City	G.M.D.	L.D.	L.L.	Dimensions	Acreage * 1.92 AC.				
		15	1225		Return	Deed	Plat	Comp.	Used
									1.92

Subdivision	Block	Lot	Plat Bk.	Page

Brief Legal Description * 0.067 AC. ± USED FOR R/W 1995 DEED 20816-208 CIVIL ACTION No 93-CV-0665 6/15/95

10
11
12
13
14
15
16
17
18
19
20
21
22
23
24
25
26
27
28
29
30
31
32
33
34
35
36
37
38
39
40
41
42
43
44
45
46
47
48
49
50
51
52
53
54
55
56
57
58
59
60
61
62
63
64
65
66
67
68
69
70
71
72
73
74
75
76
77
78
79
80
81
82
83
84
85
86
87
88
89
90
91
92
93
94
95
96
97
98
99
100

Name On Return:

Name On Deed:

Photo	Call No.
-------	----------

21-26		18 D
Map	Block	Parcel

Property Address:

Property Acquired From: 21-26-18

Acquired By:	Deed <input type="checkbox"/> Will <input type="checkbox"/>	Approximate Date Acquired:	Recorded Yes <input type="checkbox"/> No <input type="checkbox"/>	D.B. <input type="checkbox"/> Pg. <input type="checkbox"/>	Size: (Dim. or Ac.)
--------------	---	----------------------------	---	--	---------------------

Bounded By:	N.	S.	E.	W.
-------------	----	----	----	----

Date	Grantor (From)	Grantee (To)	D.B.	Pg.	Type	W.D. Cons.
10-85	Gronholm, Anne W. Harold A.	ELI Lee Corp	464	52	WD	222.20
9/86	ELI LEE CORP.	MARKET CENTRE INCOME PARTNERS, LTD	566	29	W	287.60
9/90	ELI LEE CORP	HABERSHAM FEDERAL SAVINGS BANK	903	206	Wld FORECLOSURE	1,250.00

City	G.M.D.	L.D.	L.L.	Dimensions	Acreage				
					Return	Deed	Plat	Comp	Used
		15	1225			1.994			1.994

Subdivision	Block	Lot	Plat Book	Page

Brief Legal Description:



FD-1

Name On Return:

2-44	
Photo	Call No.

21-26		18D
Map	Block	Parcel

Name On Deed: **TILLMAN, NOWLIN JR.**

Property Address: **W/S S.R. 92**

Property Acquired From:

Acquired By:	Deed <input type="checkbox"/> Will <input type="checkbox"/>	Approximate Date Acquired:	Recorded Yes <input type="checkbox"/> No <input type="checkbox"/>	D.B. <input type="checkbox"/> Pg. <input type="checkbox"/>	Size: (Dim. or Ac.)
--------------	---	----------------------------	---	--	---------------------

Bounded By:	N.	S.	E.	W.
-------------	----	----	----	----


Date	Grantor (From)	Grantee (To)	D.B.	Pg.	Type	W.D. Cons.
10/8/71	GRONHOLM	<i>Deed</i>	117	76	WD	\$40 ⁵⁰

on 21-26-71

City	G.M.D.	L.D.	L.L.	Dimensions	Acreage				
					Return	Deed	Plat	Comp.	Used
	817	15	1260		20		22	20	

Subdivision	Block	Lot	Plat Book	Page

Brief Legal Description: **20 AC LL 1260 LD 15**



Property Acquired From:
Acct. No.

Photo	Call No
-------	---------

15-6		174
Map	Block	Parcel

Date	Grantor (From)	Grantee (To)	D.B.	Pg.	Type	W.D.Cons
8/15/96	CAROLYN LEONARD BROCK, OLEN B. &	CAROLYN LEONARD BROCK, OLEN B. SR. &	2471	122	W/D	-0-
12/17/04	ESTATE BROCK, OLEN B. SR.	BROCK, CAROLYN LEONARD	7591	36	EX'G DOA	-0-
12/17/04	BROCK, CAROLYN LEONARD	KY2 MANAGEMENT GROUP, LLC	7591	39	LTD W/D	700. ⁰⁰

City	G.M.D.	L.D.	L.L.	Dimensions	Acreage 2.116 AC				
		21	1260		Return	Deed	Plat	Comp.	Used
		15	1225						
Subdivision					Block	Lot	Plat Bk.	Page	

Brief Legal Description



Name On *8-3* MAP - BLOCK PAR - SUB
 Return: *Acc* OLD: 2126 1020
 Name On Deed: *JOHNSON, L* NEW: 1506 174

FD-1

<i>21-26</i>		<i>20</i>
Map	Block	Parcel

Property w/s *SR92* Address: _____ Acquired From: _____

Acquired By: Deed Will Approximate Date Acquired: _____ Recorded Yes No D.B. _____ Pg. _____ Size: (Dim. or Ac.) _____

Bounded By: N. _____ S. _____ E. _____ W. _____

Date	Grantor (From)	Grantee (To)	D.B.	Pg.	Type	W.D. Cons.
<i>7/18/69</i>	<i>Cronholm, Harold et ux</i>		<i>102</i>	<i>210</i>	<i>WD</i>	<i>1.20 RPT</i>
<i>9/26/72</i>		<i>Jean E Johnson, Luther C. J</i>	<i>131</i>	<i>327 226</i>	<i>WD</i>	<i>—</i>
<i>'73</i>	<i>JOHNSON, JEAN et al</i>	<i>Brock, Olent B. & Carolyn</i>	<i>136</i>	<i>236</i>	<i>w</i>	<i>—</i>

City	G.M.D.	L.D.	L.L.	Dimensions	*2.16 AC Acreage				
		<i>21</i>	<i>1260</i>		Return	Deed	Plat	Comp.	Used
		<i>15</i>	<i>1225</i>		<i>—</i>	<i>2.2</i>		<i>2</i>	<i>2.2</i>

Subdivision	Block	Lot	Plat Book	Page

Brief Legal Description: *2.2 Ac LL 1225/1260 LD 15/21 * .042 AC ±*
USED FOR R/W PER DEED 1471/340.



Property Acquired From:	MAP — BLOCK OLD: 2126
Acct. No.	NEW: 1506

PAR — SUB 022 B	Call No 1750
--------------------	-----------------

21-26		22B
Map	Block	Parcel

Date	Grantor (From)	Grantee (To)	D.B.	Pg.	Type	W.D.	Cons
10/82	MILES JR. & MOTES, REBECCA L.	HOYT E. & ANN MAXINE	371	626	W	22	00
5/17/04	ANN MAXINE & DEAL, HOYT E. &	STEPHEN E. & DEAL, RICHARD N. &	7246	443	QC	-0-	

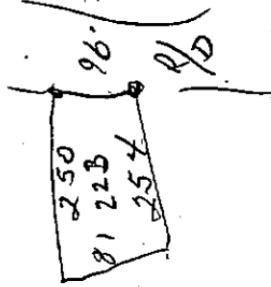
City	G.M.D.	L.D.	L.L.	Dimensions	Acreage				
		21	1225		Return	Deed	Plat	Comp.	Used
						.51			.51

Subdivision	Block	Lot	Plat Bk.	Page

Brief Legal Description

1225

1299'



N10°W

R/D

Name On Return: Motes, Miles Name On Deed: Asworth, G	MAP BLOCK PAR SUB OLD: 2126 022 NEW: 1506 178 12 180	FD-1 21-26 22 Map Block Parcel
--	--	--

Property Address: w/s SR 92	Property Acquired From:			
Acquired By: Deed Will	Approximate Date Acquired:	Recorded Yes No	D.B. Pg.	Size: (Dim. or Ac.)
Bounded By: N.	S.	E.	W.	

SEE 8000-333 QC

Date	Grantor (From)	Grantee (To)	D.B.	Pg.	Type	W.D. Cons.			
3/29/62	PEARSON, Geraldine	Motes, Miles Jr & Rebecca	65	490 490	WD	1 ¹⁰ / ₁₀₀			
11-85	Motes Jr, Rebecca C.	Hess, Philip L.	496	683	WD	100.00			
2/89	Hess, PHILIP L.	SCE GROUP X	774	111	W	243.60			
City	G.M.D.	L.D.	L.L.	Dimensions	77.75 AC ± Acreage 16.5 ±				
out		15 21	1225	1 AC ± 1760 X .98 AC ± 2.81 ±	Return	Deed	Plat	Comp.	Used
					23	23.5	—	22.5	23.5
Subdivision					Block	Lot	Plat Book	Page	
1978 - 7 AC ± used for Motes Hill Subdivision							28	121	
Dec. 1981 Recalculated area for Motes Hill (found to be 8.75 AC.)									
Brief Legal Description: 23.5 AC ± L.L. 1225/1260					LD	15/21	.019 AC ±		
USED FOR R/W PER PER DEED 1567/189.									

65-490

21
15th
2225 1260

Bp. null/cor of 221225 15th

E along N line 195.8'
on W 1/2's Belle Ferry rd

S & SE 1/4 along W 1/2's of
Belle Ferry rd 286.7'

W 1209.7' located in 221260
21stD

NW 1/4 1185' to N line
LL 1260, E 1470'
to NE/cor, S along E
line 209.1' to Bp.

Property Acquired From:
Acct: No.

Photo	Call No

15ND6		177
Map	Block	Parcel

Date	Grantor (From)	Grantee (To)	D.B.	Pg.	Type	W.D. Cons
8/5/03	KELLY, DR. JOHN	NGUYEN, DON THAI	6417	19	WD	150 ⁰⁰
3/27/04	NGUYEN, DON THAI	NGUYEN, VIEN XUAN	6977	444	QC	-0-

City	G.M.D.	L.D.	L.L.	Dimensions	Acreage				
					Return	Deed	Plat	Comp.	Used
		15	1224						

Subdivision	Block	Lot	Plat	Bk.	Page

Brief Legal Description

27

Name On Return: *R-3*
GOODARD

MAP BLOCK PAR SUB
OLD: 2126 023

FD-1
2/26 23
Map Block Parcel

Name On Deed: *HARDEMAN*

NEW: 1506 177

Property Address: *w/s SR 92*

Property Acquired From:

Acquired By: Deed Will Approximate Date Acquired: Recorded Yes No D.B. Pg. Size: (Dim. or Ac.)

Bounded By: N. S. E. W.

Date	Grantor (From)	Grantee (To)	D.B.	Pg.	Type	W.D. Cons.
<i>12/7/63</i>	<i>WATSON, W. A. Jr.</i>		<i>71</i>	<i>475</i>	<i>WD</i>	
<i>1-21-67</i>	<i>HARDEMAN, WINDLE L. ESTATE</i>	<i>GOODARD, RUBY C.</i>	<i>89</i>	<i>7</i>	<i>w/d</i>	<i>6.60 RS</i>
<i>8/19/93</i>	<i>GODDARD, RUBY C.</i>	<i>KEELY, DR. JOHN</i>	<i>1561</i>	<i>223</i>		<i>110.00</i>

City	G.M.D.	L.D.	L.L.	Dimensions	Acreage				
					Return	Deed	Plat	Comp.	Used
		<i>15</i>	<i>1224</i>	<i>80' X 188' 1RR</i>	<i>-</i>	<i>DIM</i>			<i>DIM</i>
Subdivision					Block	Lot	Plat Book	Page	

Brief Legal Description: *H/L LL 1224 LD 15 .020 AC ± USED FOR R/W PER*

DEED 1471/344



Property Acquired From:
Acct. No.

Photo	Call No
-------	---------

15N06		178
Map	Block	Parcel


Date	Grantor (From)	Grantee (To)	D.B.	Pg.	Type	W.D. Cons			
10/23/03	JIM R. ELLINGTON REVOCABLE LIVING TRUST & GERALENE E. ELLINGTON REVOCABLE LIVING TRUST	DAVID FARROW TRANSMISSION LLC	6700	322	WD	350. ⁰⁰			
City	G.M.D.	L.D.	L.L.	Dimensions	Acreage				
		15	1224		Return	Deed	Plat	Comp.	Used
Subdivision					Block	Lot	Plat Bk.	Page	
							14	30	
Brief Legal Description									



Name On Return:	MAP OLD: 2126	BLOCK	PAR 024	SUB A	21-26		24A
Name On Deed:	NEW: 1506		Photo 1-78	Call No.	Map	Block	Parcel
Property Address:	Property Acquired From:						
Acquired By:	Deed _____ Will _____	Approximate Date Acquired:	Recorded Yes _____ No _____	D.B. _____ Pg. _____	Size: (Dim. or Ac.)		
Bounded By:	N.	S.	E.	W.			

Date	Grantor (From)	Grantee (To)	D.B.	Pg.	Type	W.D. Cons.
2/78	LEWIS J. & BARBARA J. HILL	ELLINGTON, JAMES R.	237	492	W	12 ⁵⁰
12/27/02	ELLINGTON, JAMES R.	THE JIM R. ELLINGTON REVOCABLE LIVING TRUST	5773	467	W/D	-0-
		THE GERALENE E ELLINGTON REVOCABLE LIVING TRUST				

City	G.M.D.	L.D.	L.L.	Dimensions	Acreage				
		15 37	1224		Return	Deed	Plat	Comp.	Used
Subdivision				Block	Lot	Plat Book	Page		
						14	30		
Brief Legal Description:									



MAP - BLOCK PAR - SUB
 OLD: 21-26 24 B
 Acct. No. NEW: 15-06 179

21-26		24B
Map	Block	Parcel

Date	Grantor (From)	Grantee (To)	D.B.	Pg.	Type	W.D. Cons
2/190	LEWIS J. & HILL, BARBARA J.	TUCKER, CHARLES W.	852	117	W	200. ⁰⁰
7/30/94	TUCKER, CHARLES W.	COLBERT, JOE	1890	198	W/D	120. ⁷⁰
10/31/00	COLBERT, JOE	MATHISON, CLYDE WESLEY	4383	263	W/D	260. ⁰⁰
5/18/07	MATHISON, CLYDE WESLEY	CHRISTINA JEAN DENNEY, CHRISTOPHER J. EE	9624	391	W/D	425. ⁰⁰

City	G.M.D.	L.D.	L.L.	Dimensions	Acreage X. 27AC				
		15	1224		Return	Deed	Plat	Comp.	Used
		21	1189				287		

Subdivision	Block	Lot	Plat Bk.	Page

Brief Legal Description X. 017 AC. ± USED FOR R/W PER DEED 1492/10.



Property Acquired From: 22	MAP: 15-9	BLOCK: 1	PAR: 22	SUB: 1D	15-9		22D
Acct! No.	NEW: 15-06		Photo: 180	Cell No:	Map	Block	Parcel

Date	Grantor (From)	Grantee (To)	D.B.	Pg.	Type	W.D. Cons
		MOBLEY, W. T. JR.			split per request	
6/1/94	MOBLEY, W. T., JR.	RICHARD BERRY; MOBLEY, MARTHA ANN	1842	132	Limited WID	- 0 -
1/5/05	MARTHA ANN MOBLEY, RICHARD BERRY	MARIA SALERNO, SAL	7648	236	LTD WID	54.50

City	G.M.D.	L.D.	L.L.	Dimensions	Acreage 23,145 sq ft ±				
		15	1224 1225	*.55AC ±	Return	Deed	Plat	Comp	Used

Subdivision	Block	Lot	Plat Bk.	Page

Brief Legal Description: This parcel split for 85 Tracts per request, done to not being part of Shopping Center - *.035AC ± USED FOR R/W PER 1992 DEED 1384-188B. FOUND & CORRECTED 08/24/95

2103-234

1384-185 .035A C 12-11-92

Property Acquired From:
Acct. No.

MAP BLOCK PAR SUB
OLD: 1509 . . . 022 . . . A
NEW: 1506 . . . 181

15-9		22A
Map	Block	Parcel

Date	Grantor (From)	Grantee (To)	D.B.	Pg.	Type	W.D. Cons
2/83	SUNSTATES PROPERTIES, INC <i>(Successors to Commercial - Brown)</i>	KINDER-CARE LEARNING CENTERS, INC	340	269	LTD W/D	47.50
4/86	KINDER-CARE LEARNING CENTERS, INC	CHILD CARE LEASING-A INC.	855 526	625 296	Corporate W/D	0- 365.00
3/19/93	CHILD CARE LEASING-A, INC	KINDER-CARE LEARNING CENTERS, INC	1441	299	LTD W/D	0-
8/24/04	KINDER-CARE LEARNING CENTERS, INC	PREMIER ESCOFFERY, LLC	7329	80	LTD W/D	325.00
9/30/05	PREMIER ESCOFFERY, LLC	KIDS HAVEN LEARNING CENTER INC	8253	453	W/D	645.00

City	G.M.D.	L.D.	L.L.	Dimensions	Acreage <i>67 x 163 AC. ±</i>				
		15	1224	IRR	Return	Deed	Plat	Comp.	Used
						<i>673</i>		<i>068</i>	<i>.688</i>

Subdivision	Block	Lot	Plat Bk.	Page

Brief Legal Description 1986 deed 526/296 Contain 17.139 AC (See in error)
 Also 1993 deed 1441/299 Mentions same 17.139 AC. description??
 X .007 AC. ± Used For R/W Per Deed 154/171

7

Property Acquired From:	MAP: 15-9	BLOCK: []	PAR: 22	SUB: []	15-9	[]	22
Acct. No.:	NEW: 15-06	[]	182	[]	Map	Block	Parcel

Date	Grantor (From)	Grantee (To)	D.B.	Pg.	Type	W.D. Cons
2/90	CHILD CARE LEASING - A, INC.	MOBLEY, WILLIAM T. JR.	1384 855	185 1027	R/W DEED L	20.00 AC 11.20
4/90	MOBLEY, W. T. JR.	MOBLEY, W. T. JR.	1384	185	L	11.20
		MOBLEY, W. T. JR.				
5/10/04	MOBLEY, WILLIAM T. JR.	McDONALD'S CORPORATION	7098	300	LWD	211.70

City	G.M.D.	L.D.	L.L.	Dimensions	Acres	Return	Deed	Plat	Comp.	Used
		15	1224	1 AC ± 5.57 AC ±	6.42 ± 10.39 AC ±					
Subdivision				XX.97 AC	Block	Lot	Plat	Bk.	Page	

Brief Legal Description: **XX FOR 93 TAX .035 AC ± USED FOR R/W PER DEED 1384/185.**
XX ADJUSTED ACREAGE PER 2004 DEED 7098-300. 8/10/04



WATCH FOR DUP.

FD-1

Name On Return:

Photo	Call No.

15-9		22
Map	Block	Parcel

Name On Deed:

Property Address:

Property Acquired From:

Acquired By:	Deed <input type="checkbox"/> Will <input type="checkbox"/>	Approximate Date Acquired:	Recorded Yes <input type="checkbox"/> No <input type="checkbox"/>	D.B. <input type="checkbox"/> Pg. <input type="checkbox"/>	Size: (Dim. or Ac.)
--------------	---	----------------------------	---	--	---------------------


Bounded By:	N.	S.	E.	W.
-------------	----	----	----	----

Date	Grantor (From)	Grantee (To)	D.B.	Pg.	Type	W.D. Cons.
12/29/72	Nowlin Properties, Inc.	SCHAUHANN & CO.	135	597	WD	305⁰⁰
8-5-75	SCHAUHANN & Comp.	Cameron-Brown ^{Group} Investments	186	506	WD	725 ⁰⁰
5/83	SUNSTATES PROPERTIES, Inc. (Successors to Cameron Brown)	MORLEY, W. T. JR.	351	604	LTD WD	300 ⁰⁰

City	G.M.D.	L.D.	L.L.	Dimensions	6.42 AC [±]	Acreage	14-1/2	76.5
					Return	Deed	Plat	Comp. Used
								16.8 16.12

Subdivision	Block	Lot	Plat Book	Page

Brief Legal Description:



FD-1 22

15-9	22
Map	Block
Parcel 20	

Name On Return: McConnell, E.C.
 Return: Acworth, Ga. R-1

244	60
Photo	Call No.

Name On Deed:

Property Address: 5/5 SR 92

Property Acquired From:

Acquired By:	Deed <input type="checkbox"/> Will <input type="checkbox"/>	Approximate Date Acquired:	Recorded Yes <input type="checkbox"/> No <input type="checkbox"/>	D.B. <input type="checkbox"/> Pg. <input type="checkbox"/>	Size: (Dim. or Ac.)
--------------	---	----------------------------	---	--	---------------------

Bounded By:	N.	S.	E.	W.
-------------	----	----	----	----

Date	Grantor (From)	Grantee (To)	D.B.	Pg.	Type	W.D. Cons.
11/7/63	Reed, C.D.	McConnell, Eschell C.	71	252	WD	16 ⁵⁰ ER
1972	Harwell-Simpson	Nowlin Prop. INC.	132	350	WD	150 ⁰⁰

City	G.M.D.	L.D.	L.L.	Dimensions	16.8 Acreage		16.8
out	890	15	1153 1223		Return	Deed	Plat
					80	11	8.00 8.00
	Subdivision			1224	Block	Lot	Plat Book
							Page

Brief Legal Description: 8 Ac LL 1224, 1153 LD ~~8~~ 15

71-252

11ac 22 1224 15th 20

S of Alabama rd a W & S W of
Belle Ferry rd. with quarter
of 2 ac. in SW corner of
1224 owned by Caland Mettlen
in form of triangle bounded
on S by original line on
S/S of lot, W by original
line on W/S of lot & on
N E by hedges and, dividing
+ fence run.

Tract containing 11ac
bounded on N by Alabama rd
E Belle Ferry rd, S & W
by original lines of said lot
& by tract of 2 ac. in SW corner
of lot

Property
 Acquired From:
 Asect. No. 182

Photo Call No

15-6 182A
 Map Block Parcel

Date	Grantor (From)	Grantee (To)	D.B.	Pg.	Type	W.D. Cons
6/29/94	MORLEY, W. T. JR.	TRUST COMPANY BANK	1866	181	QC WD	178. ⁰⁰
6/29/94	TRUST COMPANY BANK	ETOWAH BANK	1866	188	QC W/B	425. ⁰⁰
7/26/00	REGIONS BANK, SUCCESSOR BY MERGER TO ETOWAH BANK	GUVEN, ISA EHILAN, OZCAN	4245	238	LTD WD	350. ⁰⁰

City	G.M.D.	L.D.	L.L.	Dimensions	Acreage				
					Return	Deed	Plat	Comp.	Used
		15		1224 X .82 AC		.85			.85

Subdivision	Block	Lot	Plat Bk.	Page

Brief Legal Description: ~~X~~.029 AC ± USED FOR R/W PER 2003 DEED 5051-78. 9/4/03



Property Acquired From: 182
Acct. No.


Photo	Call No
-------	---------

15N06		182B
Map	Block	Parcel

Date	Grantor (From)	Grantee (To)	D.B.	Pg.	Type	W.D. Cons
7/1/03	MOBLEY, W M T JR	CHEROKEE CORNERS HOLDINGS, LLC	102294	196 190	LTD USD	2 PARCELS 10,400.00

City	G.M.D.	L.D.	L.L.	Dimensions	Acreage				
					Return	Deed	Plat	Comp.	Used
		15	1224	12.79 AC ±	13.455			13 ±	13 ±
Subdivision					Block	Lot	Plat	Bk.	Page

Brief Legal Description ~~LESS~~ EXCEPT R/W (.035 AC) 183 (.31 AC) CHARGED SEPARATELY
 @ USED 13 AC ± ~~12.212~~ AC ± USED FOR R/W PER 2004 DEED 7414-451 11/19/04



Property Acquired From: 22	MAP OLD: 1509	BLOCK	PAR 022	SUB C
Acct. No.	NEW: 1506		Photo 183	Call No


15-9		22C
Map	Block	Parcel

Date	Grantor (From)	Grantee (To)	D.B.	Pg.	Type	W.D. Cons
7/1/03	MOBLEY, W.M. T. JR	MOBLEY, W. T. JR. CHEROKEE CORNERS HOLDINGS, LLC	10294	190	LTD WD	2 PARCELS 6,400. ⁰⁰

City	G.M.D.	L.D.	L.L.	Dimensions	Acreage	Return	Deed	Plat	Comp	Used
		15	1204	0.31 AC	13.580 ac. 1/4"					

Subdivision	Block	Lot	Plat Bk.	Page

Brief Legal Description: *This parcel split for 85 feet per request due to not being part of Shopping Center.*



Property
Acquired From:
Acct. No.

MAP BLOCK PAR SUB
OLD: 1509 022 B
NEW: 1506 184

15-9		22B
Map	Block	Parcel

Date	Grantor (From)	Grantee (To)	D.B.	Pg.	Type	W.D. Cons
11/84	MOALEY, WILLIAM T.	KFC NATIONAL MANAGEMENT Co.	427	120	W	185 ⁰⁰
12/23/02	KFC CORPORATION	KFC U.S. PROPERTIES INC.	5892	23	W/D	-0-
8/15/03	KFC U.S. PROPERTIES, INC.	GE CAPITAL FRANCHISE FINANCE CORPORATION	6570	247	LTD WD	1085 ⁰⁰
12/20/04	GE CAPITAL FRANCHISE FINANCE CORPORATION	SEE BACK OF CARD FOR OWNER %'S	7636	405	LTD WD	988 ⁶⁰
5/15/06	SEE BACK OF CARD FOR GRANTORS	SBKFC HOLDINGS LLC	8784	192	LTD WD	1,033 ⁹⁰

City	G.M.D.	L.D.	L.L.	Dimensions	Acreage X .645 AC ±			
		15	1124	XX .645 AC	Return	Deed	Plat	Comp. Used
						68		68

Subdivision	Block	Lot	Plat Bk.	Page

Brief Legal Description ~~X~~.033 AC ± USED FOR R/W PER DEED 1492/14 ~~XX~~.005 AC ±
USED FOR R/W PER 2002 DEED 5795-215. 3/31/03

OWNERS PER 2004 DEED
7636-405

SCHEDULE 1

Grantees	% Interest
SLC 2 KFCFSB LLC, a Colorado limited liability company	1.977%
SLC 2 KFCJIB LLC, a Colorado limited liability company	1.977%
WB Gardena Company, LLC, a Colorado limited liability company	6%
La Paz Viejo Company, LLC, a Colorado limited liability company	3.577%
CTP77 National Investors LLC, a Colorado limited liability company	22.203%
CTP99 National Investors LLC, a Colorado limited liability company	7.143%
CTP88 National Investors LLC, a Colorado limited liability company	3.143%
CTP66 National Investors LLC, a Colorado limited liability company	7.143%
CTP55 National Investors LLC, a Colorado limited liability company	5%
26811 Bouquet Canyon Road LLC limited liability company	14.286%
Silverdale Ridgetop, LLC, a Delaware limited liability company	12.857%
B-Sun Ore, LLC, a Delaware limited liability company	4.363%
Cherry Steele, LLC, a Colorado limited liability company	2.143%
Black Willshire Ridgley LLC, a Nevada limited liability company	4.286%
Black Burnside LLC, a Nevada limited liability company	2.265%
	3.78%

12/16/05 From: CHERRY STEELE, LLC
TO: CS KFC LLC 2.143% Int.

Property Acquired From: 15-	MAP: 1509	BLOCK	PAR: 021	SUB: I	15-9		21 I
Acct. No.	NEW: 1506		Photo: 185	Call No	Map	Block	Parcel

Date	Grantor (From)	Grantee (To)	D.B.	Pg.	Type	W.D. Cons
7/85	BENTLEY, VORNEY E., JR.	WENDY'S INTERNATIONAL, INC	471	245	W/D	250 ⁰⁰
3/10/05	WENDY'S INTERNATIONAL, INC	COOKE PROPERTIES, LLC	7779	171	LTD W/D	420 ⁰⁰

City	G.M.D.	L.D.	L.L.	Dimensions	Acreage <i>X</i> .68 AC			
		15	1153	160 X 200	Return	Deed	Plat	Comp. Used
Subdivision					Block	Lot	Plat Bk.	Page

Brief Legal Description *X* .05 AC USED FOR R/W PER 2005 COURT ORDER
 DEED 8674-37, 8/8/05




Property Acquired From:
Acct. No.

Photo	Call No.
-------	----------

15N06		186
Map	Block	Parcel

Date	Grantor (From)	Grantee (To)	D.B.	Pg.	Type	W.D. Cons
1/8/03	DARSEY, INC.	SHARON FOSTER CHILDREN, LLC	5806	491	W/D	1,290. ⁰⁰


City	G.M.D.	L.D.	L.L.	Dimensions	Acreage					
					1.00 Ac	Return	Deed	Plat	Comp.	Used
		15	1153	1.07 ACT						
Subdivision					Block	Lot	Plat Bk.	Page		
Brief Legal Description					.014 ACT USED FOR R/W PER 2005 DEED 7667-165. 5/2/05					



Property Acquired From:	MAP OLD: 1509	BLOCK	PAR 021	SUB C
Acct. No.	NEW: 1506		Photo	Call No 186

15-9		21C
Map	Block	Parcel

Date	Grantor (From)	Grantee (To)	D.B.	Pg.	Type	W.D.Cons				
?/83	BENTLEY, VERNEY JR.	NORTHSIDE PROPERTIES, INC.	383	459	W	12 ⁵⁰				
7/85	(NORTHSIDE) PROPERTIES, INC.	BENTLEY, VERNEY E. JR.	471	241	W	0-				
8/86	BENTLEY, VERNEY JR.	E & S INVESTMENTS	552	352 2nd 75.5	QC	-				
9/88	E & S INVESTMENTS	RAY JONES INC.	742	216	W	1100. ⁰⁰				
4/89	RAY JONES, INC.	HOKE, SANDRA M. & SMITH, VICTOR C.	5806 789	488 214	QC W	722. ³⁰				
12/93	SMITH, VICTOR C. & HOKE, SANDRA M.	DARSEY, INC.	1710 1710	57 62	W QC	1,050. ⁰⁰ -0-				
City		G.M.D.	L.D.	L.L.	Dimensions	Acreage	1.0903	1.08A ⁰⁰		
			15	1153	115 X 400	Return	Deed	Plat	Comp.	Used
Subdivision		Block	Lot	Plat	Bk.	Page				
Brief Legal Description										



Name On Return:

Name On Deed:

Property Address:

Property Acquired From:

Photo	Call No.

15-9		21C
Map	Block	Parcel


Acquired By:	Deed _____ Will _____	Approximate Date Acquired:	Recorded Yes _____ No _____	D.B. _____ Pg. _____	Size: (Dim. or Ac.)
--------------	-----------------------	----------------------------	-----------------------------	----------------------	---------------------

Bounded By:	N.	S.	E.	W.
-------------	----	----	----	----

Date	Grantor (From)	Grantee (To)	D.B.	Pg.	Type	W.D. Cons.
5/76	BERTHELSEN, J.C. SR.	PREFERRED PROP. INVST. CORP.	201	597	W	30 ⁰⁰
7/78	PREFERRED, PROP. INVST. CORP.	BERTHELSEN, J.C. JR.	253	734	W	-0-
6/80	BERTHELSEN, J.C. JR.	BENTLEY, VERNEY JR.	287	503	W	80 ⁰⁰

City	G.M.D.	L.D.	L.L.	Dimensions	Acreage				
					Return	Deed	Plat	Comp.	Used
		15	1153						1.65
Subdivision					Block	Lot	Plat Book	Page	

Brief Legal Description:



Property Acquired From:
Acct. No.

Photo	Call No
-------	---------

15N06 Map	Block	187 Parcel
--------------	-------	---------------

Date	Grantor (From)	Grantee (To)	D.B.	Pg.	Type	W.D. Cons
6/27/02	MELLAS, SAM & PETRAKOPOULOS, GEORGE	MVP INVESTMENT COMPANY	5393	284	LTD WD	250.00

City	G.M.D.	L.D.	L.L.	Dimensions	Acreage *2.87 AC				
					Return	Deed	Plat	Comp.	Used
		15	1153	*2.82 AC					
Subdivision					Block	Lot	Plat	Bk.	Page

Brief Legal Description *ACREAGE ADJUSTED PER DEED 5393/284 11/12/07
 *X.05/AC² USED FOR R/W PER 2004 DEED 7149-284 9/16/04



Name On Return:	MAP OLD: 1509	BLOCK	PAR 021	SUB B	15-9		21 B
Name On Deed:	NEW: 1506		Photo 187	Call No.	Map	Block	Parcel


Property Address:	Property Acquired From:				
Acquired By:	Deed Will	Approximate Date Acquired:	Recorded Yes No	D.B. Pg.	Size: (Dim. or Ac.)
Bounded By:	N.	S.	E.	W.	

Date	Grantor (From)	Grantee (To)	D.B.	Pg.	Type	W.D. Cons.
5/76	JULES S. DENELGAARD, DORTHEA	BERTHELSEN, J.C. JR.	201	595	AC	
5/83	BERTHELSEN, J.C. JR.	GREENE, JACK P.	351	490	W	150 ⁰⁰
7/85	GREENE, JACK P.	SAM MELLAS PETRAKAPULLOS, GEORGE	471 594	187 269	W/D	352 ⁰⁰

City	G.M.D.	L.D.	L.L.	Dimensions	Acreege	Return	Deed	Plat	Comp.	Used
		15	1153		374 204					539
Subdivision					Block	Lot	Plat Book	Page		

Brief Legal Description:

16.2



Property Acquired From:	MAP	BLOCK	PAR	SUB
Acct. No.	OLD: 1509		021	G
	NEW: 1506		Photo 188	Call No

15-9		216
Map	Block	Parcel

Date	Grantor (From)	Grantee (To)	D.B.	Pg.	Type	W.D. Cons
7/8/4	GREENE, JACK P.	BURGER KING LTD PARTNERSHIP III	409	482	W	160 ⁰⁰
4/91	BURGER KING LTD PARTNERSHIP III.	PETRAKOPoulos, GEORGE MELLAS, SAM	982	71	LTD W	350 ⁰⁰
6/27/02	MELLAS, SAM & PETRAKOPoulos, GEORGE	MVP INVESTMENT COMPANY	5393	303	LTD WD	250 ⁰⁰

City	G.M.D.	L.D.	L.L.	Dimensions	Acreage				
					Return	Deed	Plat	Comp.	Used
		15	1153	175 X 180					
Subdivision					Block	Lot	Plat	Bk.	Page
Brief Legal Description									
*.051 Act Used For R/W PER 2004 DEED 7115-6 8/10/04									



Property
Acquired From:
Acct. No.

MAP BLOCK PAR SUB
OLD: 1509 021 A
NEW: 1506 189

15-9		21A
Map	Block	Parcel

Date	Grantor (From)	Grantee (To)	D.B.	Pg.	Type	W.D. Cons	
7/84	CIROU, GAIL G.	H. RAY McPHAIL Co.	411	24	W	124 ⁹⁰	
5/89	H. RAY McPHAIL Co.	HYDROTEC ENTERPRISES, INC.	792	672	W	118. ⁰⁰	
3/14/97	HYDROTEC ENTERPRISES, INC.	BROWN, LYON J.	3661	340	W/D	290. ⁰⁰	
12/20/00	BROWN, LYON J.	ELLIS, BRANDON SCOTT	4413	305	WD	385. ⁰⁰	
5/31/01	ELLIS, BRANDON SCOTT	CONINE, RUSSELL	4619	392	WD	470. ⁰⁰	
2/20/04	CONINE, RUSSELL E.	'SHERRI H. LEMASTER, JIMMY V. &	16901	230	WD	560. ⁰⁰	
	City	G.M.D.	L.D.	L.L.	Dimensions	Acreage	7.43 ⁰⁰
			15	124 1153	*.85AC		-86
	Subdivision	Block	Lot	Plat Bk.	Page		
				37	78		
Brief Legal Description: * D.O.I AC USED FOR B/W PER 2002 DEED 5751/477 - 3/18/03							



Name On Return: _____

Photo	Call No.
-------	----------

15-9		21A
Map	Block	Parcel

Name On Deed: _____

Property Address: _____

Property Acquired From: _____

Acquired By: _____	Deed Will _____	Approximate Date Acquired: _____	Recorded Yes _____ No _____	D.B. _____ Pg. _____	Size: (Dim. or Ac.) _____
--------------------	-----------------	----------------------------------	-----------------------------	----------------------	---------------------------

Bounded By: N. _____ S. _____ E. _____ W. _____

Date	Grantor (From)	Grantee (To)	D.B.	Pg.	Type	W.D. Cons.
9/5/62	BERTHELSEN, J.C. SR. 1/2	DENEERGAARD, JULES S. 1/4	63	296	W	—
	DENEERGAARD, JULES S.	DENEERGAARD, DOROTHEA				
12/83	DENEERGAARD, DOROTHEA 1/4 JULES S. 1/4	CIROU, GAIL G.	411 382	42 490	Corrective W	166 40

City	G.M.D.	L.D.	L.L.	Dimensions	Acreage 2.58 AC				
	890	15	1153 1154		Return	Deed	Plat	Comp.	Used
									4.61

Subdivision	Block	Lot	Plat Book	Page

Brief Legal Description: _____



Name On Return: Rt 3 Acworth GA.
 Name On Deed: BERTHELSEN, J.C., SR.
 Deed: De NEERGAARD, Jules & Dathia.

2-44 67
 Photo Call No.

FD-1 21
 15-9 21A
 Map Block Parcel


Property No. Address: 19 SR 92

Property Acquired From:

Acquired By: Deed Will Approximate Date Acquired: Recorded Yes No D.B. Pg. Size (Dim. or Ac.)

Bounded By: N. S. E. W.

Date	Grantor (From)	Grantee (To)	D.B.	Pg.	Type	W.D. Cons.
9/5/62	BETHELSEN, J.C. Sr.	De NEERGAARD, Jules	63	296	WD	
	De Neergaard, Jules et al	1/2 INTEREST				
3/27/73		BENSON FRASER	139	151		
	City	G.M.D.	L.D.	L.L.	Dimensions	Acreage
	out	890	15	1153 1224		8
		Return	Deed	Plat	Comp.	Used
		60	100		84	84
	Subdivision	Block	Lot	Plat Book	Page	
	8 AC ±					
Brief Legal Description: 84 Act LL 1152, 1153, 1224 LD 15						



LL 115-3, 1224, 1115-2 15 10

Name On Return: <u>Berthelsen, Dr. & C.</u>	2-44	67			
Name Of Deed: <u>De Neergaard, J. & S.</u>	Photo	Call No.	Map	Block	Parcel

Property Address: <u>Rte 3 Newarth</u>	Property Acquired From: <u>Mr. Powell</u>
--	---

Acquired By: Deed <input type="checkbox"/> Will <input type="checkbox"/>	Approximate Date Acquired:	Recorded Yes <input type="checkbox"/> No <input type="checkbox"/>	D.B. <input type="checkbox"/> Pg. <input type="checkbox"/>	Size: (Dim. or Ac.) <u>85 ac. ±</u>
--	----------------------------	---	--	-------------------------------------

Bounded By: N. <u>Pritchett</u> S. <u>Aug 92</u> E. <u>Millwood</u> W. <u>Varner</u>
--

Date	Grantor (From)	Grantee (To)	D.B./Pg.	Type	W.D. Cons.
			<u>63 296</u>		

City	G.M.D.	L.D.	L.L.	Dimensions	Acreage				
					Return	Deed	Plat	Comp.	Used

Subdivision	Block	Lot	Plat Book	Page

Brief Legal Description:

109

Name On DeNeegaard, Jules S.
 Return: Acworth, Ga. R-3

244 67
 Photo Call No.

Map	Block	Parcel

Name On
 Deed:

Property Address:

Property Acquired From:

Acquired By: Deed Will _____ Approximate Date Acquired: _____ Recorded Yes ___ No ___ D.B. ___ Pg. ___ Size: (Dim. or Ac.)

Bounded By: N. _____ S. _____ E. _____ W. _____

Date	Grantor (From)	Grantee (To)	D.B.	Pg.	Type	W.D. Cons.
9/5/61	Berthelson, J.C. SR.	DeNeegaard, Jules S. <i>+ Joethea</i>				

City	G.M.D.	L.D.	L.L.	Dimensions	Acreage				
					Return	Deed	Plat	Comp.	Used
out		15	1153 1221 1152		30	60			
Subdivision					Block	Lot	Plat Book	Page	
							Deed 50	96	

Brief Legal Description:

LL 115-2 115-3 - 40 ac

LL 1224 - 200 ac

Deed Book 50 - 96 ^{Page}

Property Acquired From: 15-9 OLD: A1509	MAP - BLOCK NEW: -1506	PAR 021	SUB J
Acct. No.		Photo 190	Call No

15-9		215
Map	Block	Parcel

Date	Grantor (From)	Grantee (To)	D.B.	Pg.	Type	W.D. Cons
10/85	H. Ray McPhail Co.	Long John Silvers, INC	489	128	WD	225. ⁰⁰
4/22/99	LONG JOHN SILVERS, INC	AUDIT TRAIL, INC	3626	78	WD	290. ⁰⁰
1/31/00	AUDIT TRAIL, INC	SOLID EQUITIES, INC	4019	348	LTD WD	290. ¹⁰

City	G.M.D.	L.D.	L.L.	Dimensions	Acreage				
					Return	Deed	Plat	Comp.	Used
		15		1153 X .54 AC					ST
Subdivision					Block	Lot	Plat Bk.	Page	
Brief Legal Description					* .028 AC ± USED FOR R/W PER 2003 DEED 6791-92. 4/1/04				



Property	MAP	BLOCK	PAR	SUB
Acquired From: 219 OLD: 1509			021	F
Acct. No.			Photo	Call No
	NEW: 1506		191	

15-9		21F
Map	Block	Parcel

Date	Grantor (From)	Grantee (To)	D.B.	Pg.	Type	W.D. Cons
7/84	H. RAY MC PHAIL Co.	GOLDEN CORRAL CORP.	411	28	W	175 ⁰⁰
11/84	GOLDEN CORRAL CORP.	GOLDEN CORRAL REALTY CORP.	430	537	W	526 ⁶⁰
12/15/00	COMMERCIAL NET LEASE REALTY INC. F/R/O/GOLDEN CORRAL REALTY CORP.	WU, CHANG	43910	67	QC	368 ⁵⁰

City	G.M.D.	L.D.	L.L.	Dimensions	Acreage				
		15	1224	1153 X 1.10 AC	Return	Deed	Plat	Comp.	Used
						115			115
Subdivision					Block	Lot	Plat Bk.	Page	
Brief Legal Description					.047 AC ± USED FOR R/W PER 2003 DEED 5989-206. 9/4/03				



Property Acquired From:	MAP OLD: 1509	BLOCK	PAR 021	SUB	15-9		21
Acct. No.	NEW: 1506		Photo	Call No	Map	Block	Parcel
				193			

Date	Grantor (From)	Grantee (To)	D.B.	Pg.	Type	W.D. Cons
8/88	RAY, MARIE VANDIVER	CAMPBELL, J. MICHAEL	734	9	W	155.00
12-88	CAMPBELL, J. MICHAEL	CAMPBELL, J. MICHAEL PC	760	172	W	20.00
7/5/93	CAMPBELL, J. MICHAEL PC	THE CAM-FIELD GROUP, INC	1545	341	QC	50.00
		<i>Remaining 1/2 of Glendale</i>				

City	G.M.D.	L.D.	L.L.	Dimensions	Acreage	Return	Deed	Plat	Comp.	Used
		15	1152	*4AC ± *711 ±	13.59 AC ±					
							275			
Subdivision	Block	Lot	Plat	Bk.	Page					

Brief Legal Description: FOR 94 TAX 13.59 AC ± USED FOR GLENDALE FOREST UNIT I
 * FOR 94 TAX 6.8 AC ± USED FOR GLENDALE FOREST UNIT I REVISION, 9-17-93 * FOR 94
 TAX 3.1 AC ± USED FOR GLENDALE FOREST UNIT II, 2-18-94



Duplicate

FD-1

Name On Return:

Photo	Call No.

159		2/
Map	Block	Parcel

Name On Deed:

Property Address:

Property Acquired From:


Acquired By:	Deed Will	Approximate Date Acquired:	Recorded Yes No	D.B. Pg.	Size (Dim. or Ac.)
--------------	-----------	----------------------------	-----------------	----------	--------------------

Bounded By:	N.	S.	E.	W.
-------------	----	----	----	----

Date	Grantor (From)	Grantee (To)	D.B.	Pg.	Type	W.D. Cons.
1992		FRASER, BENSON	139 136	151 707	W	
4/2/73	FRASER, BENSON	WINDHAM, EVE	139	445	W	
1-24-75	WINDHAM, EVE	WRAY, MARIE VANDIVER	175	267	W	135 ⁰⁰

City	G.M.D.	L.D.	LL	Dimensions	Acreage ^{29 AC.}				
		15	1224 1153 1154		Return	Deed	Plat	Comp.	Used
						275			24 37
Subdivision					Block	Lot	Plat Book	Page	

Brief Legal Description: N. of Sumpter Rd.



Name On Return:	MAP OLD: 1509	BLOCK	PAR 001	SUB H	15-9		14
Name On Deed:	NEW: 1506		Photo 196	Call No.	Map	Block	Parcel

Property Address:	Property Acquired From:
-------------------	-------------------------

Acquired By:	Deed <input type="checkbox"/> Will <input type="checkbox"/>	Approximate Date Acquired:	Recorded Yes <input type="checkbox"/> No <input type="checkbox"/>	D.B. <input type="checkbox"/> Pg. <input type="checkbox"/>	Size: (Dim. or Ac.)
--------------	---	----------------------------	---	--	---------------------

Bounded By:	N.	S.	E.	W.
-------------	----	----	----	----

Date	Grantor (From)	Grantee (To)	D.B.	Pg.	Type	W.D.Cons.
9/78	J.C. ^f MACAULAY, BOBBIE	HOLLIS ^f NEWBERRY, CLARA D.	245	573	W	?
3/7/02	CLARA D. NEWBERRY, HOLLIS	PUTNAM, ROGER	5945	94	W/P	187. ⁰⁰

City	G.M.D.	L.D.	L.L.	Dimensions	Acreage				
					Return	Deed	Plat	Comp.	Used
		15	1081						3.75
Subdivision					Block	Lot	Plat Book	Page	

Brief Legal Description:



Name On Return:

Photo	Call No.

15-9		1H
Map	Block	Parcel

Name On Deed:

Property Address:

Property Acquired From:

Acquired By:	Deed Will	Approximate Date Acquired:	Recorded Yes No	D.B. Pg.	Size (Dim. or Ac.)
--------------	-----------	----------------------------	-----------------	----------	--------------------

Bounded By:	N.	S.	E.	W.
-------------	----	----	----	----

Date	Grantor (From)	Grantee (To)	D.B.	Pg.	Type	W.D.Cons.
5-3-74	PRICHETT, DALLAS	MACUALY, J.C. & Bobby	167	181	W	—
75	"	"	188	145	DOC	—
75	List Floyd	"	184	144	QLP	—

City	G.M.D.	L.D.	L.L.	Dimensions	Acreage				
					Return	Deed	Plat	Comp.	Used
	890	15	1081			3 3/4			3.75

Subdivision	Block	Lot	Plat Book	Page

Brief Legal Description:



D-1 out 1


Name On Return:	MAP OLD: 1509	BLOCK	PAR 001	SUB E	15-9	1E	
Name On Deed:	NEW: 1506		Photo 197	Call No.			Map

Property Address:			Property Acquired From:			
Acquired By:	Deed Will	Approximate Date Acquired:	Recorded Yes No	D.B. Pg.	Size: (Dim. or Ac.)	
Bounded By:	N.	S.	E.	W.		

Date	Grantor (From)	Grantee (To)	D.B.	Pg.	Type	W.D.Cons.
72	PRITCHETT, DALLAS	COLLINGS, JOSEPH A. + SUZANNE	131	107	W/D	200

City	G.M.D.	L.D.	L.L.	Dimensions	Acreage				
		15	1081	209 X 209	Return	Deed	Plat	Comp.	Used
						1.0			
Subdivision					Block	Lot	Plat Book	Page	

Brief Legal Description:



Property Acquired From:
Acct. No.

Photo	Call No
-------	---------

15N06		198
Map	Block	Parcel

Date	Grantor (From)	Grantee (To)	D.B.	Pg.	Type	W.D. Cons
2/23/07	COOK, JAMES CLINTON	LUCERO, PAUL	9592	75	WD	114.50

City	G.M.D.	L.D.	L.L.	Dimensions	Acreage				
					Return	Deed	Plat	Comp.	Used
		15	1081						

Subdivision	Block	Lot	Plat Bk.	Page

Brief Legal Description



Name On Return: Rt. 1 W MAP: BLOCK PAR SUB
 OLD: 1509 002
 Name On Deed: KING, L NEW: 1506 198

FD-1 2
15-9 2
 Map Block Parcel 2

Property Address: 5/ OF BASCOMB RD. Property Acquired From:
 Acquired By: Deed Will Approximate Date Acquired: Recorded Yes No D.B. Pg. Size: (Dim. or Ac.)
 Bounded By: N. S. E. W.

Date	Grantor (From)	Grantee (To)	D.B.	Pg.	Type	W.D. Cons.
6/12/69	Pritchett, Dallas		101	379	WD	?
4/20/74	" "	King, David & Joan	162	510	W	4°
8/24/08	King, David & Joan	Cook, James Clinton	3272	315	WD	67.25

City	G.M.D.	L.D.	L.L.	Dimensions	Acreage				
					Return	Deed	Plat	Comp.	Used
	890	15	1081	210x210					1.5
Subdivision					Block	Lot	Plat Book	Page	

Brief Legal Description: LOT LL 1081 LD15

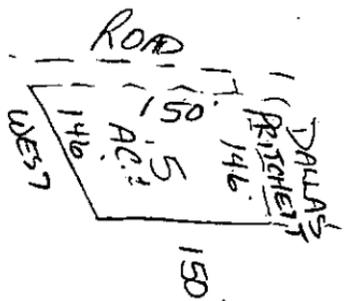


Property
 Acquired From: 15
 Acct. No.

MAP BLOCK PAR SUB -
 OLD: 1509 002 A
 NEW: 1506 199

15-9		2A
Map	Block	Parcel

Date	Grantor (From)	Grantee (To)	D.B.	Pg.	Type	W.D. Cons	
8/85	DAVID & KING, JOAN	KING, JEFFREY DAVID	476	288	W/D	1.00	
8-87	KING, JEFFREY DAVID	STRICKLAND, RUBY LEE	673	262	W	1.00	
7/24/98	ESTATE STRICKLAND, RUBY LEE	BAILEY, JOSEPH T. & HASTY, WILLIAM G. III	3222	80	EX'S DEED	44.00	
10/27/99	BAILEY, JOSEPH T. & HASTY, WILLIAM G. III	POTENTIAL PROPERTIES, LLC	3878	49	W/D	-0-	
10/19/06	POTENTIAL PROPERTIES, LLC	BAILEY, JOSEPH T.	9199	51	W/D	2TRACTS -0-	
10/19/06	BAILEY, JOSEPH T.	RIVERPATH PROPERTIES, LLC	9199	53	W/D	2TRACTS -0-	
City		G.M.D.	L.D.	L.L.	Dimensions	Acreage	
			15	1081		Return	Deed
							.5
Subdivision		Block	Lot	Plat	Bk.	Page	
Brief Legal Description							



1081 | 1082

Property Acquired From:	MAP BLOCK PAR SUB OLD: 1509 001 M	15-9		1M
Acct. No.	NEW: 1506	Photo 200	Call No	Map Block Parcel

Date	Grantor (From)	Grantee (To)	D.B.	Pg.	Type	W.D. Cons																												
4/84	HENRY, CARL D.	OGLESBY, DALE G.	415 398	586 94	W) W)	60 ⁰⁰																												
9/30/95	OGLESBY, C. LEWIS & DALE G.	LUKITSCH, STEPHANIE	2187	230	W/D	70.00																												
4/29/99	Lukitsch, Stephanie	Akvan, Andrea Denise & H&P N.	3633	315	INT. W/D	125.00																												
<table border="1"> <tr> <td>City</td> <td>G.M.D.</td> <td>L.D.</td> <td>L.L.</td> <td>Dimensions</td> <td colspan="2">Acreage</td> </tr> <tr> <td></td> <td></td> <td>15</td> <td>1081</td> <td></td> <td>Return</td> <td>Deed</td> </tr> <tr> <td></td> <td></td> <td></td> <td></td> <td></td> <td>Plat</td> <td>Comp.</td> </tr> <tr> <td></td> <td></td> <td></td> <td></td> <td></td> <td>Used</td> <td></td> </tr> </table>							City	G.M.D.	L.D.	L.L.	Dimensions	Acreage				15	1081		Return	Deed						Plat	Comp.						Used	
City	G.M.D.	L.D.	L.L.	Dimensions	Acreage																													
		15	1081		Return	Deed																												
					Plat	Comp.																												
					Used																													
Subdivision					Block	Lot	Plat Bk. Page																											
Brief Legal Description 1984 heads mention Tract 2 as being lot 67 Victoria Sub.																																		



Name On Return:

Photo Call No.

15-9 Map Block Parcel 1M

Name On Deed:

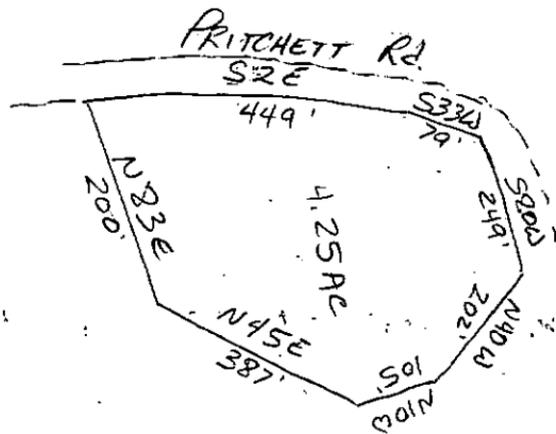
Property Address:

Property Acquired From: 1D

Acquired By: Deed Will Approximate Date Acquired: Recorded Yes No D.B. Pg. Size (Dim. or Ac.)

Bounded By: N. S. E. W.

Date	Grantor (From)				Grantee (To)				D.B.	Pg.	Type	W.D. Cons.	
5/79	HENRY, ANNE W.				HENRY, CARL D.				268	175	W	-0-	
12/80	HENRY, CARL D.				SWEAT, VERLIN JR.				297	322	W	56 ⁰⁰	
12/81	SWEAT, VERLIN JR.				HENRY, CARL D.				314	500	W	56 ⁰⁰	
	City	G.M.D.	L.D.	L.L.	Dimensions				Acreage				
			15	1081					Return	Deed	Plat	Comp.	Used
										4.23			4.46
Subdivision								Block	Lot	Plat Book	Page		
Brief Legal Description:													



Spec. 4/22/98

Property Acquired From:
Acct.

Photo	Call No
-------	---------

15-6		201
Map	Block	Parcel

Date	Grantor (From)	Grantee (To)	D.B.	Pg.	Type	W.D. Cons
6/15/94	Brown, Wilma Noreen	Martha Frances Bolding and Cam Bolding CAM BOLDING, MARTHA L	3081	801	WD	52.00
5/23/07	DECEASED BOLDING, CAM	BOLDING, MARTHA FREDERICK	9756	286		-0-

City	G.M.D.	L.D.	L.L.	Dimensions	Acreage .75				
		15	1081		Return	Deed	Plat	Comp.	Used

Subdivision	Block	Lot	Plat Bk.	Page
			8	23

Brief Legal Description



Name On Return:

Name On Deed:

Property Address:

Acquired By: Deed Will

Approximate Date Acquired:

Recorded Yes No

D.B. Pg.

Size: (Dim. or Ac.)

Bounded By:

N.

S.

E.

W.

MAP BLOCK PAR SUB
 OLD: 15-9 1 F
 NEW: 1506 201

FD-1
 15-9 1 F
 Map Block Parcel

Acquired From:

Date	Grantor (From)	Grantee (To)	D.B.	Pg.	Type	W.D. Cons.
5/21/73	PRITCHETT, DALLAS	SIMPSON, CLAUDE E + SHARON T.	142	371	w/d	1 ⁸⁰
12/30/92	SIMPSON, CLAUDE E	SIMPSON, SHARON TERESA	1374	95	De	-0-
5/31/94	Simpson, Sharon Teresa	Brown, Wilma Noreen	1925 1849	99 83	Re-Recorded WD	30 ⁰⁰

REC. 1-15-93

City	G.M.D.	L.D.	L.L.	Dimensions	Acreage				
		15	1081		Return	Deed	Plat	Comp.	Used
						.75			.75
Subdivision					Block	Lot	Plat Book	Page	
							8	23	

Brief Legal Description:



Name On Return:

Name On Deed:

Property Address:

Property Acquired From:

Acquired By: Deed Will

Approximate Date Acquired:

Recorded Yes No

D.B. Pg.

Size: (Dim. or Ac.)

Bounded By:

N.

S.

E.

W.

MAP	BLOCK	PAR	SUB
OLD: 1509		001	G
NEW: 1506		202	

FD-1

15-9		1 E
Map	Block	Parcel

Date	Grantor (From)	Grantee (To)	D.B.	Pg.	Type	W.D. Cons.						
10/15/73	PITCHETT, DALLAS	LIST, Floyd	150	512	W/D	9 ⁰⁰						
10/79	LIST, Floyd	COOK, JAMES M. & JUDY H.	275	24	W	-0-						
8/25/00	COOK, JAMES M.	COOK, JUDY H.	4279	467	QC	-0-						
	City	G.M.D. L.D. L.L.	Dimensions				Acreage					
							Return	Deed	Plat	Comp	Used	
								4			4	
	Subdivision						Block	Lot	Plat Book	Page		
Brief Legal Description:												



Property Acquired From:	MAP BLOCK	PAR SUB
Acct. No. <i>676</i>	OLD: 1509	023 A
<i>P. H. Forrest</i>	NEW: 1506	Photo Call No
		206

<i>15-9</i>		<i>23A</i>
Map	Block	Parcel

Date	Grantor (From)	Grantee (To)	D.B.	Pg.	Type	W.D. Cons
<i>11-19-86</i>	<i>Cochran Rita R.</i>	<i>Rita Roberts Cochran Cochran, Roger Arthur E</i>	<i>583</i>	<i>319</i>	<i>WD</i>	<i>-0-</i>
<i>3/31/92</i>	<i>Rita Roberts Cochran Cochran, Roger Arthur</i>	<i>Cochran, Roger Arthur</i>	<i>182</i>	<i>174</i>	<i>DC</i>	<i>87</i>
<i>7-31-92</i>	<i>Cochran, Roger Arthur</i>	<i>Susan D. Wall, Robert W., Jr.</i>	<i>1258</i>	<i>8</i>	<i>WD</i>	<i>87²⁰</i>

City	G.M.D.	L.D.	L.L.	Dimensions	Acreage				
		<i>15</i>	<i>1295</i>		Return	Deed	Plat	Comp.	Used

Subdivision	Block	Lot	Plat Bk.	Page
<i>Lake Forrest Unit III</i>	<i>A</i>	<i>11</i>	<i>10</i>	<i>154</i>

Brief Legal Description



Name On Return:

Name On Deed:

Property Address:

Property Acquired From:

Photo	Call No.

FD-1

15-9		23A
Map	Block	Parcel

Acquired By:	Deed Will	Approximate Date Acquired:	Recorded Yes No	D.B. Pg.	Size: (Dim. or Ac.)
--------------	-----------	----------------------------	-----------------	----------	---------------------


Bounded By:	N.	S.	E.	W.
-------------	----	----	----	----

Date	Grantor (From)	Grantee (To)	D.B.	Pg.	Type	W.D.Cons.
10/14/74	DEAN, Charles R.	Kyle, SUSAN A.	171	1	W	40 ²⁰
3-11-80	Kyle, Susan A.	Lynott, James F. Dory K.	300	380	WD	34.70
3-30-84	^{Dory K.} Lynott, James F. +	Cochran, Rita B.	391	622	W	81 ⁰⁰

City	G.M.D.	L.D.	L.L.	Dimensions	Acreage <i>plus ac.</i>				
					Return	Deed	Plat	Comp	Used
	890	15	1295						

Subdivision	Block	Lot	Plat Book	Page
LAKE FOREST UNIT III	A	11	10	154

Brief Legal Description:



Property
 Acquired From: *New*
 Acct. No.

MAP BLOCK PAR SUB
 OLD: 1509 023 C
 NEW: 1506 207

<i>15-9</i>		<i>23C</i>
Map	Block	Parcel

Date	Grantor (From)	Grantee (To)	D.B.	Pg.	Type	W.D. Cons
<i>7/89</i>	<i>CASH, HARVEY Corp.</i>	<i>LAKE FORREST HOMEOWNERS ASSOC. 90 WAYNE HOLDER</i>	<i>805</i>	<i>241</i>	<i>OC</i>	<i>-0-</i>
<i>10-89</i>	<i>Federal Deposit Ins.</i>	<i>Lake Tarn Lakelet Owners Association</i>	<i>831</i>	<i>50</i>	<i>OC</i>	<i>1</i>

City	G.M.D.	L.D.	L.L.	Dimensions	Acreage <i>8.99 AC.</i>				
		<i>15</i>	<i>1895</i>		Return	Deed	Plat	Comp.	Used
						<i>95</i>			<i>95</i>

Subdivision	Block	Lot	Plat	Bk.	Page
<i>LAKE FORREST LAKE AREA ONLY</i>				<i>14</i>	<i>171</i>

Brief Legal Description



FD-1

Name On Return:	MAP OLD: 1509	BLOCK	PAR 024	SUB B	15-9	24B
Name On Deed:	NEW: 1506		208		Map	Block Parcel
Property Address:			Property Acquired From:			
Acquired By:	Deed Will	Approximate Date Acquired:	Recorded Yes No	D.B. Pg.	Size: (Dim. or Ac.)	
Bounded By:	N.	S.	E.	W.		

Date	Grantor (From)	Grantee (To)	D.B.	Pg.	Type	W.D. Cons.
12/17/73	HARRIS, Mrs. M. F.	HARRIS, FRANK & HOLT, Mrs. Juanita	154	556	W	-
12/78	HARRIS, FRANK C. & HOLT, FRANK C. & HOLT JUANITA	ROBERT W. & JAMES, CATHERINE M.	252	859	W	49 ⁵⁰ tract

City	G.M.D.	L.D.	L.L.	Dimensions	Acreage 7.25 AC				
	890	15	1226		Return	Deed	Plat	Comp.	Used
Subdivision					Block	Lot	Plat Book	Page	
								?	?
Brief Legal Description: survey By Sinn 9/71									



Property Acquired From:
Acct. No. <u>208</u>

Photo	Call No
-------	---------

<u>15-6</u>		<u>208A</u>
Map	Block	Parcel


Date	Grantor (From)	Grantee (To)	D.B.	Pg.	Type	W.D. Cons
<u>1/26/96</u>	<u>JAMES, CATHERINE M.</u>	<u>JAMES, ROBERT M.</u>	<u>2088</u>	<u>126</u>	<u>PL</u>	<u>-0-</u>

City	G.M.D.	L.D.	L.L.	Dimensions	Acreage				
		<u>15</u>	<u>1276</u>		Return	Deed	Plat	Comp.	Used
								<u>6.02</u>	<u>6.02</u>

Subdivision	Block	Lot	Plat Bk.	Page

Brief Legal Description

HP.




Name On Return: **Rt 3** OLD: 1509 MAP BLOCK PAR SUB 019
 Name On Deed: **MILLWIC** NEW: 1506 209

FD-1 19
15.9 19
 Map Block Parcel

Property Address: **N/S SR92** Property Acquired From:
 Acquired Deed: _____ Will: _____ Approximate Date Acquired: _____ Recorded Yes: _____ No: _____ D.B. _____ Pg. _____ Size: (Dim. or Ac.)
 Bounded By: N. S. E. W.

Date	Grantor (From)	Dimensions			Grantee (To)	D.B.	Pg.	Type	W.D. Cons.	
7/21/56	GIBSON, Fred J.					37	487	WD		
1992	WEIHE, Ralph				WEIHE, MARY M.	129	78	WD		
76	Weike, Ralph & Mary				CAVES, EARL & KATHRYN	195	304	W		
	City	G.M.D.	L.D.	L.L.	Dimensions	Acreage				
		090	15	1223	*1.22 AC +3AC	Return	Deed	Plat	Comp.	Used
							20		7	7
	Subdivision				Block	Lot	Plat Book	Page		
		4.43								
Brief Legal Description: 1.27 AC LL 1223 LD 15 *1.081 AC ± USED FOR										
R/W PER 2004 DEED 7140-282. 9/13/04										



LL1223

13 40

Name On Return: MB

244	68
Photo	Call No.

Map	Block	Parcel

Name On Deed: Millwood, Kan

Property Address: 243 Benworth

Property Acquired From: Mrs. Gibson

Acquired By: Deed Will

Approximate Date Acquired:

Recorded Yes No

D.B. Pg.

Size: (Dim. or Ac.) 20 ac. +

Bounded By:

N Earl Millwood S. Hwy 92

E. Richardson W. DeLoergard

Date	Grantor (From)	Grantee (To)	D.B.	Pg.	Type	W.D. Cons.
7/21/56	Gibson, Fred J.	Millwood, Roy T.	37	487	WD	2 ²⁰ IRs

City	G.M.D.	L.D.	L.L.	Dimensions	Acreage				
					Return	Deed	Plat	Comp.	Used
		15	1223						

Subdivision	Block	Lot	Plat Book	Page

Brief Legal Description:

37-487

20ae LL 1223 15th LD

bounded on S by Hwy 92
or Albernard. W by

W line of LL 1223

prop of Henry Powers,

N by N line LL 1223

of Earl Mlesand.

E by LL 1223 & John Bonnet

2010
3.196

10.266


14.187⁶⁹
10.266

4.434

Property Acquired From: 191 MAP OLD: 1509 BLOCK PAR SUB 019 B
 Acct. No. NEW: 1506 210

15-9		19B
Map	Block	Parcel

Date	Grantor (From)	Grantee (To)	D.B.	Pg.	Type	W.D. Cons
2/84	EARL H. & KATHARUN H. CAPE	RALPH C. & MARY M. WEIHE	383	569	W	5 ⁰⁰
12-22-86	Mary M. executrix Weihe, Ralph C.	Weihe, Mary M.	588	699	-	-0-
12-22-86	Weihe, Mary M.	Dennis, Jerry R. Howell, Linn H.	588	702	WD	110. ⁰⁰
10/17/96	DENNIS, JERRY HOWELL, LINN H.	DIMPLE CHADWICK, LAMAR	2420	310	W/D	175. ⁰⁰
10/11/96	DIMPLE CHADWICK, LAMAR	MAR/KA ENTERPRISES, LLC	2524	91	W/D	175. ⁰⁰
1/29/04	MAR/KA ENTERPRISES, LLC	SUSAN NORMAN DUNCAN, JERALD DWAYNE	16869	240	WD	204. ⁰⁰
City		G.M.D.	L.D.	L.L.	Dimensions	Acreage
			15	1223	*1.37AC	1.48AC
Subdivision			Block	Lot	Plat Bk.	Page
				TRACT 92 B		
Brief Legal Description *0.11AC USED FOR R/W PER DEED 5340/233 - 1/7/03						



Property
 Acquired From:
 Acct. No.

MAP BLOCK PAR SUB
 OLD: 1509 019 A
 NEW: 1506 211

15-9		19A
Map	Block	Parcel

Date	Grantor (From)	Grantee (To)	D.B.	Pg.	Type	W.D. Cons
10/84	WEIHE, RALPH C. ^{estate}	WEIHE, MARY M.	424	298	TRD	-0-
10/84	WEIHE, MARY M.	McABEE, PAUL	424	300	W	48 ⁰⁰
7-87	McAbee, Rebecca	McAbee, Paul M.	651	80	QC	-0-
9/3/92	McABEE, PAUL	McABEE, PAUL M. ^{BEVERLY P.}	1290	19a	W	-0-
1/23/95	McABEE, BEVERLY	McABEE, PAUL M.	2426	62	QC	10.00

RES. 6/27/96

City	G.M.D.	L.D.	L.L.	Dimensions	Acreage	7.67 AC.			
		15	1223	*1.57 AC.	Return	Deed	Plat	Comp.	Used
Subdivision					Block	Lot	Plat Bk.	Page	
						TRACT 92C			
Brief Legal Description * 0.10 AC. USED FOR R/W PER 2002 DEED 5731/23-3/18/03									



Name On Return:

Photo	Call No.

15-9		79A
Map	Block	Parcel

Name On Deed:

Property Address:

Property Acquired From:

Acquired By:	Deed Will	Approximate Date Acquired:	Recorded Yes No	D.B. Pg.	Size (Dim. or Ac.)
--------------	-----------	----------------------------	-----------------	----------	--------------------

Bounded By:	N.	S.	E.	W.
-------------	----	----	----	----

Date	Grantor (From)	Grantee (To)	D.B.	Pg.	Type	W.D. Cons.
	MILLWOOD, Ray T.	WEINE, RALPH C. & MARY M.	137	487		
2/84						
2/84	CAVES, EARL H. & KATHRYN H.	WEINE, RALPH C. & MARY M.	383571	W	5 ⁰⁰	
	City	G.M.D.	L.D.	L.L.	Dimensions	1.67 AC. Acreage 7.43 AC
			15	1123		Return Deed Plat Comp Used
	Subdivision	Block	Lot	Plat Book	Page	
Brief Legal Description:						

BY
Bour

Contic


Name On Return:	MAP OLD: 1509	BLOCK	PAR 006	SUB E	15-9		6E
Name On Deed:	NEW: 1506		Photo 212	Call No	Map	Block	Parcel

Property Address:	Property Acquired From:						
Acquired By:	Deed Will	Approximate Date Acquired:	Recorded Yes No	D.B.	Pg.	Size: (Dim. or Ac.)	
Bounded By:	N.	S.	E.	W.			

Date	Grantor (From)	Grantee (To)	D.B.	Pg.	Type	W.D. Cons.
10/82	SMITH, TOM C.	WALDROP, HILDA ^{S.T.}	330	391	W	23 ⁰⁰
2/18/99	ESTATE WALDROP, HILDA JEAN W.	WALDROP, S.T.	3511	349	W/D	-0-

City	G.M.D.	L.D.	L.L.	Dimensions	Acreage				
		15	1151		Return	Deed	Plat	Comp.	Used
						12.21			12.21
Subdivision					Block	Lot	Plat Book	Page	
							21	43	

Brief Legal Description:



Property Acquired From: <u>15-9-10</u> MAP <u>1509</u> BLOCK	PAR <u>006</u> SUB <u>G</u>
Acct. No.	Photo <u>213</u> Call No
NEW: 1506 213	

<u>15-9</u>		<u>106</u>
Map	Block	Parcel

Date	Grantor (From)	Grantee (To)	D.B.	Pg.	Type	W.D. Cons
7/91	SMITH, JACK DAVID	THOMPSON, JUDY GAIL	1032	335	W	50.00
8/91	SUNCRAFTERS, INC	" " "	1035	58	W	2.00
1/17/92	" "	" " "	1117	224	W	2.00
6/28/96	THOMPSON, JUDY GAIL	HAGAMAN, PHILIP B.	2438	63	W/D	124.00

City	G.M.D.	L.D.	L.L.	Dimensions	Acreage <u>5.45 AC</u> <u>5.6 AC</u>				
					Return	Deed	Plat	Comp.	Used
		<u>15</u>	<u>1151</u>	<u>5.65 AC</u>		<u>53</u>			
Subdivision					Block	Lot	Plat	Bk.	Page
						<u>PT OF</u> <u>TO ALSO</u>			
Brief Legal Description					<u>E 1/2 OF LOT 10</u> <u>OF SAVANNAH PLACE</u>				



Name On Return:	MAP OLD: 1509	BLOCK	PAR 006	SUB B	15-9		6B
Name On Deed:	NEW: 1506		Photo 214	Call No.	Map	Block	Parcel


Property Address:	Property Acquired From:				
Acquired By:	Deed Will	Approximate Date Acquired:	Recorded Yes No	D.B. Pg.	Size: (Dim. or Ac.)
Bounded By:	N.	S.	E.	W.	

Date	Grantor (From)	Grantee (To)	D.B.	Pg.	Type	W.D.Cons.
10-28-77	Smith, Jack D. & Mitt, Harold	Smith, Tom C.	229	387	W	-0-
4/78	SMITH, TOM C.	SMITH, JACK D.	239	823	W	-0-

City	G.M.D.	L.D.	L.L.	Dimensions	2.7 AC	Acreage 8 AC ±			
		15	1151		Return	Deed	Plat	Comp.	Used
						9 AC ±			9 ±

Subdivision	Block	Lot	Plat Book	Page

Brief Legal Description:



Property Acquired From:
Acct. No.

Photo	Call No
-------	---------

15N06		215
Map	Block	Parcel

Date	Grantor (From)	Grantee (To)	D.B.	Pg.	Type	W.D. Cons
7/9/01	CARPENTER, JOYCE L.	MACDONALD, LOWELL J.	4665	452	Q/C	CO

City	G.M.D.	L.D.	L.L.	Dimensions	Acreage				
		15	1151		Return	Deed	Plat	Comp.	Used

Subdivision	Block	Lot	Plat Bk.	Page

Brief Legal Description




Property Acquired From:	MAP OLD: 1509	BLOCK	PAR 005	SUB
Acct. No.	NEW: 1506	Photo 215	Call No	

15-9		5
Map	Block	Parcel

Date	Grantor (From)	Grantee (To)	D.B.	Pg.	Type	W.D. Cons
2-3-86	Howard, Horace JR.	Howard, Gary K. Joyce Lynn D. E.	508	304	W/D	2.00
5/90	HOWARD, GARY K. JOCELYNE D.	VELVERTON, HELEN	900	78	W	48.00
8/19/08	Yelverton, Helen	MacDonald, Scott E.	3257	329	W/D	65.00
8/1/00	MACDONALD, SCOTT E.	COUNTRYWIDE HOME LOANS INC.	4260	59	DUP	64.30
8/1/00	COUNTRYWIDE HOME LOANS INC.	FEDERAL NATIONAL MORTGAGE ASSOCIATION	4260	62	SPEL. W/D	64.30
10/6/00	FEDERAL NATIONAL MORTGAGE ASSOCIATION	CARPENTER, JOYCE L.	4665	448	P/C	66.40
City		G.M.D.	L.D.	L.L.	Dimensions	Acreage
			15	1151		
Subdivision			Block	Lot	Plat Bk.	Page
Brief Legal Description						

REL 7/19/01



FD-1 5
 15-9 5
 Map Block Parcel

Name On Return: ~~Howard, Horace Jr.~~
~~Woodstock, Ga. R-1~~
 Name On Deed:

Photo Call No.

Property Address: S/ OF BASCOMB RD.

Property Acquired From:

Acquired By: Deed Will Approximate Date Acquired: Recorded Yes No D.B. Pg. Size: (Dim. or Ac.)

Bounded By: N. S. E. W.

Date	Grantor (From)	Grantee (To)	D.B.	Pg.	Type	W.D.	Cons.
12/7/67	HOWARD, HORACE JR.		93	482	WD	5	50
4-12-71	HOWARD, Horace, Jr.	SMITH, Margaret	112	319	WD	5	0%
9-3-74	Smith, Tom et al	HOWARD, Horace, Jr	169	528	WD	5	00
	City	G.M.D.	L.D.	L.L.	Dimensions	Acreage <u>2</u>	
	out	<u>890</u>	<u>15</u>	<u>1151</u>		Return <u>2</u>	Deed <u> </u> Plat <u> </u> Comp. <u>118</u> Used <u>18</u>
	Subdivision.		Block	Lot	Plat Book	Page	
	<u>2</u>						
Brief Legal Description: 78 AC LL 1151 LD 15							

1944

1. [Illegible]

2. [Illegible]

3. [Illegible]

4. [Illegible]

5. [Illegible]

6. [Illegible]

7. [Illegible]

8. [Illegible]

9. [Illegible]

10. [Illegible]

11. [Illegible]

12. [Illegible]

13. [Illegible]

14. [Illegible]

15. [Illegible]

16. [Illegible]

17. [Illegible]

18. [Illegible]

19. [Illegible]

20. [Illegible]

21. [Illegible]

22. [Illegible]

23. [Illegible]

24. [Illegible]

25. [Illegible]

26. [Illegible]

27. [Illegible]

28. [Illegible]

29. [Illegible]

30. [Illegible]

31. [Illegible]

32. [Illegible]

33. [Illegible]

34. [Illegible]

35. [Illegible]

36. [Illegible]

37. [Illegible]

38. [Illegible]

39. [Illegible]

40. [Illegible]

41. [Illegible]

42. [Illegible]

43. [Illegible]

44. [Illegible]

45. [Illegible]

46. [Illegible]

47. [Illegible]

48. [Illegible]

49. [Illegible]

50. [Illegible]

51. [Illegible]

52. [Illegible]

53. [Illegible]

54. [Illegible]

55. [Illegible]

56. [Illegible]

57. [Illegible]

58. [Illegible]

59. [Illegible]

60. [Illegible]

61. [Illegible]

62. [Illegible]

63. [Illegible]

64. [Illegible]

65. [Illegible]

66. [Illegible]

67. [Illegible]

68. [Illegible]

69. [Illegible]

70. [Illegible]

71. [Illegible]

72. [Illegible]

73. [Illegible]

74. [Illegible]

75. [Illegible]

76. [Illegible]

77. [Illegible]

78. [Illegible]

79. [Illegible]

80. [Illegible]

81. [Illegible]

82. [Illegible]

83. [Illegible]

84. [Illegible]

85. [Illegible]

86. [Illegible]

87. [Illegible]

88. [Illegible]

89. [Illegible]

90. [Illegible]

91. [Illegible]

92. [Illegible]

93. [Illegible]

94. [Illegible]

95. [Illegible]

96. [Illegible]

97. [Illegible]

98. [Illegible]

99. [Illegible]

100. [Illegible]

FD-1 units
 15-9
 Map Block Parcel
 SA

Name On Return:	MAP BLOCK PAR SUB OLD: 1509	005 A
Name On Deed:	NEW: 1506	Photo Call No. 216

Property Address:	Property Acquired From:				
Acquired By:	Deed Will	Approximate Date Acquired:	Recorded Yes No	D.B. Pg.	Size (Dim. or Ac.)
Bounded By:	N.	S.	E.	W.	

Date	Grantor (From)	Grantee (To)	D.B.	Pg.	Type	W.D. Cons.
7/2	Howard, Horace Jr.	Howard, Mrs. Ruby	730 32	603 39	W/D	100
10/21/06	HOWARD, MRS. RUBY	MANDUS, JOHN W.	9165	2162	DC	-0-

City	G.M.D.	L.D.	L.L.	Dimensions	Acreage				
		115	1151		Return	Deed	Plat	Comp.	Used
Subdivision					Block	Lot	Plat Book	Page	
							26	44	

Brief Legal Description: *Delmar Rd*
I think 84 deed 730/623 is probably meant as a corrective deed.



Name On Return:	MAP — BLOCK — PAR — SUB — OLD: 1509	006	F
Name On Deed:	NEW: 1506	Photo 217	Coll No.


15-9		6F
Map	Block	Parcel

Property Address:	Property Acquired From: <i>6B</i>			
Acquired By: Deed <input type="checkbox"/> Will <input type="checkbox"/>	Approximate Date Acquired:	Recorded Yes <input type="checkbox"/> No <input type="checkbox"/>	D.B. <input type="checkbox"/> Pg. <input type="checkbox"/>	Size: (Dim. or Ac.)
Bounded By: N.	S.	E.	W.	

Date	Grantor (From)	Grantee (To)	D.B.	Pg.	Type	W.D.Cons.
<i>1/82</i>	<i>SMITH JACK DAVID</i>	<i>HOWARD, TERRY G.</i>	<i>315</i>	<i>907</i>	<i>PC</i>	<i>-</i>

City	G.M.D.	L.D.	L.L.	Dimensions	Acreage				
					Return	Deed	Plat	Comp.	Used
		<i>15</i>	<i>1151</i>					<i>1</i>	<i>1 1/2</i>
Subdivision					Block	Lot	Plat Book	Page	

Brief Legal Description:




Property Acquired From: MAP BLOCK
 OLD: 1509
 Acct. No. NEW: 1506

PAR SUB
 006 1A
 Photo Call No
 218

15-9
 Map Block Parcel
 6A

Date	Grantor (From)	Grantee (To)	D.B.	Pg.	Type	W.D. Cons
4/90	HOWARD, HORACE JR	HOWARD, HAZEL W	865	593	QC	a
6/28/93	HOWARD, HORACE JR HAZEL W. &	JOHNS, JAN THOMAS	1517	157	WD	45.00
6/28/93	JOHNS, JAN THOMAS	HOWARD, HORACE JR	1517	157	WD	40.00
Error Corrected 6/27/00 HAZEL W. & this is S/D Not w/D						

City	G.M.D.	L.D.	L.L.	Dimensions	Acreage	Return	Deed	Plat	Comp.	Used
		15	1151		1 AC ± 1.8 AC ±					
Subdivision					Block	Lot	Plat	Bk.	Page	
Brief Legal Description *DEED NOT GOOD **ADJUSTED ACREAGE PER DEED										
1517/159										



FD-1

15-9		6A
Map	Block	Parcel

Name On Return: _____
 Name On Deed: _____

Photo	Call No.

Property Address: _____ Property Acquired From: _____

Acquired By: Deed Will Approximate Date Acquired: _____ Recorded Yes No D.B. _____ Pg. _____ Size (Dim. or Ac.) 173.599

Bounded By: N. _____ S. _____ E. _____ W. _____

Date	Grantor (From)	Grantee (To)	D.B.	Pg.	Type	W.D. Cons.
12/19/74	BAINES, KENNETH	SMITH, JACK D.	177	239	W	100
'76	SMITH, JACK D.	Howard, Horace Jr.	228 200	91 79	W W	1500 2
Howard, Horace Jr. Howard, Horace Jr. 228 91 W 1500						

City	G.M.D.	L.D.	L.L.	Dimensions	Acreage 1/4 C. ±				
					Return	Deed	Plat	Comp.	Used
	890	15	1151	210 210 X 420				2	2
Subdivision					Block	Lot	Plat Book	Page	

Brief Legal Description: _____



Party
 Acquired From:
 Acct. No.

MAP BLOCK PAR SUB
 OLD: 1509 006 D
 NEW: 1506 219


15-9		6D
Map	Block	Parcel

Date	Grantor (From)	Grantee (To)	D.B.	Pg.	Type	W.D. Cons
7/91	JIM WALTER HOMES, ^{Jr.}	HOWARD, GARRY K.	2086 1057	76 267	Corr W	21. ⁰⁰
2/9/95	HOWARD, GARRY K.	BRIGATI, LOUIS	2025	303	W/D	48. ⁰⁰
3/10/95	BRIGATI, LOUIS	BRIGATI, ROBERT LOUIS	2054	233	W/D	50. ⁰⁰

City	G.M.D.	L.D.	L.L.	Dimensions	Acreage				
					Return	Deed	Plat	Comp.	Used
		15	1151			1			1±

Subdivision	Block	Lot	Plat Bk.	Page

Brief Legal Description



Name On Return:

Photo	Call No.

15-9		6D
Map	Block	Parcel

Name On Deed:

Property Address:

Property Acquired From:

Acquired By:	Deed <input type="checkbox"/> Will <input type="checkbox"/>	Approximate Date Acquired:	Recorded Yes <input type="checkbox"/> No <input type="checkbox"/>	D.B. <input type="checkbox"/> Pg. <input type="checkbox"/>	Size: (Dim. or Ac.)
--------------	---	----------------------------	---	--	---------------------


Bounded By:	N.	S.	E.	W.
-------------	----	----	----	----

Date	Grantor (From)	Grantee (To)	D.B.	Pg.	Type	W.D.Cons.
6/79	HOWARD, HORACE JR.	HOWARD, JERRY L. & DOROTHY A.	266	259	W	1 ⁰⁰
7/91	HOWARD, JERRY L. & DOROTHY A.	MID-STATE TRUST II	1026	228	DUP	1 ⁰⁰
7/91	MID-STATE TRUST II	JIM WALTER HOMES INC.	1044	278	W	-0-

City	G.M.D.	L.D.	L.L.	Dimensions	Acreage				
					Return	Deed	Plat	Comp.	Used
		15	1151			1		1.1	1 1/2

Subdivision	Block	Lot	Plat Book	Page

Brief Legal Description:



Property Acquired From:
Acct. No.

Photo	Call No
-------	---------

15N06		220
Map	Block	Parcel

Date	Grantor (From)	Grantee (To)	D.B.	Pg.	Type	W.D.Cons
8/24/04	SMITH, JACK D.	DEBRA E. SMITH, JACK D.	7325	446	DC	-0-

City	G.M.D.	L.D.	L.L.	Dimensions	Acreage 5 AC ±				
		15	1151		Return	Deed	Plat	Comp.	Used
Subdivision					Block	Lot	Plat Bk.	Page	

Brief Legal Description



FD-1

Name On Return:	MAP	BLOCK	PAR	SUB
	OLD: 1509		006	
Name On Deed:	NEW: 1506		Photo 220	Call No.

15-9		6
Map	Block	Parcel

Property Address:			Property Acquired From:		
Acquired By:	Deed _____ Will _____	Approximate Date Acquired:	Recorded Yes _____ No _____	D.B. _____ Pg. _____	Size: (Dim. or Ac.)
Bounded By:	N.	S.	E.	W.	

Date	Grantor (From)	Grantee (To)	D.B.	Pg.	Type	W.D. Cons.
10-29-77	Smith, Tom + Witt Harold	Smith, Jack D.	229	385	W	- 0 -
4/178	SMITH, JACK D.	SMITH, Tom C.	239	821	W	- 0 -
6/13/01	SMITH, Tom C. (ESTATE)	SMITH, JACK D.	4662	396	EXECS DEED	0
	City	G.M.D.	L.D.	L.L.	Dimensions	Acreage <u>3 AC ±</u>
			15 th	1151	*5 AC ±	Return Deed Plat Comp. Used
						145 AC ±
	Subdivision	Block	Lot	Plat Book	Page	
Brief Legal Description: * ADJUSTED ACREAGE PER 2001 DEED 4662/396 - 8/22/01						

BY
ROOM
BY
BY
BY
BY

2003
2003

2003
2003

2003

City

Name On Deed: Smith, Tom & Mrs. Tom
 Return: Woodstock, Ga. R-2

2-44 6
 Photo Call No.

FD-7
15-9 6
 Map Block Parcel

Name On Deed:

Property Address:

Property Acquired From:

Acquired By: Deed Will Approximate Date Acquired: Recorded Yes No D.B. Pg. Size: (Dim. or Ac.)

Bounded By: N. S. E. W.

Date	Grantor (From)	Grantee (To)	D.B.	Pg.	Type	W.D. Cons.
5-9-60	HYLTON, RALPH J.	SMITH, MARGARET	84	291	W/D	—
9-3-74	Smith, HAROLD & JACK	SMITH, TOM C.	169	499	W	—
9-3-74	Smith, Tom Tom C.	HITT, HAROLD C. SMITH, JACK D.	169	500	W/D	

City	G.M.D.	N.L.D.	L.L.	Dimensions	Acreage				
					Return	Deed	Plat	Comp.	Used
out	<u>800</u>	<u>15</u>	<u>1083</u> <u>1150</u>		<u>10</u>	<u>40</u>		<u>13</u>	<u>10</u>

Subdivision	Block	Lot	Plat Book	Page

Brief Legal Description: 40 AC 2L 1151 LD 15

14.5 AC ±
 * Tom Smith has life estate only.

DOANE LL1151

15TH

LD

Name On Return:

Name On Deed:

Photo	Call No.

Map	Block	Parcel

Property Address:

Property Acquired From:

Acquired By:	Deed ___ Will ___	Approximate Date Acquired:	Recorded Yes ___ No ___	D.B. ___ Pg. ___	Size: (Dim. or Ac.)
--------------	-------------------	----------------------------	-------------------------	------------------	---------------------

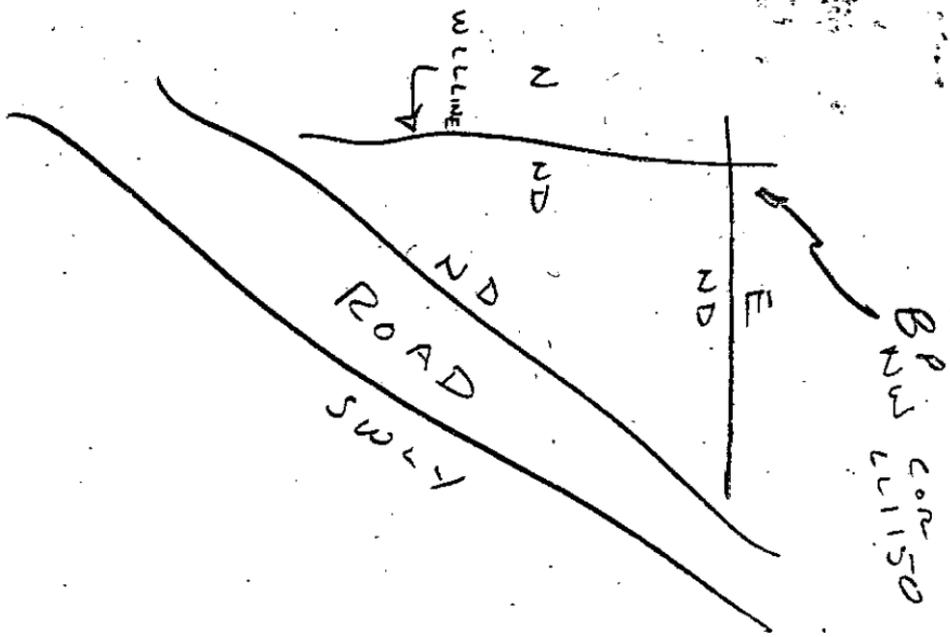
Bounded By:	N.	S.	E.	W.
-------------	----	----	----	----

Date	Grantor (From)	Grantee (To)	D.B.	Pg.	Type	W.D. Cons.
5-9-66	McCLURE, HANNAH	SMITH, MARGARET	84	290	w/d	—

City	G.M.D.	L.D.	L.L.	Dimensions	Acreage				
					Return	Deed	Plat	Comp.	Used
		15	1150						

Subdivision	Block	Lot	Plat Book	Page

Brief Legal Description:



2000

Property Acquired From:
 Acct. No.

MAP BLOCK PAR SUB
 OLD: 15-9 3 B
 NEW: 15-06 221

15-9		3B
Map	Block	Parcel

Date	Grantor (From)	Grantee (To)	D.B.	Pg.	Type	W.D. Cons
2/84	BARCOCK, ANN BRANDON	MILHOLLAND, LLOYD D HENRY, CARL DANNY	387	247	W	100 ⁰⁰
11/90	HENRY, CARL DANNY	MILHOLLAND, LLOYD D	924	145	QC	-0
9/91	MILHOLLAND, LLOYD D	HENRY, CARL DANNY	1055	71	QC	-0-
7/25/94	MILHOLLAND, LLOYD D	HENRY, CARL DANNY	1897	280	W/D	387.50
6/9/98	HENRY, CARL DANNY	SCHOOL SYSTEM	3159	33	W/D	1,383.60

City	G.M.D.	L.D.	L.L.	Dimensions	Acreage	Return	Deed	Plat	Comp.	Used
					38.37 AC ±					
XX 32.51 AC		15	1082	3128± 3356± 3256± 3450±						
Subdivision				XX 32.54 AC	Block	Lot	Plat	Bk.	Page	
XX .05 AC USED FOR R/W PER 2006 DEED 8773-340. 7/27/06				XX 30.11 AC 3275±				47	130	
Brief Legal Description: * PARCEL 4 COMBINED PER 1994 DEED 1897-280. 11-15-94										
* SEE DEED 2535-126 FROM THERESA ROBIN HENRY TO ANN B. HENRY ??? * PARCELS 226 & 227 COMBINED PER 1998 DEED 3159-33. 8/14/98										

The first part of the document discusses the importance of maintaining accurate records of all transactions. It emphasizes that every entry, no matter how small, should be recorded to ensure the integrity of the financial statements. This includes not only sales and purchases but also expenses and income. The document also highlights the need for regular reconciliation of bank statements and the company's records to identify any discrepancies early on.

In addition, the document provides a detailed breakdown of the accounting cycle, from identifying transactions to preparing financial statements. It explains how each step contributes to the overall accuracy and reliability of the financial data. The document also includes a section on the importance of internal controls, which are designed to prevent errors and fraud. It discusses various control measures such as segregation of duties, authorization requirements, and regular audits.

The document concludes by emphasizing the role of the accounting department in providing valuable insights into the company's financial performance. It states that accurate and timely financial information is essential for management decision-making and for meeting the needs of external stakeholders. The document also includes a list of references and a glossary of key accounting terms.

DUPLICATE

Property _____
 Acquired From: _____
 Acct. No. _____

MAP BLOCK PAR SUB
 OLD: 1509 003 B
 NEW: 1506 221

15-9		3B
Map	Block	Parcel

Date	Grantor (From)	Grantee (To)	D.B.	Pg.	Type	W.D. Cons
2/84		MILHOLLAND, LLOYD D. HENRY, CARL DANNY	387	247		100. ⁰⁰
11/90		MILHOLLAND, LLOYD D.	924	145		-0-
		HENRY, CARL DANNY	1055	71		-0-
7/25/94		HENRY, CARL DANNY	1897	280	W/D	387. ⁵⁰

City	G.M.D.	L.D.	L.L.	Dimensions	Acreage <u>32.75 AC ±</u>				
		15	1082	30.11 AC	Return	Deed	Plat	Comp.	Used

Subdivision	Block	Lot	Plat Bk.	Page

Brief Legal Description

Property Acquired From:
Aect. No. 221

Photo	Call No
-------	---------

15-6		221A
Map	Block	Parcel

Date	Grantor (From)	Grantee (To)	D.B.	Pg.	Type	W.D. Cons
7/25/94	HENRY, CARL DANNY	MILHOLLAND LLOYD D.	1897	278	QC	2 TRACTS - 0 -
5/7/03	MILHOLLAND, LLOYD D.	L.W. AYERS & EXCHANGOR STARKER SERVICES, INC., INTERMEDIARY	16145	56	W/D	35.00

City	G.M.D.	L.D.	L.L.	Dimensions	Acreage 0.84AC				
		15	1082		Return	Deed	Plat	Comp.	Used
						2.31			
Subdivision					Block	Lot	Plat Bk.	Page	
							47	130	
Brief Legal Description									



Property Acquired From: 221A
Acct. No.

Photo	Call No

15N06		221B
Map	Block	Parcel

Date	Grantor (From)	Grantee (To)	D.B.	Pg.	Type	W.D. Cons
11/21/02	MILHOLLAND, LLOYD D.	REVALEE M. AYERS, LONNIE W. $\frac{1}{2}$	5725	201	WD	270.00

City	G.M.D.	L.D.	L.L.	Dimensions	Acreage				
					Return	Deed	Plat	Comp.	Used
		15	1082			1.47	1.47		1.47

Subdivision	Block	Lot	Plat Bk.	Page
			37	2

Brief Legal Description



Property Acquired From: 15-67	MAP OLD: 1509	BLOCK	PAR 003	SUB E
Acct. No.	NEW: 1506		Photo 222	Call No


15-9		3E
Map	Block	Parcel

Date	Grantor (From)	Grantee (To)	D.B.	Pg.	Type	W.D.Cons
2/90	HENRY CARL D MILLHOLLAND, LLOYD D 1/2 Int	MILLHOLLAND, WAYNE E. SR 1/2 Int	854	473	W	20.00
3/91	MILLHOLLAND, WAYNE E. SR SARA B. (ESTATE)	MILLHOLLAND, SARA B.	9106	245	W	-0-
4/23/99	MILLHOLLAND, WAYNE E. SR	WALDROP, JOSEPH T.	3627	98	W/D	230.00
2/12/04	WALDROP, JOSEPH T.	WESTBROOK, ROBERT C.	6954	444	WD	266.00
3/5/07	WESTBROOK, ROBERT C. ESTATE	WESTBROOK, FRANCES GAIL	9449	312	Admis DEED	-0-

City	G.M.D.	L.D.	L.L.	Dimensions	Acreage				
					Return	Deed	Plat	Comp.	Used
		15	1082					1/2	

Subdivision	Block	Lot	Plat Bk.	Page
			38	147

Brief Legal Description



Property Acquired From: 15-6	MAP OLD: 1509	BLOCK	PAR 003	SUB C	15-9		3C
Acct. No.	NEW: 1506		223		Map	Block	Parcel

Date	Grantor (From)	Grantee (To)	D.B.	Pg.	Type	W.D. Cons	
6/89	HENRY, CARL D.	MIL HOLLAND, LLOYD D.	797	337	W	20.00	
2/91	MIL HOLLAND, LLOYD D.	LINDSEY, RONALD W.	900	169	QC	1.00	
3/91	LINDSEY, RONALD W.	LINDSEY, MARY M.	906	251	W	-0-	
11/?/92	LINDSEY, RONALD W. & MARY M.	LINDSEY, RONALD W.	1390	95	QC	-0-	
12/17/02	LINDSEY, RONALD W.	LINDSEY, MARY MARLENE	4947	227	QC	-0-	
8/15/02	LINDSEY, MARY MARLENE	HEILMANN, BEATE K. & NEWSON, STEPHEN R.	9974 5476	106 177	QC WD	225.00	
City		G.M.D.	L.D.	L.L.	Dimensions	Acreage	
			15	1082		Return	Deed
							Plat
							Comp.
							Used
Subdivision			Block	Lot	Plat Bk.	Page	
Brief Legal Description							

REC 11/10/02 THINK 2-10-93



Property

Acquired From: 15-9

Acct. No.

TRACT MAP BLOCK

OLD: 150933

NEW: 1506

PAR SUB


003 D

Photo Call No

224

15-9		3d
Map	Block	Parcel

Date	Grantor (From)	Grantee (To)	D.B.	Pg.	Type	W.D. Cons			
7/89	HENRY, CARL DANNY	MILHOLLAND, LLOYD D.	8000	41	W	35.00			
<p>FOR 92 TAX DELETE & COMBINE WITH PER 1991 DATED 10/14/91 3B</p>									
City	G.M.D.	L.D.	L.L.	Dimensions	Acreage				
		15	1082		Return	Deed	Plat	Comp.	Used
						1.47			
Subdivision				Block	Lot	Plat Bk.	Page		
Brief Legal Description									



Property
Acquired From:
Acct. No.

MAP BLOCK PAR SUB
 OLD: 15-9 4
 NEW: 15-06 225
 Call No

15-9 4
 Map Block Parcel

Date	Grantor (From)	Grantee (To)	D.B.	Pg.	Type	W.D. Cons
2/84	POORE, COLA R. 31	MILHOLLAND, LLOYD D HENRY, CARL DANNY	386	580	W	22-50
9/91	MILHOLLAND, LLOYD D	HENRY, CARL DANNY	1055	71	QC	-0-
<p>DELETE WITH 3B PER 1994 DEED 11/15/94</p>						
City		G.M.D.	L.D.	L.L.	Dimensions	Acreage
			15	1082		1.381
Subdivision			Block	Lot	Plat Bk.	Page
Brief Legal Description						



Name On ~~Wallace, Mrs. A.J.~~
 Return: ~~299 Bellvue Dr. S.E. Marietta, Ga.~~

2-44 3
 Photo Call No.

FD-1
 15.9 4
 Map Block Parcel

Name On ~~Rt 41~~
 Deed: ~~WOODSTOCK, GA.~~

Property Address: ~~ON BASCOMB RO.~~

Property Acquired From:

Acquired By: Deed Will Approximate Date Acquired: Recorded Yes No D.B. Pg. Size: (Dim. or Ac.)

Bounded By: N. S. E. W.

Date	Grantor (From)	Grantee (To)	D.B.	Pg.	Type	W.D. Cons.
3/2/61	Wallace, D.C.	Wallace, A.J.	61	465	WD	

1-11-71	WALLACE, Mrs. A.J.	POORE, L.D. & Lola.	110	444	WD	5.00/yr.
---------	--------------------	---------------------	-----	-----	----	----------

11/82	POORE, L.D. <i>subtle</i>	POORE, COLA A.	333	630	<i>Exec. deed</i>	-0-
-------	---------------------------	----------------	-----	-----	-------------------	-----

City	G.M.D.	L.D.	L.L.	Dimensions	Acreage				
					Return	Deed	Plat	Comp.	Used
out	890	15	1082		4	4		4	4

Subdivision	Block	Lot	Plat Book	Page

Brief Legal Description: 4 AC LL 1082 LD 15

61-465

LL1082 15- $\frac{+L}{L0}$

NE/COE bounded on W

AS by W. A. McClure

E HERMAN Kogrendall,

and by Clayton prop.

221077, 1082

1520

Name On Return:

2-44	3
Photo	Call No.

Map	Block	Parcel

Name On Deed: *Wallace, Mrs. Arthur*

Property Address: *Rt. 1 Bascomb Rd*

Property Acquired From:

Acquired By: Deed Will Approximate Date Acquired: Recorded Yes No D.B. Pg. Size: (Dim. or Ac.) *4 ac. ±*


Bounded By: N. S. E. W.

Date	Grantor (From)	Grantee (To)	D.B.	Pg.	Type	W.D. Cons.
			<i>62</i>	<i>465</i>		

City	G.M.D.	L.D.	L.L.	Dimensions	Acreage				
					Return	Deed	Plat	Comp.	Used

Subdivision	Block	Lot	Plat Book	Page

Brief Legal Description:




Property Acquired From: 15-9 - OLD: 41509	MAP BLOCK PAR SUB
Acct. No. NEW: 1506	003 F Photo 226 Call No

15-9		3F
Map	Block	Parcel

Date	Grantor (From)	Grantee (To)	D.B.	Pg.	Type	W.D. Cons
3/90	MILHOLLAND, LEON D	HENRY, CARL DANNY	859	598	W	-0-
5/91	HENRY, CARL DANNY	HENRY, CARL DANNY ANN B.	998	33	W	-0-
6/9/98	HENRY, CARL DANNY ESTATE	CHEROKEE COUNTY SCHOOL SYSTEM	3159	33	W/D	3 PARCELS 1,383.60
<p>DELETE With 221 PE DEED 3/59-33 8/11/98</p>						

City	G.M.D.	L.D.	L.L.	Dimensions	Acreage				
					Return	Deed	Plat	Comp.	Used
		15	1082			1.53			
Subdivision					Block	Lot	Plat Bk.	Page	

Brief Legal Description: SEE OC DEED 2535-126 FROM THERESA ROBIN HENRY TO ANN B HENRY ???



Property Acquired From:
Acct. No.:

Photo	Call No
-------	---------

15-6		227
Map	Block	Parcel

Date	Grantor (From)	Grantee (To)	D.B.	Pg.	Type	W.D. Cons	
6/9/98	HENRY, CARL ^{ESTATE}	CHEROKEE COUNTY SCHOOL SYSTEM	3159	33	W/D	3 PARCELS 1,383. ⁶⁰	
<p>DELETE & COMPANY</p> <p>WITH 221 PER 1998</p> <p>DEED 3159-33 8/14/98</p>							
File	G.M.S.	T.D.	L.L.	Dimensions	Acreage 88 AC		
			15	1082	Return	Deed Plat Comp. Used	
Subdivision					Block	Lot	Plat Bk. Page
							56 183
Brief Legal Description							



Name On Return: **R1** MAP BLOCK PAR SUB
 OLD: 1509 003
 Name On Deed: **BABCOCK** NEW: 1506. Photo Coll No. 227

KD1 3
15-9 3
 Map Block Parcel

Property Address: **ON BASCOMB RD.** Property Acquired From:
 Acquired Deed ___ Approximate Recorded Size:
 By: Will ___ Date Acquired: Yes ___ No ___ D.B. ___ Pg. ___ (Dim. or Ac.)
 Bounded By: N. S. E. W.

Date	Grantor (From)	Grantee (To)	D.B.	Pg.	Type	W.D. Cons.
3/17/67	HALEY, James Lamar		89	451	WID	30.55 125
7/91	BABCOCK, ANN BRANDON	BABCOCK, LISA JOANN	1025	62	W	-0-
7/91	BABCOCK, LISA JOANN	HENRY, CARL DANASY	1025	63	W	15.00

City	G.M.D.	L.D.	L.L.	Dimensions	Acreage .88 AC.				
	890	15	1082		Return	Deed	Plat	Comp.	Used
						36.25		35±	36.25

Subdivision	Block	Lot	Plat Book	Page

Brief Legal Description: **36.25 AC LL 1082 LD 15**
 *SEE Q.C. DEED 2535-126 FROM THERESA ROBIN HENRY TO ANN B. HENRY ???



Property Acquired From:
Acct. No.

Photo	Call No
-------	---------

15N06		228
Map	Block	Parcel

Date	Grantor (From)	Grantee (To)	D.B.	Pg.	Type	W.D.Cons
3/28/01	HOLLOWAY, RAY	HOLLOWAY, RAY MAGGIE E	4521	60	WD	-0-

City	G.M.D.	L.D.	L.L.	Dimensions	Acreage				
					Return	Deed	Plat	Comp.	Used
		15	1082						.5

Subdivision	Block	Lot	Plat Bk.	Page
			8	3


Brief Legal Description



Name On Return:	MAP OLD: 1509	BLOCK	PAR 003	SUB A	FD-1 15-9 Map Block Parcel 3A
Name On Deed:	NEW: 1506		228		

Property Address:	Property Acquired From:				
Acquired By:	Deed <input type="checkbox"/> Will <input type="checkbox"/>	Approximate Date Acquired:	Recorded Yes <input type="checkbox"/> No <input checked="" type="checkbox"/>	D.B. <input type="checkbox"/> Pg. <input type="checkbox"/>	Size: (Dim. or Ac.)
Bounded By:	N.	S.	E.	W.	

Date	Grantor (From)	Grantee (To)	D.B.	Pg.	Type	W.D. Cons.					
4/25/73	BASCOCK, ANN BRANTON	HAMBY, CHRISTOPHER H	144	44	W/D	3⁵⁰					
1-16-74	HAMBY, CHRISTOPHER	MAY, KELLY R.	156	514	W	33 ⁵⁰					
5-1-75	MAY, KELLY R.	HOLLOWAY, RAY	179	567	W	4 ⁰⁰					
City		G.M.D.	L.D.	L.L.	Dimensions		Acreage				
			15	1082			Return	Deed	Plat	Comp.	Used
								052			05
Subdivision						Block	Lot	Plat Book	Page		
								8	3.		
Brief Legal Description: survey by A.L. Carlisle 12-18-73											



Name On Return:	MAP OLD: 1509	BLOCK	PAR 004	SUB D.	FD-1 15-9 4 D		
Name On Deed:	NEW: 1506		229		Map	Block	Parcel
Property Address:	Property Acquired From:						
Acquired By:	Deed _____ Will _____	Approximate Date Acquired:	Recorded Yes _____ No _____	D.B. _____ Pg. _____	Size: (Dim. or Ac.)		
Bounded By:	N.	S.	E.	W.			

Date	Grantor (From)			Grantee (To)			D.B.	Pg.	Type	W.D. Cons.
3/29/73	POORE, L. D. + Lola			JORDAN, JAMES A			139	274	W/D	3 ⁰⁰
5-9-74	Jordan, James A.			Hart, JERRY RAY			163	347	W	33 ³⁰
7/26/07	HART, JERRY RAY			LAVINIA RAY HART, JERRY RAY SR.			9740	1169	OC	-0-
	City	G.M.D.	L.D.	L.L.	Dimensions	Acreage				
					143X157X131X217	Return	Deed	Plat	Comp.	Used
									.59	.6
Subdivision						Block	Lot	Plat Book	Page	
								7	188	
Brief Legal Description:										



Name On Return:	MAP	BLOCK	PAR	SUB	FD-1		
	OLD: 1509		004	C	15-9		4C
Name On Deed:	NEW: 1506		230		Map	Block	Parcel
Property Address:	Property Acquired From:						
Acquired By:	Deed Will	Approximate Date Acquired:	Recorded Yes No	D.B.	Pg.	Size (Dim. or Ac.)	
Bounded By:	N.	S.	E.	W.			

Date	Grantor (From)	Grantee (To)	D.B.	Pg.	Type	W.D. Cons.					
3/29/73			157	240	w/d						
4/19/73	PARR, L.D. & LOLA A.	JORDAN, JAMES A.	153	353	w/d						
4/30/73	JORDAN, JAMES A.	DANLEY, WILLIAM T.	153	354	w/d	36 ⁶⁰					
2-7-74	DANLEY, Wm. T.	YOUNGBLOOD, R. C.	157	539	W	2 ⁶⁰					
City		G.M.D.	L.D.	L.L.	Dimensions		Acreage				
					135 X 217 X 120 X 274		Return	Deed	Plat	Comp.	Used
									072	07	
Subdivision						Block	Lot	Plat Book	Page		
								8	170		
Brief Legal Description:											



Name On Return:	MAP OLD: 1509	BLOCK	PAR 004	SUB B	15-9		4B
Name On Deed:	NEW: 1506		Photo 231	Call No	Map	Block	Parcel

Property Address:	Property Acquired From:				
Acquired By:	Deed Will	Approximate Date Acquired:	Recorded Yes No	D.B. Pg.	Size (Dim. or Ac.)
Bounded By:	N.	S.	E.	W.	

Date	Grantor (From)	Grantee (To)	D.B.	Pg.	Type	W.D.	Cons.
<i>recorded 6-18-01</i> 6/1?	FRED F. & MARY V. FAHLBUSCH	JOSEPH JR. & ARLINE B. COLBERT	306	189	41	50	00
9/1/00	ARLINE B. COLBERT, JOSEPH JR. &	GATEWOOD, MARVIN	4314	478	WD	130	00
2/14/07	GATEWOOD, MARVIN	ZEMAITIS INDUSTRIES, LLC	9414	18	WD	160	00
	City	G.M.D.	L.D.	L.L.	Dimensions	Acreage	
			15	1082		Return	Deed
						Plat	Comp.
						Used	
	Subdivision	Block	Lot	Plat Book	Page		
				10	69		
Brief Legal Description:							

Name On Return:
Name On Deed:

Photo Call No.

FD-1
15-9 4B
Map Block Parcel

Property Address:

Property Acquired From:

Acquired By: Deed Will Approximate Date Acquired: Recorded Yes No D.B. Pg. Size (Dim. or Ac.)

Bounded By: N. S. E. W.

Date	Grantor (From)	Grantee (To)	D.B.	Pg.	Type	W.D. Cons.
1974	SINNERMAN, CHAS. O.	MORGAN, SAM	166	298	W	32 ⁶⁰


'76	Morgan, Sam	Marietta Federal S & L	195	303	00	—
-----	-------------	------------------------	-----	-----	----	---

11/76	MARIETTA FEDERAL S & L	FRED F. FAHLBUSCH, MARY V.	206	748	N	40 ⁰⁰
-------	------------------------	----------------------------	-----	-----	---	------------------

City	G.M.D.	L.D.	L.L.	Dimensions	Acreage				
					Return	Deed	Plat	Comp.	Used
	890	15	1082						

Subdivision	Block	Lot	Plat Book	Page
			10	69

Brief Legal Description:



Name On Return:	MAP	BLOCK	PAR	SUB
	OLD: 1509		004	A
Name On Deed:	NEW: 1506		232	

FD-1

15-9		4A
Map	Block	Parcel

Property Address:		Property Acquired From:			
Acquired By:	Deed Will	Approximate Date Acquired:	Recorded Yes No	D.B. Pg.	Size: (Dim. or Ac.)
Bounded By:	N.	S.	E.	W.	

Date	Grantor (From)	Grantee (To)	D.B.	Pg.	Type	W.D. Cons.
3/29/23	POORE, L.D. & LOLA	SINVERMON, CHARLES O.	139	296	W/D	3 ⁰⁰
7/29/73	POORE, L.D. & LOLA	SINVERMON, CHARLES O.	139	292	W/D	3 ⁰⁰
4/1/74	SINVERMON, CHARLES O.	GREEN, JOHN S.	162	635	W/O	
	City	G.M.D.	L.D.	L.L.	Dimensions	Acreage: 1.5
						Return Deed Plat Comp Used
						.87 .8
	Subdivision	Block	Lot	Plat Book	Page	
Brief Legal Description:						

4A - 103 X 321 X 105 X 364

4B - 115 X 274 X 105 X 321


Property Acquired From:
Acct. No.

Photo	Call No
-------	---------

15-10		233
Map	Block	Parcel

SEE 2243 338 DC

Date	Grantor (From)	Grantee (To)	D.B.	Pg.	Type	W.D.Cons				
11/21/95	LATHERINE M. JAMES, ROBERT	DAVE BLACK REALTY Co., LLC	2243 2243	333 336	W/D	29.20				
<p>DELETE & CONVEY</p> <p>WITH 236 PER ASSESSORS</p> <p>OWNER'S REQUEST. 11/29/96</p>										
City	Off	Sub. D.	L.D.	L.F.	Dimensions	Acreage .57 AC				
			15	1222		Return	Deed	Plat	Comp.	Used
Subdivision						Block	Lot	Plat Bk.	Page	
Brief Legal Description							TRACT II	26	103	



Name On Return:

MAP BLOCK, PAR SUB
 OLD: 1509 024 A

FD-1
 15-9 24A
 Map Block Parcel

Name On Deed:

NEW: 1506 233

Property Address:

Property Acquired From:

Acquired By: Deed Will

Approximate Date Acquired:

Recorded Yes No

D.B. Pg.

Size: (Dim. or Ac.)

Bounded By:

N. S. E. W.

Date	Grantor (From)	Grantee (To)	D.B.	Pg.	Type	W.D. Cons.
12/72	CLAYTON, CLYDE M., ARS	HARRIS M.F. Mrs.	562	651	W	---
12/72	ISABELLE JOHNSON M.	HARRIS, FRANK C.	136	419	W	---
12/17/73	HARRIS, M.F. MRS.	HOLT, GUANITA MRS.	154	655	W	---
12/78	HARRIS, FRANK C. & HOLT, JUANITA	ROBERT W. & JAMES, CATHERINE M.	252	859	W	49 ⁵⁰

City	G.M.D.	L.D.	L.L.	Dimensions	Acreage .57 AC.				
		15	1222		Return	Deed	Plat	Comp.	Used
						2.64			7.64
Subdivision					Block	Lot	Plat Book	Page	
						Flow Tr. 2	26	163	

Brief Legal Description:

Property
 Acquired From:
 Acct. No.

MAP BLOCK PAR SUB
 -OLD:-1509 - 024 - J
 NEW: 1506 - 234 -

15-9		J4J
Map	Block	Parcel

Date	Grantor (From)	Grantee (To)	D.B.	Pg.	Type	W.D. Cons
9/86	BARNETT, JOHNNIE M	FIRST Priority Inc	562	658	W	170 ⁰⁰
3/7/92	FOWLER, RALPH (OMB)	" " "	1194	338	QC	-
10/14/95	FIRST PRIORITY, INC.	JAMES ROBERT W.	2216	57	QC	242. ⁸⁰
	DELETED	BRAY, H. MICHAEL 25% INT. JOHNSON, ROGER M. 30% INT.				
11/21/95	JOHNSON, ROGER W. & MICHAEL JAMES ROBERT W. PART	BLACK REALTY CO. INC	2243	333	QC	
			2243	331	W/D	445. ⁸⁰
WITH OWNER'S REGISTRATION						
City	G.M.D.	L.D.	L.L.D.	Dimensions	Acreage	
		15	1222		Return	Deed
			1227			2.15
Subdivision				Block	Lot	Plat Bk. Page
Brief Legal Description						



Property Acquired From:
Acct. No.

Photo	Call No
-------	---------

15-6		235
Map	Block	Parcel

Date	Grantor (From)	Grantee (To)	D.B.	Pg.	Type	W.D. Cons
		GEIGER, CHRISTIE R. & ROACH, THOMAS A. JR. LACY, CATHY R. 50% INT.				
1/17/97	WORLEY, CLYDE E.	50% INT. PENELOPE WORLEY, DANIEL L. & FINCHER, DEBORAH W.	2608	52	W/D	-0-
12/30/02	GEIGER, CHRISTIE R. ROACH, THOMAS A. JR. LACY, CATHY R.	ROACH INVESTMENTS, LLLP	5776	294	W/D	-0-

City	G.M.D.	L.D.	L.L.	Dimensions	Acreage 3.12 AC				
		15	1222		Return	Deed	Plat	Comp.	Used
			1227	*3.11 AC					

Subdivision	Block	Lot	Plat Bk.	Page

Brief Legal Description * .008 AC ± USED FOR R/W PER 2003 DEED 6565-457. 2/2/04



Property Acquired From:
Acct. No.

Photo	Call No
-------	---------

15-6		235
Map	Block	Parcel

Date	Grantor (From)	Grantee (To)	D.B.	Pg.	Type	W.P. Cons
7/18/96	WORLEY, CLYDE E. ^{20%}	PENELOPE WORLEY DANIEL L. ^{30%} FINCHER, DEBORAH W.	2608	31	W/D	-0-
4/15/96	ROACH, THOMAS A. SA	ROACH, THOMAS A. SA GEIGER, CHRISTIE R. ^{50%} ROACH, THOMAS A. JR. LACY, CATHY R. ^{50%}	2104	211e	W/D	100.00

City	G.M.D.	L.D.	L.L.	Dimensions	Acreage	Return	Deed	Plat	Comp.	Used
		15	1222 1227		3.12 AC					

Subdivision	Block	Lot	Plat	Bk.	Page

Brief Legal Description



Name On Return:	MAP	BLOCK	PAR	SUB	FD-1		
	OLD: 1509		024		15-9		24
Name On Deed:	NEW: 1506		Photo	235	Map	Block	Parcel
Property Address:	Property Acquired From:						
Acquired By:	Deed <input type="checkbox"/> Will <input type="checkbox"/>	Approximate Date Acquired:	Recorded Yes <input type="checkbox"/> No <input type="checkbox"/>	D.B. <input type="checkbox"/> Pg. <input type="checkbox"/>	Size: (Dim. or Ac.)		
Bounded By:	N.	S.	E.	W.			

Date	Grantor (From)	Grantee (To)	D.B.	Pg.	Type	W.D. Cons.
12/72	HARRIS, M.F. MRS.	CLAYTON, CLYDE MRS. BARNETT, JOHNNIE M.	136	418	w/d	-
12/72	CLAYTON, CLYDE MRS. estate	BARNETT, JOHNNIE M.	136	421	w/d	
12/29/94	BARNETT, JOHNNIE M.	WORLEY, CLYDE E. BOACH, THOMAS A. SR.	1999	053	Admin. deed	200.00

City	G.M.D.	L.D.	L.L.	Dimensions	Acreage 3.12 AC				
					Return	Deed	Plat	Comp.	Used
						528			528
Subdivision					Block	Lot	Plat Book	Page	

Brief Legal Description:



Name On ~~3110 Horseshoe Rd, Rt 4~~
 Return: ~~Smigona, GA~~ **ACWORTH**
 Name On Deed: **BARNETT John M. et al**

Photo	Call No.

15.9		24
Map	Block	Parcel

Property SW Address: ~~Is 3292~~

Property Acquired From:

Acquired By:	Deed ___ Will ___	Approximate Date Acquired:	Recorded Yes ___ No ___	D.B. ___ Pg. ___	Size: (Dim. or Ac.)
--------------	-------------------	----------------------------	-------------------------	------------------	---------------------

Bounded By:	N.	S.	E.	W.
-------------	----	----	----	----

Date	Grantor (From)	Grantee (To)	D.B.	Pg.	Type	W.D.Cons.
2/4/57	BARNETT John M et al		39	418	SD	

City	G.M.D.	L.D.	LL	Dimensions	Acreage 8				
					Return	Deed	Plat	Comp.	Used
	890	15	1222 1227 1226		47			47	47

Subdivision	Block	Lot	Plat Book	Page

Brief Legal Description: **47 Ac LL 1222, 1226, 1227 LD 15**



Property Acquired From:
Acct. No.

Photo	Call No
-------	---------

15-6		236
Map	Block	Parcel

Date	Grantor (From)	Grantee (To)	D.B.	Pg.	Type	W.D. Cons			
10/16/95	FIRST PRIORITY, INC.	50% INT. JAMES ROBERT W. BRAY, H. MICHAEL 20% INT. JOHNSON, ROGER M. 30% INT.	22110	57	QC	242.80			
11/21/95	JOHNSON, ROGER M. MICHAEL JAMES, ROBERT W. BRAY	CARL BLACK REALTY Co. INC	2243 2243	333 331	QC W/D	445.80			
12/12/02	C-MEK REALTY, L.L.C.	SUPERSTORE I AUTO LAND WOODSTOCK, L.L.C.	5746	490	LTD WD	0			
City		G.M.D.	L.D.	L.L.	Dimensions	Acreage	4.73 AC		
			15	1222 1227		Return	Deed	Plat Comp.	Used
						2.0			2
Subdivision					Block	Lot	Plat Bk.	Page	
							26	103	
Brief Legal Description: PARCELS 233 & 234 COMBINED PER OWNER & TAX ASSESSORS									
OFFICE REQUEST: 1/29/96									

Property Acquired From: 2	MAP OLD: 1509	BLOCK	PAR 024	SUB H	15-9		24H 24H
Acct. No.	NEW: 1506		Photo 236	Call No	Map	Block	Parcel

Date	Grantor (From)	Grantee (To)	D.B.	Pg.	Type	W.D.Cons
8/84	JAMES ROBERT W. CATHERINE M.	BODY FITNESS SHOP INC.	416	419	W	80 ⁰⁰
3/85	BODY FITNESS SHOP, INC.	LUSK, LARRY	AA7	524	W/D	90 ⁹⁰
5/85	LUSK, LARRY	BOBO, ALAN & PRESSLEY, BILL E.	460	84	W/O	113 ⁰⁰
9-11-86	Pressley, Bill E. & Bobo, Alan	First Priority Inc.	562	659	W/O	222.30
3/7/92	FOWLER, RALPH	" " "	1194	332	QC	-

City	G.M.D.	L.D.	L.L.	Dimensions	Acreage				
		15	1222 1227		Return	Deed	Plat	Comp.	Used
						2.0			2
Subdivision					Block	Lot	Plat Bk.	Page	
							26	103	
Brief Legal Description									



Property	MAP	BLOCK	PAR	SUB
Acquired From:	OLD: 1509		025	G
Acct. No.			photo	Call No
	NEW: 1506		237	

15-9		25G
Map	Block	Parcel

Date	Grantor (From)	Grantee (To)	D.B.	Pg.	Type	W.D.Cons
5/11/92	ADMINISTRATOR OF VETERANS AFFAIRS	STACY C. & GAMBLE JOSEPH W. JR	1198	233	W	-0-
6/14/96	STACY C. & GAMBLE JOSEPH W. JR	MADDIX, BILLIE R. & MORGAN, ROBERT J.	2421	178	W/D	-0-
3/14/00	MADDIX, BILLIE R. & MORGAN, ROBERT J.	RODRIGUEZ, FELIPE OLVERA	4059	26	W/D	109.90
11/12/03	RODRIGUEZ, FELIPE O.	RAMIREZ, ELIZABETH OLVERA & RODRIGUEZ, FELIPE OLVERA	6720	29	WD	-0-

City	G.M.D.	L.D.	L.L.	Dimensions	Acreage				
					Return	Deed	Plat	Comp.	Used
		15	1227	IRR				52 ⁺	

Subdivision	Block	Lot	Plat Bk.	Page
			23	86

Brief Legal Description

1

6-2-20
1
1

7

1

Property Acquired From: 25C
 Acct. No.

Photo Call No

15-9 25E
 Map Block Parcel

Date	Grantor (From)	Grantee (To)	D.B.	Pg.	Type	W.D. Cons		
7/83	WESTBROOK, DON	PATERSON, JAMES E.	363	99	W	14. ⁰⁰		
11/83	PATERSON, JAMES E. ^{1/2 int.}	PATERSON, BRENDA ^{1/2 int.}	374	386	W	-0-		
5/88	PATERSON, JAMES E. & BRENDA	SWEENEY, MICHELLE D. ^{THOMAS A. JR}	711	88	W	65. ⁰⁰		
2/91	SWEENEY, MICHELLE D.	SWEENEY, THOMAS A. JR.	952	108	QC	-0-		
7/91	SWEENEY, THOMAS A. JR. ^{MICHELLE D.}	GOLDOME REALTY CREDIT CORP.	1017	37	DUP	166. ⁵⁰		
7/91	GOLDOME REALTY CREDIT CORP.	SECRETARY OF VETERANS AFFAIRS	1017	39	W	166. ⁵⁰		
City		G.M.D.	L.D.	L.L.	Dimensions	Acreage		
			15	1227	IRR	Return	Deed	
						Plat	Comp.	
							.525	
						Used		
Subdivision					Block	Lot	Plat Bk.	Page
Brief Legal Description <i>Exact portion Estimated</i>								

Property Acquired From:	MAP	BLOCK	PAR	SUB
	OLD: 1509		025	C
Acct. No.	NEW: 1506		photo 238	Call No

15-9		250
Map	Block	Parcel

Date	Grantor (From)	Grantee (To)	D.B.	Pg.	Type	W.D. Cons
1/85	Bobo, Leon	Atkins, Stanley	694 439	489 117	WD	75. ⁰⁰
4/89	ATKINS, STANLEY	NATIONAL ADVERTISING CO.	789	105	W	162. ⁰⁰
8/15/97	National Advertising Co.	TLC Properties, Inc.	2845	105	QC	162. ⁰⁰
9/3/99	TLC PROPERTIES, INC.	OUTDOOR SYSTEMS, INC	3842	94	QC	-0-

City	G.M.D.	L.D.	L.L.	Dimensions	Acreage				
		15	1227		Return	Deed	Plat	Comp.	Used
						.8			.8
Subdivision					Block	Lot	Plat Bk.	Page	
							23	20	

Brief Legal Description



Name On Return:

Photo Call No.

15-9 25C
Map Block Parcel

Name On Deed:

Property Address:

Property Acquired From: 25A

Acquired By: Deed Will Approximate Date Acquired: Recorded Yes No D.B. Pg. Size (Dim. or Ac.)

Bounded By: N. S. E. W.

Date	Grantor (From)	Grantee (To)	D.B.	Pg.	Type	W.D.	Cons.
11/79	DEAN, CHARLES R.	WESTBROOK, DON JONES, NANCY	277	84	W	20	00
?	JONES, NANCY	WESTBROOK, DON	339	576	QC	12	50
10/83	WESTBROOK, DON	BOBO, LEON	369	105	W	25	00

City	G.M.D.	L.D.	L.L.	Dimensions	Acreage .8 per 83 deed				
					Return	Deed	Plat	Comp.	Used
		15	1227			2.3965			2.4

Subdivision	Block	Lot	Plat Book	Page

Brief Legal Description:

Recorded 2-9-83

4-1-10

Property Acquired From: 250	MAP OLD: 1509	BLOCK	PAR 025	SUB F	15-9		25F
Acct. No.	NEW: 1506		Photo	Call No.	Map	Block	Parcel
			239				

Date	Grantor (From)	Grantee (To)	D.B.	Pg.	Type	W.D. Cons
4/83	WESTBROOK, DON	STILES, W.L.	347	357	W	14 ⁰⁰
8/28/02	STILES, W.L.	COBB, JOHN B.	8961 5483	408 330	CORR WD	475 ⁰⁰
8/1/06	COBB, JOHN B.	DS FAMILY HOLDINGS, LLC.	8961	411	LTD LSD	560. ⁰⁰

City	G.M.D.	L.D.	L.L.	Dimensions	Acreage				
				114.13 X 215	Return	Deed	Plat	Comp.	Used
		15	1227	115.82 X 208.98				.56 ±	

Subdivision	Block	Lot	Plat	Bk.	Page

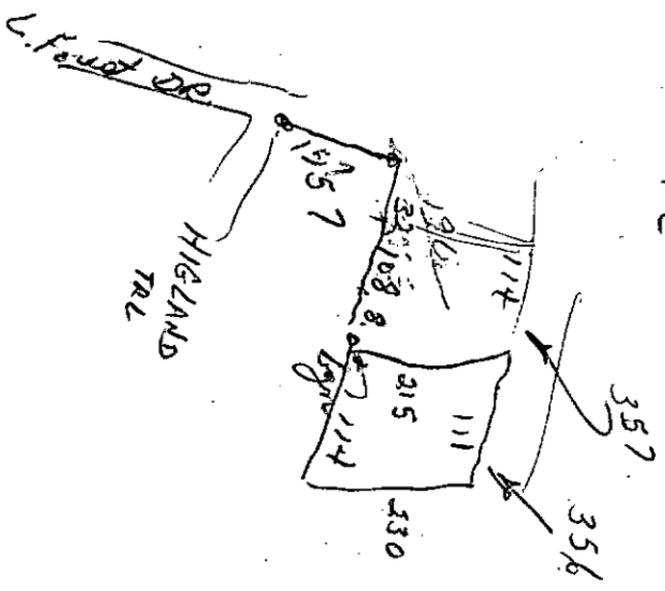
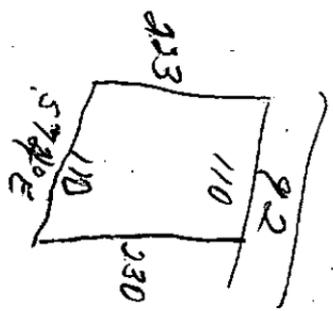
Brief Legal Description

Property Acquired From: 25	MAP OLD: 1509	BLOCK	PAR 025	SUB E	15-9		25E
Acct. No.	NEW: 1506		Photo 240	Call No	Map	Block	Parcel

Date	Grantor (From)	Grantee (To)	D.B.	Pg.	Type	W.D. Cons	
4/83	WESTBROOK, DON	HESTER ENTERPRISES	347	356	W	-0-	
		Hester, Lois L.	Per '85 Tax	339	577	W	-
4/85	HESTER, ENTERPRISES INC.	HESTER, LOIS	2594	152	CORR W/D	-0-	
1/3/90	HESTER, LOIS	WOOD, PHILLIP D. & LOIS M.	2594	154	W/D	74.00	

City	G.M.D.	L.D.	L.L.	Dimensions	Acreage				
		15	1227	114.23 X 230.31	Return	Deed	Plat	Comp.	Used
				111.09 X 215				.587	
Subdivision					Block	Lot	Plat	BK.	Page
						TRACTS 1 & 2			

Brief Legal Description: Deed 347/356 doesn't mention what deed it is. Connection. Mrs. Hester states it was intended to correct 339/577.




Name On Return:	MAP BLOCK OLD: 1509	PAR SUB 025 B	15.9		25B
Name On Deed:	NEW: 1506	Photo Call No 241	Map	Block	Parcel

Property Address:	Property Acquired From:				
Acquired By:	Deed Will	Approximate Date Acquired:	Recorded Yes No	D.B. Pg.	Size (Dim. or Ac.)
Bounded By:	N.	S.	E.	W.	

Date	Grantor (From)	Grantee (To)	D.B.	Pg.	Type	W.D. Cons.
5-77	C+S Bank	First Baptist Church of Canton	217	673	W	25 ⁰⁰
8/78	First Baptist of Canton	CHEROKEE BAPTIST MISSION	244	672	W	-0-
3/87	CHEROKEE BAPTIST MISSION	SOUTH CHEROKEE BAPTIST CHURCH, INC.	744	74	W	-
City		G.M.D.	L.D.	L.L.	Dimensions	Acreage
			15	1227 1228	\$7.93 AC	
Subdivision			Block	Lot	Plat Book	Page
					13	47
Brief Legal Description: X .971 AC ± USED FOR R/W PER 2003 DEED 6151-241. 9/4/03						

10/27



FD-1

On McClure, Har
Return: Woodstock

MAP BLOCK PAR SUB
OLD: 1509 007
NEW: 1506 242

15-9		7
Map	Block	Parcel

Name On
Deed:

Property Address: S/OF BASCOMB RD.

Acquired From:

Acquired Deed ___ Approximate Recorded
By: Will ___ Date Acquired: Yes ___ No ___ D.B. ___ Pg. ___ Size:
(Dim. or Ac.)

Bounded By: N. S. E. W.

Date	Grantor (From)	Grantee (To)	D.B.	Pg.	Type	W.D.	Cons.
11-3-24	HUNTER, W. A. & POOR LEWIS	JARRARD, D. G. & HANNA	55	312	W/D	1300	SP
1972	Long, Ralph error	McDowell, Vernon	127	289	W/D	850	
11/82	McClure, Hannah	Cook, L. F.	332	627	W	-0-	
	City	G.M.D.	L.D.	L.L.	Dimensions	34.23 AC ± Acreage 35	
	out	890	15	1150	36.23 AC	Return	Deed
				1149	24.42 AC	40	Plat
					* 26.19 AC	Block	Comp.
						Lot	Used
						Plat Book	Page
Brief Legal Description: 30 Ac LL 1150 15th							
Parcel 7A Combined for 83 lot per request * PARCEL 244 COMBINED PER OWNER							
TAX ASSESSORS REQUEST. 2/7/03							

40 AC LC 1149 15-TH LD

NOTE: 54/121 CORRECTED

LC TO LC 1150

LL 1150

1670

Name On Return: LL 1150

244	7
Photo	Call No.

Map	Block	Parcel

Name On Deed: McClure, Mrs Hannah

Property Address: Rt 1 Bancroft Rd

Property Acquired From:

Acquired By:	Deed Will	Approximate Date Acquired:	Recorded Yes No	D.B. Pg.	Size: (Dim. or Ac.)
					4 mi x 4 mi ±

Bounded By:	N.	S.	E.	W.
-------------	----	----	----	----

Date	Grantor (From)	Grantee (To)	D.B.	Pg.	Type	W.D. Cons.
			17	514	?	
			12	211		
			54	121		

City	G.M.D.	L.D.	L.L.	Dimensions	Acreage				
					Return	Deed	Plat	Comp.	Used

Subdivision	Block	Lot	Plat Book	Page

Brief Legal Description:

24/288


Property	MAP	BLOCK	PAR	SUB
Acquired From:	OLD: 1509		007	C
Acct. No.	NEW: 1506		Photo	Call No
			243	

15-9		7C
Map	Block	Parcel

Date	Grantor (From)	Grantee (To)	D.B.	Pg.	Type	W.D.Cons
9/85	Cook, L.F.	Cook, Benjamin K. & Deborah K.	479	398	WD	-0-
11/12/01	BENJAMIN K. & DEBORAH K. COOK	" " "	4985	448	WTD	-0-

City	G.M.D.	L.D.	L.L.	Dimensions	Acreage				
		15	1150		Return	Deed	Plat	Comp.	Used
								11.81	
Subdivision					Block	Lot	Plat	Bk.	Page

Brief Legal Description



Name On Return:	MAP .BLOCK	PAR SUB
	OLD: 1509	007 B
Name On Deed:	NEW: 1506	Photo Call No
		244

15-9		7B
Map	Block	Parcel

Property Address:	Property Acquired From:
-------------------	-------------------------

Acquired By:	Deed Will	Approximate Date Acquired:	Recorded Yes No	D.B. Pg.	Size (Dim. or Ac.)
--------------	-----------	----------------------------	-----------------	----------	--------------------

Bounded By:	N.	S. E	E.	W.
-------------	----	------	----	----


Date	Grantor (From)	Grantee (To)	D.B.	Pg.	Type	W.D. Cons.
5/79	McCLURE, ANNAN	BIVENS, GLADYS M.	262	239	W	1 ⁸⁰
2/18/97	BIVENS, RALPH L.	COOK, L.F.	2629	164	W/D	8.00

CITY	G.M.D.	L.L.	Dimensions	Acreage				
				Return	Deed	Plat	Comp.	Used
212	60	110			1.77			1.77

Subdivision	Block	Lot	Plat Book	Page

Brief Legal Description:

Handwritten notes:
 DELETE WITH TAX
 212
 110
 15
 1150



Property Acquired From:
Acct. No.

Photo	Call No
-------	---------


156		245
Map	Block	Parcel

Date	Grantor (From)	Grantee (To)	D.B.	Pg.	Type	W.D. Cons
2/20/96	CARVER, JERRY	FOSTER, C' DELL	2357	262	QC	-0-
11/5/96	SMITH, GRADY M.	ESSIG, CAROL GLENN D. E	2544	3	DUP	35.00
10/24/90	ESSIG, Glenn D.	Adamc. Zyk, John	2880	162	WD	6290

City	G.M.D.	L.D.	L.L.	Dimensions	Acreage				
					Return	Deed	Plat	Comp.	Used
		15	1083	210X210					

Subdivision	Block	Lot	Plat Bk.	Page

Brief Legal Description



FD-1

Name On Return: Howard, H	MAP	BLOCK	PAR	SUB
WOOD	OLD: 1509		008	
Name On Deed:	NEW: 1506		245	

15-9		8
Map	Block	Parcel


8
5

Property Address: <i>E/S DELAY RD</i>	Property Acquired From:			
Acquired By: Deed Will	Approximate Date Acquired:	Recorded Yes No	D.B. Pg.	Size: (Dim. or Ac.)
Bounded By: N.	S.	E.	W.	

Date	Grantor (From)	Grantee (To)	D.B.	Pg.	Type	W.D. Cons.
4/24/64	SMITH, MARGARET Mrs	HOWARD, HOBACE D + Mrs	60	372	w/d	
10/13/73	FIELD INFO DAILY	DAILY				
10/13/73	HOWARD, HOBACE + Mrs.	SMITH, JACK DAVID	157	394	w/d	1 ⁰⁰
8-5-86	Smith, Jack D	Smith, Grady M.	2210 553	89 575	REPEC QCO	16. ⁰⁰

City	G.M.D.	L.D.	L.L.	Dimensions	Acreage				
					Return	Deed	Plat	Comp.	Used
out	890	15	1083	210x210					
Subdivision					Block	Lot	Plat Book	Page	

Brief Legal Description: *H/L, LL 1083 LD 15*



44 LL 1080 1520
Name On Return:

244 8
Photo Call No.

Map Block Parcel

Name On Deed: Howard Horace Jr.

Property Address:

Property Acquired From:

Acquired By: Deed Will Approximate Date Acquired: Recorded Yes No D.B. Pg. Size (Dim. or Ac.) 100. f


Bounded By: N. S. E. W.

Date	Grantor (From)	Grantee (To)	D.B.	Pg.	Type	W.D. Cons.
4/24/61	SMITH Mrs MARGUERITE	HOWARD HORACE	60	372		

City	G.M.D.	L.D.	L.L.	Dimensions	Acreage				
					Return	Deed	Plat	Comp.	Used

Subdivision	Block	Lot	Plat Book	Page

Brief Legal Description:




Property Acquired From:	MAP OLD: 1509	BLOCK	PAR 009	SUB
Acct. No.	NEW: 1506		Photo 246	Call No

15-9		9
Map	Block	Parcel

Date	Grantor (From)	Grantee (To)	D.B.	Pg.	Type	W.D. Cons
7/90	HENRY, CARL DANNY MILHOLLAND, LLOYD D.	OWENS JOHN M.	882	144	W	30. ⁰⁰
7/21/97	Owens, John M.	Hale, Steven J. + Sherry	2783	8	WD	185. ⁹⁰
7/21/97	Owens, John M.	Hale, Steven J. + Sherry	2783	7	QC	1. ⁰⁰
3/30/07	HALE, ^{SHERRY} STEVEN J.	MYERS, BRIAN L.	9509	397	WSD	282. ⁰⁰

City	G.M.D.	L.D.	L.L.	Dimensions	Acreage				
					Return	Deed	Plat	Comp.	Used
		15	1083	210x210					
Subdivision					Block	Lot	Plat Bk.	Page	

Brief Legal Description



Name On Cook, M.A.
 Return: Woodstock, Ga. R-1

Photo	Call No.

FD-1
 15-9
 9
 Map Block Parcel

Name On Deed:

Property Address: *E/5 DELAY RD.*

Property Acquired From:

Acquired By: Deed Will Approximate Date Acquired: Recorded Yes No D.B. Pg. Size (Dim. or Ac.)

Bounded By: N. S. E. W.

Date	Grantor (From)	Grantee (To)	D.B.	Pg.	Type	W.D. Cons.
1/8/63	HOWARD, Horace D.		71	23	WD	
2/90	COOK, M.A. <i>ESTATE</i>	HENRY, CARL D. MILHOLLAND, LLOYD D.	853	479	W	20.8
2/90	COOK, M.A. <i>ESTATE</i>	" "	853	480	W	-0-

City	G.M.D.	L.D.	L.L.	Dimensions	Acreage				
					Return	Deed	Plat	Comp.	Used
out	890	15	1083	210x210	<input checked="" type="checkbox"/>				

Subdivision	Block	Lot	Plat Book	Page

Brief Legal Description: *H/L LL 1083 LD 15*




Property Acquired From:	MAP	BLOCK	PAR	SUB
Acct. No.	OLD: 1509		011	
	NEW: 1506		Photo	Call No
			247	

HUTFLES

15-9		11
Map	Block	Parcel

Date	Grantor (From)	Grantee (To)	D.B.	Pg.	Type	W.D. Cons
2/84	MILLIKEN, NANCY B.	FULLER, STEPHEN B.	392	77	QC	-0-
6-87	Fuller, Stephen B.	Hutfiles Alfred F. & Sandra M.	643	474	W	117.00
9/30/04	HUTFILES, ALFRED F. & SANDRA M.	CORPORATION OF THE PRESIDING BISHOP OF THE CHURCH OF JESUS CHRIST OF LATTER-DAY SAINTS	7411	475	WD	435.00

City	G.M.D.	L.D.	L.L.	Dimensions	Acreage	5.62 AC ±			
		15	1083		Return	Deed	Plat	Comp.	Used
Subdivision					Block	Lot	Plat Bk.	Page	
Brief Legal Description FOR 88 TAX. 11 AC. = TAKEN FOR R/W									



Name On Return: Rt 1st Woodstock

Name On Deed: HAGOOD, M.B.

Photo	Call No.
-------	----------

FD-1

15-9		11
Map	Block	Parcel

Property Address: 5/8 BASCOMB RD.

Property Acquired From:

Acquired By:	Deed Will	Approximate Date Acquired:	Recorded Yes No	D.B. Pg.	Size (Dim. or Ac.)
--------------	-----------	----------------------------	-----------------	----------	--------------------

Bounded By:	N.	S.	E.	W.
-------------	----	----	----	----

Date	Grantor (From)	Grantee (To)	D.B.	Pg.	Type	W.D. Cons.
9/29/64	HAGOOD, M.B.	CHEROKEE FEDERAL	74	44	SD	
	HAGOOD, M.B.	FISHER SAM R. JR.	179	752	W	44 ⁴⁰
2/79	FISHER, SAM R. JR.	FULLER, STEPHEN B. & MILLIKEN, NANCY B.	255	594	W	65 ⁵⁰

City	G.M.D.	L.D.	L.L.	Dimensions	Acreage				
					Return	Deed	Plat	Comp.	Used
	890	15	1083	4.08 ac.				3.75	3.75

Subdivision	Block	Lot	Plat Book	Page
			4	127

Brief Legal Description: 3.75 Ac LL 1083 LD 15



Name On Return: (MRS)

2-44 10
Photo Call No.

Map	Block	Parcel

Name On Deed: *Wagon*

Property Address: *Rte 1 Bassonville Rd.*

Property Acquired From:

Acquired By:	Deed <input type="checkbox"/> Will <input type="checkbox"/>	Approximate Date Acquired:	Recorded Yes <input type="checkbox"/> No <input type="checkbox"/>	D.B. <input type="checkbox"/> Pg. <input type="checkbox"/>	Size: (Dim. or Ac.)
--------------	---	----------------------------	---	--	---------------------

Bounded By: N. S. E. W.

Date	Grantor (From)	Grantee (To)	D.B.	Pg.	Type	W.D. Cons.
	<i>T/160-1</i>	<i>PP/86</i>	<input checked="" type="checkbox"/>	<input checked="" type="checkbox"/>		
	<i>11/142</i>					
	<i>95/454-5 OCT</i>					

City	G.M.D.	L.D.	L.L.	Dimensions	Acreage				
					Return	Deed	Plat	Comp.	Used

Subdivision	Block	Lot	Plat Book	Page

Brief Legal Description:

Dr. J. H. ...

Name On Return: 1

Photo Call No.

15-9 10A
Map Block Parcel

Name On Deed:

Property Address:

Property Acquired From:

Acquired By: Deed Will Approximate Date Acquired: Recorded Yes No D.B. Pg. Size: (Dim. or Ac.)

Bounded By: N. S. E. W.


Date	Grantor (From)	Grantee (To)	D.B.	Pg.	Type	W.D. Cons.
9-29-75	RADFORD, CLARENCE & AUDRY	FISHER, SAMUEL R. JR.	187	276	W	2 ⁵⁰

Grant - W / 10A

City	G.M.D.	L.D.	L.L.	Dimensions	Acreage				
					Return	Deed	Plat	Comp.	Used
	890	15	1083					1.63	1.63

Subdivision	Block	Lot	Plat Book	Page

Brief Legal Description:



Property
Acquired From:
Acct. No.

Photo	Call No
-------	---------

15ND6		248
Map	Block	Parcel

Date	Grantor (From)	Grantee (To)	D.B.	Pg.	Type	W.D.Cons
2/5/05	LIFE ESTATE HAZEL FAYE & PAINTER, JACK	PAINTER, MICHAEL J & COFFEY, SHIRLEY F. & BUCHANAN, SANDRA D. & RAINEY, BRENDA G.	7695	289	WD	-0-
2/18/08	BUCHANAN, SANDRA D	RAINEY, BRENDA G.	10084	391	QC	-0-

City	G.M.D.	L.D.	L.L.	Dimensions	Acreage 3.27 Ac				
		15	1083		Return	Deed	Plat	Comp.	Used
Subdivision					Block	Lot	Plat Bk.	Page	
Brief Legal Description									



Name On Return: RT-1- MAP BLOCK PAR SUB
 OLD: 1509 012
 Name On Deed: HAGOOD NEW: 1506 248


FD-1
 15.9 12
 Map Block Parcel 8

Property Address: 5/8 BASCOMB RD. Property Acquired From:
 Acquired By: Deed Will Approximate Date Acquired: Recorded Yes No D.B. Pg. Size: (Dim. or Ac.)
 Bounded By: N. S. E. W.

Date	Grantor (From)	Grantee (To)	D.B.	Pg.	Type	W.D. Cons.
<u>5/14/68</u>	<u>HAGOOD, Mr. B.</u>		<u>95</u>	<u>454</u>	<u>WD</u>	<u>3</u>
<u>8/23/74</u>	<u>HAGOOD, BOYD</u>	<u>PAINTER, JACK</u>	<u>169</u>	<u>47</u>	<u>W</u>	<u>51⁹⁰</u>
<u>11-19-86</u>	<u>Painter, Jack ^{1/2} Int.</u>	<u>Painter, Hazel F. ^{1/2} Int.</u>	<u>587</u>	<u>502</u>	<u>WD</u>	<u>-0-</u>

City	G.M.D.	L.D.	L.L.	Dimensions	Acreage					
					Return	Deed	Plat	Comp.	Used	
	<u>890</u>	<u>15</u>	<u>1083</u>			<u>7.62</u>	<u>7.62</u>		<u>7.62</u>	
Subdivision					Block	Lot	Plat Book	Page		

Brief Legal Description: 7.62 AC LL 1083 LD 15



LL 1080

1570

Name 'On Return: (MBS)

2-44 11
Photo Call No.

Map Block Parcel

Name, On Deed: HAGOOD, BOYD B.

Property Address: Rte 1 Bascom Rd

Property Acquired From:

Acquired By: Deed Will Approximate Date Acquired: Recorded Yes No D.B. Pg. Size: (Dim. or Ac.)

Bounded By: N. S. E. W.

Date	Grantor (From)	Grantee (To)	D.B.	Pg.	Type	W.D. Cons.
5/14/68	HAGOOD, M.B.	HAGOOD, BOYD B.	95	454	WD	---

City	G.M.D.	L.D.	L.L.	Dimensions	Acreage				
					Return	Deed	Plat	Comp.	Used
							7.62		

Subdivision	Block	Lot	Plat Book	Page
			1	127

Brief Legal Description:



Property Acquired From:
Acct. No.

Photo	Call No
-------	---------

15N06		249
Map	Block	Parcel

Date	Grantor (From)	Grantee (To)	D.B.	Pg.	Type	W. D. Cons
9/30/04	HOUSTON, SAMUEL CHRIS	LOVENIA ANN CORPORATION OF THE PRESIDING BISHOP OF THE CHURCH OF JESUS CHRIST OF LATTER-DAY SAINTS	7411	473	LSD	320. ⁰⁰

City	G.M.D.	L.D.	L.L.	Dimensions	Acreage 3.73 AC				
		15	1083		Return	Deed	Plat	Comp.	Used

Subdivision	Block	Lot	Plat Bk.	Page

Brief Legal Description



Name On Radford,
Return: Woodstock

MAP - BLOCK [PAR - SUB]
 OLD: 1509 [010]
 NEW: 1506 [249]

FD-1 10
 15-9 [] 70
 Map Block Parcel

Property Address: 5/8 BASCOMB RD.

Property Acquired From:

Acquired By: Deed Will Approximate Date Acquired: Recorded Yes No D.B. Pg. Size: (Dim. or Ac.)

Bounded By: N. S. E. W.

Date	Grantor (From)	Grantee (To)	D.B.	Pg.	Type	W.D. Cons.
3/26/64	HAGOOD, M.B.		72	654	WD	
10/93	CLARENCE M. RADFORD, AUDRY H.	SAMUEL CHRIS HOUSTON, LOVENIA ANN	1607	83	W	132 ⁰⁰

City out	G.M.D.	L.D.	L.L.	Dimensions	* 3.23 AC. Acreage	7.71 AC
	890	15	1083		Return 6	Deed 6.34
					Plat 6	Comp. 6.34

Subdivision	Block	Lot	Plat Book	Page

Brief Legal Description: 6.34 AC LL 1083 LD 15
 * 1993 deed mentioned 3.23 AC




Property Acquired From:
Acct. No.

Photo	Call No
-------	---------

15N06		250
Map	Block	Parcel

Date	Grantor (From)	Grantee (To)	D.B.	Pg.	Type	W.D. Cons
0/11/05	HILLHOUSE, RONALD HOLLOWAY, HUEY MARTIN, BENNON HODGE, PAUL	MUNN, ROBERT H.	8112	166	USD	-0-
<p><i>DELETE & COMBINE WITH TAP ASSESSOR'S REQUEST 9/14/06</i></p>						
City	GM.D.	L.D.	L.L.	Dimensions	Acreage	.52 AC
			1083		Return	Deed
					Plat	Comp.
					Used	
	Subdivision	Block	Lot	Plat Bk.	Page	
Brief Legal Description						



Journal of Council 11/2/85

Name On Return:
Name On Deed:

MAP BLOCK PAR SUB
OLD: 1518 004 D
NEW: 1506 250

15-18		4D
Map	Block	Parcel

Property Address:

Property Acquired From: 4C

Acquired By: Deed Will Approximate Date Acquired Recorded Yes No D.B. Pg. Size: (Dim. or Ac.)

Bounded By: N. E. W.

Date	Grantor (From)	Grantee (To)	D.B.	Pg.	Type	W.D. Cons.
1/80	MUNN ROBERT H.	YONG I. & OK YON	280	534	W	
1/81	YONG I. & OK YON	ROSEWAY, HUEY et al	300	234	W	


City	G.M.D.	L.D.	L.L.	Dimensions	Acreage				
					Return	Deed	Plat	Comp.	Used
		75	108					.52	.52

Subdivision	Block	Lot	Plat Book	Page

Brief Legal Description:

REGISTRATION
1 #15
FOR





Name On Return: _____ MAP BLOCK PAR SUB
 Name On Deed: _____ -OLD: 1518 -004 -H
 _____ -NEW: 1506 -251

15-18		44
Map	Block	Parcel

Property Address: _____ Acquired From: _____

Acquired By: Deed Will _____ Approximate Date Acquired: _____ Recorded Yes No _____ D.B. Pg. _____ Size: (Dim. or Ac.)

Bounded By: N. _____ S. _____ E. _____ W. _____

Date	Grantor (From)	Grantee (To)	D.B.	Pg.	Type	W.D. Cons.		
12/22	MUNN ROBERT H.	HILLHOUSE, RONALD	334	659	W	15 ⁰⁰		
4/83	HILLHOUSE, RONALD Brenda J.	KEMP, WILLIAM J. & BETH R.	335	408	Re Record	57 ²⁰		
12-15-88	Kemp, William J. &	Warres, Steven F. &	763	278	WD	78 ⁵⁰		
City		G.M.D.	L.D.	L.L.	Dimensions		Acreage	
			15	1083			Return	Deed
Subdivision		Block		Lot	Plat Book	Page		
				4	21	113		
Brief Legal Description:								

10
11
12

13

14

Property
 Acquired From:
 Acct. No.

MAP BLOCK | PAR SUB
 OLD: 1518 004 G
 NEW: 1506 252


15-18		4G
Map	Block	Parcel

Date	Grantor (From)	Grantee (To)	D.B.	Pg.	Type	W.D. Cons
12/91	KOZAK, JOSEPH	KOZAK, WILLIAM	1101	67	CJ	70.50

City	G.M.D.	L.D.	L.L.	Dimensions	Acreage				
		15	1083		Return	Deed	Plat	Comp.	Used

Subdivision	Block	Lot	Plat Bk.	Page
		3	21	113

Brief Legal Description



Name On Return:

Photo	Call No.

15-18		46
Map	Block	Parcel

Name On Deed:

Property Address:

Property Acquired From:


Acquired By:	Deed Will: <input type="checkbox"/> <input type="checkbox"/>	Approximate Date Acquired:	Recorded Yes <input type="checkbox"/> No <input type="checkbox"/>	D.B. Pg.	Size: (Dim. or Ac.)
--------------	--	----------------------------	---	----------	---------------------

Bounded By:	N.	S.	E.	W.
-------------	----	----	----	----

Date	Grantor (From)	Grantee (To)	D.B.	Pg.	Type	W.D.Cons.
12/82	MUNN, ROBERT H.	HILLHOUSE, RONALD	337 335	669 708	W Re Recorded	15 ⁵⁰ 26
4/83	HILLHOUSE, RONALD	BALLEW, JAMES D. & SHEILA D.	348	336	W	53 ⁹⁰
11-89	BALLEW, SHEILA D. & JAMES D. E.	KOZAK, JOSEPH M.	686	40	W	17 ⁵⁰

City	G.M.D.	L.D.	L.L.	Dimensions	Acreage				
		15	1083		Return	Deed	Plat	Comp.	Used
Subdivision					Block	Lot	Plat Book	Page	
						3	21	113	

Brief Legal Description:



Property Acquired From:	MAP . BLOCK	PAR . SUB	15-18		4F
Acct. No.	OLD: 1518	004 . F	Map	Block	Parcel
	NEW: 1506	Phcto . Call No			
		253			

Date	Grantor (From)	Grantee (To)	D.B.	Pg.	Type	W.D. Cons
12-29-86	Fails, Randy J. & Julie	Susan L. Argo, Michael E. E	593	339	WD	71.90
5-9-00		ORTON, WILMA D. MCKEE, JAMES E. ?	4131	101		
2/2/01	ORTON, WILMA D. MCKEE, JAMES E. ?	LEE, CATHERINE ANN	4444	332	WD	115.00

City	G.M.D.	L.D.	L.L.	Dimensions	Acreage				
		15	1083		Return	Deed	Plat	Comp.	Used
						0.2m.		.5	

Subdivision	Block	Lot	Plat Bk.	Page
		2	21	113

Brief Legal Description



Name On Return:

Name On Deed:

Photo	Call No.

15-18		4F
Map	Block	Parcel

Property Address:

Property Acquired From: 4C

Acquired By: Deed Will Approximate Date Acquired: Recorded Yes No D.B. Pg. Size: (Dim. or Ac.)

Bounded By: N. S. E. W.

Date	Grantor (From)			Grantee (To)			D.B.	Pg.	Type	W.D. Cons.		
11/82	MINN, ROBERT H.			KANDY JAY & FAILS, JULIE M.			334	330	W	7 ⁵⁰		
11/82	FAILS, RANDY J. & JULIE M.			HODGE, PAUL			334	134	W	8 ⁵⁰		
2/83	HODGE, PAUL			FAILS, RANDY J. & JULIE			342	120	W	53 ⁰⁰		
City		G.M.D.	L.D.	L.L.	Dimensions			Acreage				
			15	1083				Return	Deed	Plat	Comp.	Used
									DIM		.5	
Subdivision							Block	Lot	Plat Book	Page		
								2	21	113		
Brief Legal Description:												



Property Acquired From: <i>4C</i>	MAP * BLOCK OLD: 1518	PAR: SUB 004: N	15-18		<i>4N</i>	
Acct. No.	NEW: 1506	Photo 254	Call No	Map	Block	Parcel

Date	Grantor (From)	Grantee (To)	D.B.	Pg.	Type	W.D. Cons
<i>5/83</i>	<i>MUNN, ROBERT H.</i>	<i>HILLHOUSE, RONALD</i>	<i>351</i>	<i>577</i>	<i>W</i>	<i>9⁵⁰</i>
<i>8/83</i>	<i>HILLHOUSE, RONALD</i>	<i>DONALD RAY GREER, SANDRA ANN</i>	<i>364</i>	<i>84</i>	<i>W</i>	<i>54⁰⁰</i>
<i>4-87</i>	<i>Greer, Donald R. & Sandra A.</i>	<i>Vickers, Robert S. & Teresa</i>	<i>616</i>	<i>399</i>	<i>W</i>	<i>65⁵⁰</i>
<i>11/8/95</i>	<i>TERESA VICKERS, ROBERT S.</i>	<i>ZACHOS, STAVROS SHANE</i>	<i>2231</i>	<i>114</i>	<i>W/D</i>	<i>72⁶⁰</i>

City	G.M.D.	L.D.	L.L.	Dimensions	Acreage				
		<i>15</i>	<i>1083</i>		Return	Deed	Plat	Comp.	Used

Subdivision	Block	Lot	Plat Bk.	Page
		<i>1</i>	<i>21</i>	<i>113</i>

Brief Legal Description


1000

1000

Property Acquired From: <i>Part from 4C</i>	MAP BLOCK PAR SUB <i>SOLD: 15-18A 4 J</i>	15-18		4J
Acct. No.	NEW: 1506	Map	Block	Parcel

Date	Grantor (From)	Grantee (To)	D.B.	Pg.	Type	W.D. Cons
3/83	MUNN, ROBERT H.	HILLHOUSE, RONALD	345	539	W	9 ⁵⁰
10/83	HILLHOUSE, RONALD	CLOER, ROBERT TERRELL	370	276	W	56 ⁹⁹
6/86	CLOER, ROBERT TERRELL	CLOER, ROBERT TERRELL PEGGY B.	542	429	W	-0-
1/21/94	Cloer, Peggy B.	Cloer, Robert Terrell	1734	54	W/D	-0-

City	G.M.D.	L.D.	L.L.	Dimensions	Acreage				
		15	1078 1079		Return	Deed	Plat	Comp.	Used
Subdivision 1083					Block	Lot	Plat Bk.	Page	
						5	21	114	
Brief Legal Description									



Property Acquired From: *40* MAP BLOCK
 OLD: 1518
 Acct. No.

NEW: 1506

PAR. SUB
 004 K
 Photo Call No.
 256


15-18
 Map Block Parcel
4K

Date	Grantor (From)	Grantee (To)	D.B.	Pg.	Type	W.D. Cons
<i>1/83</i>	<i>MINN, ROBERT H.</i>	<i>HILLHOUSE, RONALD</i>	<i>339</i>	<i>220</i>	<i>W</i>	<i>8⁵⁰</i>
<i>5/83</i>	<i>HILLHOUSE, RONALD</i>	<i>MARK A. JONES, KATHLEEN A.</i>	<i>351</i>	<i>441</i>	<i>W</i>	<i>56⁹⁰</i>
<i>8/86</i>	<i>MARK A. JONES, KATHLEEN A.</i>	<i>GANTT, WILLIAM MAYES</i>	<i>553</i>	<i>229</i>	<i>W</i>	<i>72⁵⁰</i>

City	G.M.D.	L.D.	L.L.	Dimensions	Acreage				
					Return	Deed	Plat	Comp.	Used
		<i>15</i>	<i>1083</i>						

Subdivision	Block	Lot	Plat Bk.	Page
		<i>6</i>	<i>21</i>	<i>114</i>

Brief Legal Description



Property Acquired From: 4C	MAP OLD: 1518	BLOCK	PAR 004	SUB L	15-18		4L
Acct. No. 104	NEW: 1506		257		Map	Block	Parcel

Date	Grantor (From)	Grantee (To)	D.B.	Pg.	Type	W.D. Cons
5/83	MUNN, ROBERT H.	HILLHOUSE, RONALD	375 351	74 561	Conclusive W	9 ⁰⁰
1/83	HILLHOUSE, RONALD	MURPHY, JAMES D.	375	75	W	56 ⁵⁰
3/84	MURPHY, JAMES D.	MURPHY, JUNE L.	394	290	W	-0-
12-29-86	MURPHY, JAMES D. & JUNE L.	LEMLEY, STEPHEN J. & BARBARA J.	1004 595	189 538	ReRec WD	77 ⁵⁰
5/91	LEMLEY, STEPHEN J. & BARBARA J.	GREGORY, JULIA A. & CHRISTOFF, DAVID G.	1004	190	W	80 ⁰⁰

City	G.M.D.	L.D.	L.L.	Dimensions	Acreage				
		15	1083		Return	Deed	Plat	Comp.	Used
Subdivision					Block	Lot	Plat Bk.	Page	
						7	21	113	
Brief Legal Description									



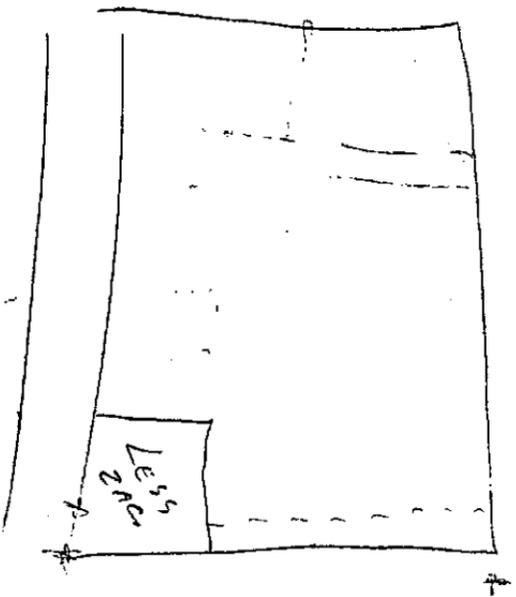
Name On Return:	MAP OLD: 1518	BLOCK	PAR 004	SUB C	FD-1 15-18		
Name On Deed:	NEW: 1506		258		Map	Block	Parcel 4C
Property Address:	Property Acquired From:						
Acquired By:	Deed _____ Will _____	Approximate Date Acquired:	Recorded Yes _____ No _____	D.B. _____ Pg. _____	Size: (Dim. or Ac.)		
Bounded By:	N.	S.	E.	W.			

Date	Grantor (From)	Grantee (To)	D.B.	Pg.	Type	W.D.Cons.
11/4/65	COLLINS, HEDEAT A McCLURE, WILLIAM C.	MUNN, ROBERT H	81	573		

City	G.M.D.	L.D.	L.L.	Dimensions	+2.07 AC Acreage +1.37 AC				
	890	15	1078 1083	1034 X 9 AC	Return	Deed	Plat	Comp.	Used
						15.0			15.5
Subdivision					Block	Lot	Plat Book	Page	
XX 11.38 AC XXX 10.79 AC									

Brief Legal Description: ~~X~~ PARCEL 15-7-22 B COMBINED PER OWNER & B.O.A REQUEST.
 RECALCULATED ACREAGE. 11-29-93 ~~X~~ PARCELS 15N05B-3E4 & 15N06-250 COMBINED PER
 OWNER & TAX ASSESSORS REQUEST. 8/14/07 ~~X~~ ADJUSTED ACREAGE PER PLATS IN OFFICE & PER
 TAXPAYERS RETURNS. 4/17/07

479/9429
RENEE MANN



65 7

1 1/2


Property Acquired From:	MAP BLOCK PAR SUB
Acct. No.	OLD: 15-9 25 NEW: 1506 260
	Call No

159		25
Map	Block	Parcel

Date	Grantor (From)	Grantee (To)	D.B.	Pg.	Type	W.D. Cons
2-19-92	BARNETT BANK OF ATLANTA	EDWARDS, W.H.	1138	159	LWD	8.0 5 lots
3/7/94	Edwards, W.H.	Graciela N. Pedersen, Laurence W.	1775	241	WD	10 ⁰⁰

City	G.M.D.	L.D.	L.L.	Dimensions	Acreage				
		15	1229 1228 1293		Return	Deed	Plat	Comp.	Used
						3.6			
Subdivision				1294	Block	Lot	Plat Bk.	Page	
							29	16	

Brief Legal Description



Name On Return:				15-9		25	
Name On Deed:		Photo		Call No.		Map Block Parcel	
Property Address:				Property Acquired From:			
Acquired By:	Deed Will	Approximate Date Acquired:	Recorded Yes No	D.B.	Pg.	Size: (Dim. or Ac.)	
Bounded By:	N.	S.	E.	W.			

Date	Grantor (From)	Grantee (To)	D.B.	Pg.	Type	W.D. Cons.
5/27	C & S	DEAN, CHARLES R.	217	451	LTD. WARRANTY	
	D					

3/90	SUNSET DEV CO., INC.	BARNETT BANK OF ATLANTA		884	610	DUP	187 ²⁰		
City	G.M.D.	L.D.	L.L.	Dimensions	(5.93 Acreage 12-51-51-43)				
					Return	Deed	Plat	Comp.	Used

Subdivision	Block	Lot	Plat Book	Page

Brief Legal Description:



Name On Returns: ~~Duplicate~~

Name On Deed:

2-44

Photo Call No.

FD-1

15-9 25

Map Block Parcel

Property Address:

Property Acquired From:

Acquired By: Deed Will Approximate Date Acquired: Recorded Yes No D.B. 56 Pg. 96 Size: (Dim. or Ac.)

Bounded By: N. S. E. W.

Date	Grantor (From)	Grantee (To)	D.B.	Pg.	Type	W.D.	Cons.
1972	Stephens, Lynn	Nowlin Tillman Jr.	124	169	w	150	00
3-27-73	Nowlin, Tillman Jr	Dean Charles	135	643	w	-	-
		C&S BANK	169	640	0	U	Per 12
City		G.M.D.	L.D.	L.L.	Dimensions	28.44 - Acreage 19.51	
		890	15	1227 1228 1293	49.7 AC	Return	Deed
Subdivision		1294				Plat	Comp
							Used
							83.5
						Block	Lot
						Plat Book	Page
Brief Legal Description: 194 40-80 AT.							
194 83.5							
194							



Return: Rt 3 Acworth

Photo Call No.

FD-1
 15-9 25
 Map Block Parcel

Name On Deed: STEPHENS, Lynn C.

Property Address: 5/8 SR 92

Property Acquired From:


Acquired By: Deed Will Approximate Date Acquired: _____ Recorded Yes No D.B. _____ Pg. _____ Size: (Dim. or Ac.) _____

Bounded By: N. _____ S. _____ E. _____ W. _____

Date	Grantor (From)	Grantee (To)	D.B.	Pg.	Type	W.D.Cons.
6/6/60	EDWARDS, Harold		56	96	WD	—
1972	STEPHENS, Lynn C.	Nowlin, Tillman, Jr.	124	169	WD	150°

City	G.M.D.	L.D.	L.L.	Dimensions	Acreage 83.5				
					Return	Deed	Plat	Comp.	Used
	890	15	1227 1228 1293			100		103	100
	Subdivision		1294		Block	Lot	Plat Book	Page	

Brief Legal Description: 85 Ac. LL 1227, 1228, 1293, 1294
LD 15



Property Acquired From:	MAP BLOCK	PAR SUB	15-18		4 S
Acct. No.	OLD: 1518	004 CS	Map	Block	parcel

NEW: 1506 259

FOUNTAINE & CO. 12-9-83

Date	Grantor (From)	Grantee (To)	D.B.	Pg.	Type	W.D. Cons
2/84	^{estate} McCURE, ALFRED M.	FOUNTAIN, LOIS	512	346	EXC deed	- 0 -
1/88	FOUNTAIN, LOIS	RIZK, SAHER	686	215	W	36. ⁰⁰
7/12/88	RIZK, SAHER	MIRASCO, INC	726	169	QC	- 0 -
6/1/93	MIRASCO, INC	WINTERS, ALVIN L. ^{DONNA L.}	1485	341	W/D	40. ⁰⁰

City	G.M.D.	L.D.	L.L.	Dimensions	Acreage				
					Return	Deed	Plat	Comp.	Used
			1083			1.96			1.96
Subdivision					Block	Lot	Plat Bk.	Page	
							28	208	

Brief Legal Description





Referenced & corrected Jan. 1962

Name On Return:	MAP OLD: 1509	BLOCK	PAR 028	SUB C
Name On Deed:	NEW: 1506		261	

15-9		28C
Map	Block	Parcel


Property Address:		Property Acquired From: 28A			
Acquired By:	Deed Will	Approximate Date Acquired:	Recorded Yes No	D.B. Pg.	Size (Dim. or Ac.)
Bounded By:	N.	S.	E.	W.	

Date	Grantor (From)	Grantee (To)	D.B.	Pg.	Type	W.D. Cons.
7/80	HICKS, JOE T.	ROUSE, MARVIN C. & STELLA B.	288	268	W	18'
12-88	ROUSE, STELLA B.	ROUSE, MARVIN C.	759	133	Qe	-
3/93	ROUSE, MARVIN C.	ROUSE, MARVIN	1422	319	W	-0-*

City	G.M.D.	L.D.	L.L.	Dimensions	Acreage	Return	Deed	Plat	Comp.	Used
		15	1238 1293	1.64 AC.	402		6081			6083
Subdivision					Block	Lot	Plat Book	Page		
							17	88		

Brief Legal Description: * FOR 93 TAX PARCEL 28M SPLIT FROM THIS PARCEL PER OWNER FOR MORTGAGE PURPOSES 10-19-92

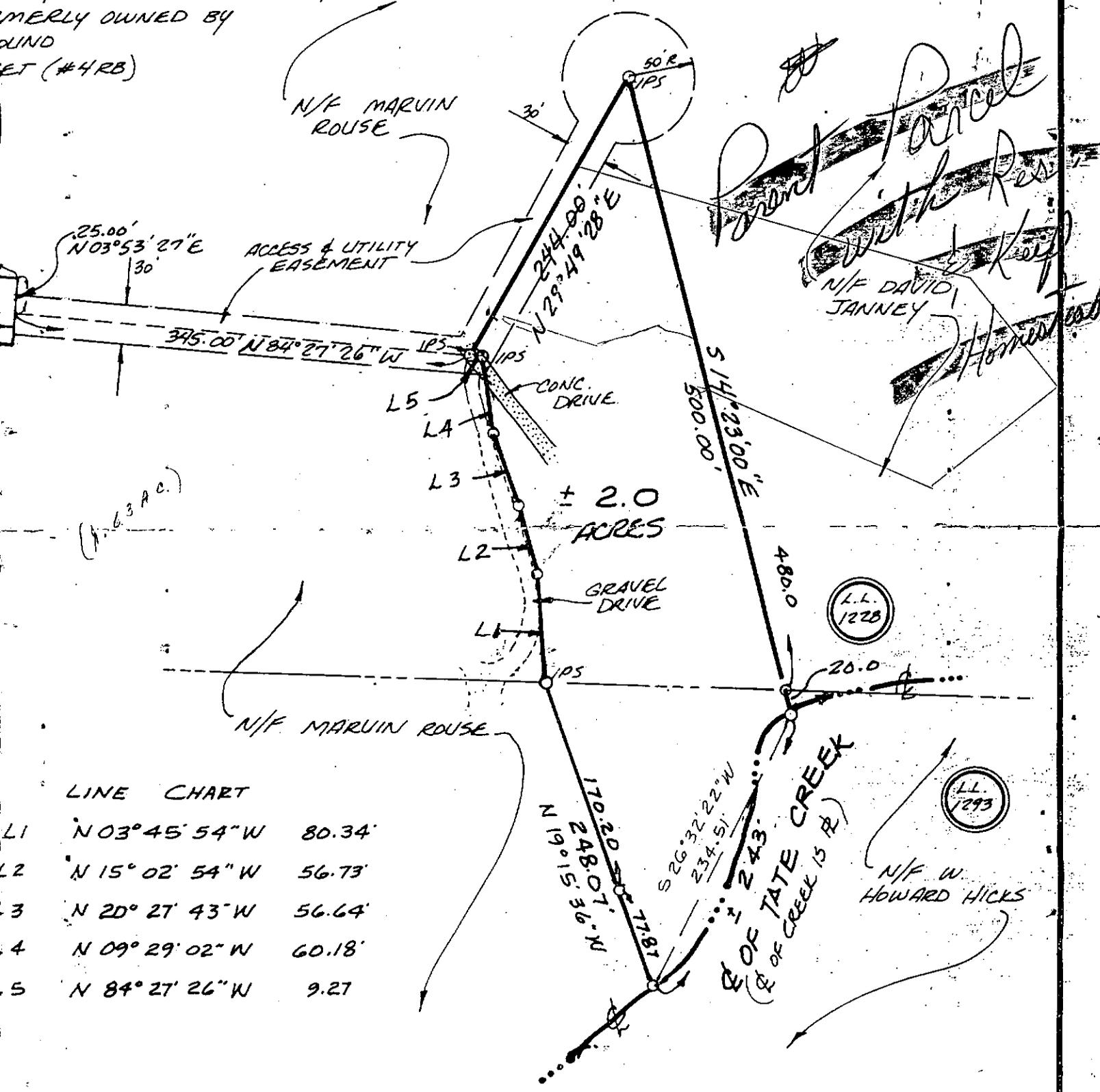
* 1993 DEED FROM ROUSE TO ROUSE ONLY COVERED 1.63 AC. OF THIS 2 AC. DID NOT SPLIT AT THIS TIME.



Marvin C. Rouse


Split
15-9-28C

WAY
MERELY OWNED BY
DUND
ET (#4RB)



LINE CHART

L1	N 03° 45' 54" W	80.34'
L2	N 15° 02' 54" W	56.73'
L3	N 20° 27' 43" W	56.64'
L4	N 09° 29' 02" W	60.18'
L5	N 84° 27' 26" W	9.27'



Property Acquired From: 15-9-28C	MAP BLOCK PAR SUB	15-9	28m
Aest. No. 28C	OLD: 15-9	28	M
	NEW: 15-06	261	A
		Map	Block Parcel

Date	Grantor (From)	Grantee (To)	D.B.	Pg.	Type	W.D. Cons
		ROUSE, MARVIN C.				

City	G.M.D.	L.D.	L.L.	Dimensions	Acreage 1.71 AC.				
			1228		Return	Deed	Plat	Comp.	Used
		15	1293				2		

Subdivision	Block	Lot	Plat Bk.	Page

Brief Legal Description: FOR 93 TAX THIS PARCEL SPLIT OUT PER OWNER FOR MORTGAGE PURPOSES. 10-19-92



Property Acquired From:
Acct. No.

Photo	Call No
-------	---------

15N06		263
Map	Block	Parcel


Date	Grantor (From)	Grantee (To)	D.B.	Pg.	Type	W.D. Cons		
8/25/04	SHEILA A. & DAVID G. MEADOWS	SHEILA A. & DAVID GREGORY MEADOWS, DAVID GLENN	7395	344	WD	-0-		
City	G.M.D.	L.D.	L.L.	Dimensions	Acreage			
		15	1228 1293	3.73 AC	Return	Deed	Plat Comp.	Used
Subdivision					Block	Lot	Plat Bk.	Page
Brief Legal Description								



Property Acquired From:	MAP	BLOCK	PAR	SUB	15-9		281
Acct. No.	OLD: 1509		028	D	Map	Block	Parcel
	NEW: 1506		Photo	Cell No			

	NEW: 1506		263				
--	-----------	--	-----	--	--	--	--

Date	Grantor (From)	Grantee (To)	D.B.	Pg.	Type	W.D. Cons					
5/24/93	DONNA & ALFRED JANNEY, DAVID A. &	DAVID G. MEADOWS, SHEILA A. &	1484	342	USD	151. ⁰⁰					
		WILSON, GLENN D. SR.									
5/24/93	ROUSE MARVIN C.	11 11 11 11	1511 1484	222 339	REREC USD	FOR 36 AC. 3. ⁰⁰					
5/26/93	DONNA & ALFRED JANNEY, DAVID A. &	SHEILA A. MEADOWS, DAVID G. &	5514 1511	191 223	CORR. REREC	—					
		WILSON, GLENN D. SR.									
7/13/04	WILSON, GLENN D. SR.	SHEILA A. MEADOWS, DAVID G. &	7271	487 489	QC'S	-0-					
	City	G.M.D.	L.D.	L.L.	Dimensions	Acreage	Return	Deed	Plat	Comp.	Used
			15	1228 1293	3.73 AC	4.71 AC					
Subdivision						Block	Lot	Plat	Bk.	Page	
Brief Legal Description											



Grand & Central Jan. 1902

Name On Return: _____
 Name On Deed: _____

Photo	Call No.
-------	----------

15-9		28D
Map	Block	Parcel

Property Address: _____ Property Acquired From: 28A

Acquired By: Deed Will Approximate Date Acquired: _____ Recorded Yes No D.B. _____ Pg. _____ Size: (Dim. or Ac.) _____


Bounded By: N. _____ S. _____ E. _____ W. _____

Date	Grantor (From)	Grantee (To)	D.B.	Pg.	Type	W.D. Cons.
7/80	HICKS, JOE J.	JANNEY, DAVID A. & DONNA	288	270	W	18 ⁰⁰
5-87	JANNEY, David A & Donna #	H. JANNEY, Alfred C	819	573	elud	168 ⁰⁰
8/89	JANNEY, ALFRED C.	JANNEY, DAVID A	819	577	W	-0-

City	G.M.D.	L.D.	LL.	Dimensions	3.12 AC	Acreage 5.04 AC.			
		15	1228		Return	Deed	Plat	Comp.	Used
			1293			5.827			5.83

Subdivision	Block	Lot	Plat Book	Page

Brief Legal Description: _____



Property Acquired From: 2163
Acct. No.


Photo	Call No
-------	---------

15N016		263A
Map	Block	Parcel

Date	Grantor (From)	Grantee (To)	D.B.	Pg.	Type	W.D. Cons
7/17/00	WILSON, GLENN D. SR.	SHIELA A. MEADOWS, DAVID G.	4253	134	QC	-0-

City	G.M.D.	L.D.	L.L.	Dimensions	Acreage				
		15	1228		Return	Deed	Plat	Comp.	Used
						.98			.98
Subdivision					Block	Lot	Plat Bk.	Page	

Brief Legal Description



Property Acquired From: 15-9-SOLD	MAP 1509	BLOCK	PAR 028	SUB L.K	15-9		28K
Acct. No.			Photo	Call No	Map	Block	Parcel
	NEW: 1506		264				

Date	Grantor (From)	Grantee (To)	D.B.	Pg.	Type	W.D. Cons
3/89	STELLA B. ROUSE, MARVIN EC.	LOIS J. E WRIGHT, EVERETT, M.	779	235	W	148 SS

City	G.M.D.	L.D.	L.L.	Dimensions	Acreage				
		15	1228		Return	Deed	Plat	Comp.	Used
						2.01			

Subdivision	Block	Lot	Plat	Bk.	Page

Brief Legal Description



Property Acquired From:
Acct. No.

Photo	Call No
-------	---------

15-6		265
Map	Block	Parcel

Date	Grantor (From)	Grantee (To)	D.B.	Pg.	Type	W.D.Cons
3/2/95	WILSON, LYNN M.	JULIAN, AULTA LEE	2038	206	QC	26.50
11/26/03	JULIAN, AULTA L.	GRISWOLD, KIMBERLY K.	*6729	458	QC	-0-
1/23/04	GRISWOLD, KIMBERLY K.	COSENZA, MICHAEL J.	*6909	282	QC	-0-
3/7/07	COSENZA, MICHAEL J.	GRISWOLD, KIMBERLY K.	9758	257	QC	-0-

City	G.M.D.	L.D.	L.L.	Dimensions	Acreage				
					Return	Deed	Plat	Comp.	Used
		15	1228			2.01			2.01

Subdivision	Block	Lot	Plat Bk.	Page

Brief Legal Description *INCOMPLETE LEGAL DESCRIPTION



Name On Return:	MAP	BLOCK	PAR	SUB	
	OLD: 1509		028	F	
Name On Deed:	NEW: 1506		265		

15-9		28F
Map	Block	Parcel

Property Address:	Property Acquired From: 28A				
Acquired By:	Deed Will: <input type="checkbox"/> <input type="checkbox"/>	Approximate Date Acquired:	Recorded Yes <input type="checkbox"/> No <input type="checkbox"/>	D.B. Pg.	Size: (Dim. or Ac.)
Bounded By:	N.	S.	E.	W.	

Date	Grantor (From)	Grantee (To)	D.B.	Pg.	Type	W.D. Cons.
1/82	DAVID & JANNEY, DONNA H.	DANIEL J. KARKOTSKY, JANET A.	316	626	W	18 ⁰⁰
8/19/85	KARKOTSKY, DANIEL J. & JANET A.	Lewis Wilson	481	660	W	20 ⁰⁰
12/86	WILSON, LEWIS G. estate	WILSON, LYNN M.	595	210	W	0 -

City	G.M.D.	L.D.	L.L.	Dimensions	Acreage						
					Return	Deed	Plat	Comp.	Used		
		15	1208			2.01				2.01	
Subdivision					Block	Lot	Plat Book	Page			

Brief Legal Description:




Property Acquired From:	MAP OLD: 1509	BLOCK	PAR 028 Photo	SUB G Call No	15-9 Map	Block	28G Parcel
Acct. No.	NEW: 1506		266				

Date	Grantor (From)	Grantee (To)	D.B.	Pg.	Type	W.D. Cons
1/6/93	KARKOTSKY, JANET ANN	ROBERT MICHAEL WATSON, JANET ANN	1379	67	QC	-0-
1/6/93	WATSON, ROBERT MICHAEL	WATSON, JANET ANN	1379	77	QC	-0-
5/30/01	CRUMLEY, JANET ANN F/K/A KARKOTSKY, JANET ANN	KIMBERLY JANETTE KARKOTSKY, DANA MICHELLE	4025	335	QC	-0-

City	G.M.D.	L.D.	L.L.	Dimensions	Acreage				
		15	1228		Return	Deed	Plat	Comp.	Used
						2.01			2.01
Subdivision					Block	Lot	Plat Bk.	Page	
							22	13	

Brief Legal Description



Name On Return:				15-9		28G	
Name On Deed:			Photo	Call No.	Map	Block	Parcel
Property Address:				Property Acquired From: 28A			
Acquired By:	Deed <input type="checkbox"/> Will <input type="checkbox"/>	Approximate Date Acquired:	Recorded Yes <input type="checkbox"/> No <input type="checkbox"/>	D.B. <input type="checkbox"/> Pg. <input type="checkbox"/>	Size: (Dim. or Ac.)		
Bounded By:	N.	S.	E.	W.			

Date	Grantor (From)	Grantee (To)	D.B.	Pg.	Type	W.D. Cons.					
1/82	JANNEY, DONNA H. & DAVID A.	ROUSE, STELLA B. & MARVIN C.	316	827	W	10 ⁰⁰					
10/84	ROUSE, STELLA B. & MARVIN C.	KARKOTSKY, DANIEL JOSEPH & JANET ANN	423	611	W	82 ⁹⁰					
1/86	KARKOTSKY, DANIEL J.	KARKOTSKY, JANET ANN	507	645	W	0-					
City		G.M.D.	L.D.	L.L.	Dimensions		Acreage				
			15	1228			Return	Deed	Plat	Comp.	Used
								2.01			2.01
Subdivision							Block	Lot	Plat Book	Page	
Brief Legal Description:											



Property Acquired From: 28J OLD: 1509 MAP BLOCK PAR SUB 028 J
 Acct. No. NEW: -1506 Lot: 267

15-9		28J
Map	Block	Parcel

Date	Grantor (From)	Grantee (To)	D.B.	Pg.	Type	W.D. Cons
1-3-86 11/84	JANNEY, DAVID A. & DONNA H.	BENTON, MARTIN J	*511 429	461 562	QCO W	-0- ¹⁰ 18
8-87	ROUSE, MARVIN C. & STELLA B.	" "	660	269	QC	-0-
9-87	BENTON, MARTIN J.	BARBRO, LEAMON PAUL & PAMELA K.	660	270	W	141.50
6/30/98	BARBRO, LEAMON PAUL & PAMELA K.	MANN, TIMOTHY V. & ANNETTE S.	3211	073	W/D	188.00/4
8/26/07	MANN, TIMOTHY V. & ANNETTE S.	COUTURE, HERBERT DANIEL & PAMELA DAWN	5614	195	WD	218.00

City	G.M.D.	L.D.	L.L.	Dimensions	Acreage	1.95 AC			
		15	1278		Return	Deed	Plat	Comp.	Used
						1.00			

Subdivision	Block	Lot	Plat Bk.	Page
			26	205

Brief Legal Description: For 86 fee added .95 AC, to this parcel same that there was 2 Exhibit "A's" that goes with deed 429/562 one for 1.0 AC & one for .95 AC #511-461 called for 1.00 ac. for Martin Benton



Property Acquired From:
Acct. No.

Photo	Call No
-------	---------

15-6		2108
Map	Block	Parcel

Date	Grantor (From)	Grantee (To)	D.B.	Pg.	Type	W.D. Cons
9/28/95	DUBIEL, ROBERT D.	LORELIE DRAKE, WILLIAM L. E	2219	144	W/D	124.50
4/97	DRAKE, LORELIE	DRAKE, WILLIAM LEE	2290	133	DC	-0-
10/19/01	DRAKE, WILLIAM LEE	ELAINE DRAKE, WILLIAM E	4886	234	Q/C	-0-
3/9/07	ELAINE DRAKE, WILLIAM E	FORD, ASHLEY	9491	453	WD	195.90

City	G.M.D.	L.D.	L.L.	Dimensions	Acreage	2.9314 AC ±			
			15	1228	Return	Deed	Plat	Comp.	Used

Subdivision	Block	Lot	Plat Bk.	Page
-------------	-------	-----	----------	------

Brief Legal Description



Name On Return:	MAP OLD: 1509	BLOCK	PAR .028	SUB .B.	15-9		28B
Name On Deed:	NEW: 1506		268		Map	Block	Parcel

Property Address:	Property Acquired From:				
Acquired By:	Deed Will: <input type="checkbox"/> <input type="checkbox"/>	Approximate Date Acquired:	Recorded Yes <input type="checkbox"/> No <input type="checkbox"/>	D.B. Pg.	Size: (Dim. or Ac.)
Bounded By:	N.	S.	E.	W.	

SEE 2231 348 QC

Date	Grantor (From)	Grantee (To)	D.B.	Pg.	Type	W.D.	Cons.
4/82	HAYGOOD & WILLIAMS <i>REMY</i>	DUBIEL, ROBERT D.	319	770	W	80	⁰⁰
4/82	DUBIEL, ROBERT D. <i>1/2 int.</i>	DUBIEL, KATHLEEN A. <i>1/2 int.</i>	320	328	W	-0-	
5/84	DUBIEL, KATHLEEN A.	DUBIEL, ROBERT D.	399	428	QC	-0-	

City	G.M.D.	L.D.	LL	Dimensions	Acreage <i>3.9 ±</i>				
		15	1228		Return	Deed	Plat	Comp.	Used
Subdivision					Block	Lot	Plat Book	Page	
Brief Legal Description:									



Found & Corrected June, 1982

Name On Return:				15-9		28B	
Name On Deed:		Photo		Call No.		Map Block Parcel	
Property Address:				Property Acquired From: 28A			
Acquired By:	Deed Will	Approximate Date Acquired:	Recorded Yes No	D.B. Pg.	Size: (Dim. or Ac.)		
Bounded By:	N.	S.	E.	W.			

Date	Grantor (From)	Grantee (To)	D.B.	Pg.	Type	W.D. Cons.
7/80	HICKS, JOE T.	CAMPERSON, RICHARD ALAN	288 660 JR.	266 265	CLWD W	-0-10 18-
5/81	CAMPERSON, RICHARD ALAN	DAVID A. & JANNEY, DONNA H.	660 305	264 704	CLWD W	-0-10 9-
9/81	JANNEY, DONNA H.	HARBOO, & WILLIAMS REALTY, INC.	311	368	W	14-00

City	G.M.D.	L.D.	L.L.	Dimensions	Acreage 2.9 AC.				
		15	1228		Return	Deed	Plat	Comp.	Used
						5.825			5.83
Subdivision					Block	Lot	Plat Book	Page	
							17	88	

Brief Legal Description:






Name On Return:	MAP . BLOCK . PAR . SUB OLD: 1509	028	A	15-9		28A
Name On Deed:	NEW: 1506	Photo	Call No	Map	Block	Parcel
		269				

Property Address:			Property Acquired From:			
Acquired By:	Deed Will	Approximate Date Acquired:	Recorded Yes No	D.B. Pg.	Size: (Dim. or Ac.)	
Bounded By:	N.	S.	E.	W.		

Date	Grantor (From)			Grantee (To)		D.B.	Pg.	Type	W.D. Cons.	
5/81	WHITE, JERRY R. & SHIRLEY K.	JANNEY, DAVID A. & DENNA H.		ROUSE, MARVIN C. & STELLA		660	269	dwd	-0- ¹⁰	
2/82	JANNEY, DAVID A. & DENNA H.	RICHARDSON, CECIL PAUL				305	705	W	4	
6/88	RICHARDSON, CECIL P.	RICHARDSON, CAROLYN H.				317	560	W	12 ⁵⁰	
City		G.M.D.	L.D.	L.L.	Dimensions	725	348	W	-0-	
			15	1228		2.01 AC. Acreage 6.03 AC.				
						Return	Deed	Plat	Comp.	Used
Subdivision						Block	Lot	Plat Book	Page	
								17	88	
Brief Legal Description:										



FD Dept 20

Name On Return:

Photo	Call No.

15-9		28A
Map	Block	Parcel

Name On Deed:

Property Address:

Property Acquired From:

Acquired By:	Deed Will	Approximate Date Acquired:	Recorded Yes No	D.B. Pg.	Size: (Dim. or Ac.)
--------------	-----------	----------------------------	-----------------	----------	---------------------


Bounded By:	N.	S.	E.	W.
-------------	----	----	----	----

Date	Grantor (From)	Grantee (To)	D.B.	Pg.	Type	W.D.Cons.
72	HICKS, HOWARD	HICKS, JOE T. + EDNA H.	132	367	W/O	20.80
8/79	HICKS, EDNA HILL	HICKS JOE T.	288	421	W	-
7/80	HICKS, JOE T.	JERRY R. & SHIRLEY K. WHITE	660 288	266 272	CLWD W	-0- 18 ⁰⁰

City	G.M.D.	L.D.	L.L.	Dimensions	Acreage				
					Return	Deed	Plat	Comp.	Used
		15	1228 1293			25.0			
Subdivision					Block	Lot	Plat Book	Page	
							17	88	

Brief Legal Description: *5 of SR #92*

Recorded July 1980
Found - Corrected Nov 1982



Property Acquired From:
Acct. No.

Photo	Call No
-------	---------

15N06		270
Map	Block	Parcel

Date	Grantor (From)	Grantee (To)	D.B.	Pg.	Type	W.D.Cons		
8/26/02	GRIGGS, DEBBIE L.	GRIGGS, PHILLIP A.	5043	472	QC	-0-		
8/26/02	GRIGGS, PHILLIP A.	GRIGGS, PHILLIP A. DEBBIE L.	5043	487	QC	-0-		
City		G.M.D.	L.D.	L.L.	Dimensions	Acreage		
						1.94 AC		
			15	1228				
Subdivision					Block	Lot	Plat Bk.	Page
							22	13
Brief Legal Description								



Name On Return:	MAP OLD: 1509	BLOCK	PAR 028	SUB E	15-9		28E
Name On Deed:	NEW: 1506		270		Map	Block	Parcel

Property Address:	Property Acquired From: 28B				
Acquired By:	Deed Will	Approximate Date Acquired:	Recorded Yes No	D.B. Pg.	Size (Dim. or Ac.)
Bounded By:	N.	S.	E.	W.	

Date	Grantor (From)	Grantee (To)	D.B.	Pg.	Type	W.D. Cons.			
7/81	JANNEU, DAVID A. & TANNA H.	NEJEDLU, ANTHONY E. & MAUREEN	305	211	W	16'-10"			
8/30/90	NEJEDLU, MAUREEN C. & ANTHONY E.	GRIGGS, DEBBIE L. & PHILLIP A.	2500	147	W/D	159.80			
8/16/02	GRIGGS, PHILLIP A.	GRIGGS, PHILLIP A. & DEBBIE L.	5013	487	DC	0			
	City	G.M.D.	L.D.	L.L.	Dimensions	1.94 AC Acreage			
			15	1228		1.94			
					Return	Deed	Plat	Comp	Used
									2.94
	Subdivision	Block	Lot	Plat Book	Page				
				22	13				
Brief Legal Description:									



FD-1

MAP	BLOCK	PAR	SUB
OLD: 1509		026	
NEW: 1506		271	

15-9		26
Map	Block	Parcel

26
32

On Millwood,
Return: Woodstock.

Name On
Deed:

Property
Address: 5/5 SR92

Property
Acquired From:

Acquired Deed ___ Approximate Recorded Size:
By: Will ___ Date Acquired: Yes ___ No ___ D.B. ___ Pg. ___ (Dim. or Ac.)


Bounded By: N. S. E. W.

Date	Grantor (From)	Grantee (To)	D.B.	Pg.	Type	W.D. Cons.
9/12/60	Low, Mrs. J. L.	Millwood, Bobby J. & Lillian Mae	57	278	WO	—

City	G.M.D.	L.D.	L.L.	Dimensions	*3.60 Ac Acreage				
out	890	15	1221 1228		Return	Deed	Plat	Comp.	Used
					6	4.64	4.64	4.64	4.64

Subdivision	Block	Lot	Plat Book	Page
			2	181

Brief Legal Description: 4.64 Ac LK 1221, 1228 KD 15
*1.04 AC SP TO RY PAR 2002 DEED 5491/288-6/6/63



55-442

LL 1156 1228 15-~~50~~

Bp. SW/10R LL1228, E along line
944 1228 330' to cor, N
along hedge NW 610' to cor, N 57 1/2°
B 335' to cor, N 80 1/4° E
423' to cor, 80 1/4° E 294'
on E line of LL 1228, N along
E line of LL 1228 to N line
of lot, N along E line of LL 1221
to S/S of Alabama Rd (6a-92)
W 1/4 along S/S " " 620' to
conditional line between prop of Clark
Low, N across LL 1221, 1164'
to N line of LL 1221, W along N
line of lot to NW/4 cor, S along
W line of LL 1221 to SW/4 cor
lot, Bury NW/4 cor of LL 1228
S along W line of LL 1228 to Bp


Name On Return:	MAP OLD: 1509	BLOCK	PAR 027	SUB A	15-9		27A
Name On Deed:	NEW: 1506		Photo 273	Call #	Map	Block	Parcel

Property Address:			Property Acquired From:				
Acquired By:	Deed Will	Approximate Date Acquired:	Recorded Yes No	D.B. Pg.	Size: (Dim. or Ac.)		
Bounded By:	N.	S.	E.	W.			

Date	Grantor (From)	Grantee (To)	D.B.	Pg.	Type	W.D. Cons.
10/81	WOODSTOCK CHRISTIAN CHURCH	BROWN, JOHN H.	304	2	W	15 ⁰⁰
1/24/05	BROWN, JOHN H. DR	NORTH GEORGIA VETERINARY PROPERTIES, LLC	7670	415	WTD	2 TRACTS 350. ⁰⁰

City	G.M.D.	L.D.	L.L.	Dimensions	X. 74 AC. Acreage 736				
		15	1221 1228		Return	Deed	Plat	Comp.	Used
Subdivision					Block	Lot	Plat Book	Page	

Brief Legal Description: *CORRECTED ACREAGE PER PLAT IN OFFICE 9/2/93



S.R. #92-OLD ALABAMA ROAD ~ 100' R/W

CHORD = 140.94
ARC = 141.00

TRACT CONTAINS
0.74 ACRES

LL.
1221

APPROX. L.L. LINE

LL.
1228

N00°21'40"W
250.00

LL.
1220

LL.
1229

250.00
S00°22'34"W 183.85

JOHN BROWN

WOODSTOCK CHRISTIAN CHURCH

141.00
S67°01'39"W

alt ~~15-9-16~~
15-9-27A

"F.I.A. Official Flood Hazard Map" Community No. 130424
Page 28, dated 8-20-70
shows this property not to be in an area having special flood hazards.




All matters of title are excepted:

SOUTHERN SURVEYING & MAPPING CO., INC.
4076 EBENEZER ROAD, N.E.
MARIETTA, GEORGIA 30066
PHONE 928-7759

SURVEY FOR

Dr. JOHN BROWN
926 6344

SUBD.		
LOT—	BLOCK—	UNIT—
LAND LOT— 1221 & 1228		
DISTRICT— 15th		SECTION— 2nd
COUNTY— CHEROKEE		STATE— GEORGIA
DATE— SEPT. 8, 1981		SCALE 1" = 100'
REVISED—		A 717-80



Name On Return:	MAP	BLOCK	PAR	SUB				
	OLD: 1509		013	A		15-9	13A	
Name On Deed:	NEW: 1506		274			Map	Block	Parcel

Property Address:	Property Acquired From:				
Acquired By:	Deed Will	Approximate Date Acquired:	Recorded Yes No	D.B. Pg.	Size: (Dim. or Ac.)
Bounded By:	N.	S.	E.	W.	


Date	Grantor (From)	Grantee (To)	D.B.	Pg.	Type	W.D. Cons.
2/82	WILLIAMS, H.L. & SON	ELLIOTT, COKE W.	317	371	W	45 ⁵⁰
1/1/96	ELLIOTT, COKE W.	SHIRLEE FUNDERBURK ENT., INC	2363	87	Coll W/D	
7/19/04	SHIRLEE FUNDERBURK ENT., INC	FUNDERBURK DOUG	7235	26	QC	-0-

City	G.M.D.	L.D.	L.L.	Dimensions	2.16 AC	Acreage 2.91 AC.			
		15	1221	X 1.24 AC 7.38 AC	Return	Deed	Plat	Comp	Used

Subdivision	Block	Lot	Plat Book	Page

Brief Legal Description: ~~X~~ ADJUSTED ACREAGE PER 1996 DEED 2363-87 6/12/98

EQUAD 6/17/98



Name On Return:

Photo	Call No.

15-9		13A
Map	Block	Parcel

Name On Deed:

Property Address:

Property Acquired From:

Acquired By:	Deed Will	Approximate Date Acquired:	Recorded Yes No	D.B. Pg.	Size: (Dim. or Ac.)
--------------	-----------	----------------------------	-----------------	----------	---------------------

Bounded By:	N.	S.	E.	W.
-------------	----	----	----	----

Date	Grantor (From)	Grantee (To)	D.B.	Pg.	Type	W.D. Cons.
5-9-75	LOWE, CHAS. L.	DOCKERY, GLENN & JANICE	179	771	W	12⁰⁰
10/9/75	Dockery, Glen et ux	Westbrook, Don	188	275	W	18⁰⁰
3/79	WESTBROOK, DON	H.L. WILLIAMS & SON INC.	259	314	W	35 ⁰⁰

City	G.M.D.	L.D.	L.L.	Dimensions	Acreage				
					Return	Deed	Plat	Comp.	Used
	890	15	1221					4.1	4.1

Subdivision	Block	Lot	Plat Book	Page

Brief Legal Description:



Property 15-9-13A
 Acquired From:
 Acct. No.

MAP BLOCK PAR SUB
 OLD: 1509 1 013 1B
 NEW: 1506 1 274 A
 Phone No. 11


15-9 13B
 Map Block Parcel

Date	Grantor (From)	Grantee (To)	D.B.	Pg.	Type	W.D. Cons
8/31/93	ELLIOTT, COKE W.	KINSKEY, MICHAEL L.	1585	32	WD	200. ⁰⁰
3/14/02	KINSKEY, MICHAEL L.	KAREN L. KINSKEY, MICHAEL L.	5242	28	W/D	-0-

City	G.M.D.	L.D.	L.L.	Dimensions	Acreage				
					Return	Deed	Plat	Comp.	Used
		<u>15</u>	<u>1221</u>				<u>119</u>		

Subdivision	Block	Lot	Plat Bk.	Page
			<u>45</u>	<u>96</u>

Brief Legal Description







Name On Return:	RT	MAP	BLOCK	PAR	SUB
	OLD: 1509			013	
Name On Deed:	LOWE	(NEW: 1506)		Photo	Call No.
				275	

FD-1

13

15.9		13
Map	Block	Parcel

23

Property Address:	N/S SR 92	Property Acquired From:	
Acquired By:	Deed <input type="checkbox"/> Will <input type="checkbox"/>	Approximate Date Acquired:	Recorded Yes <input type="checkbox"/> No <input type="checkbox"/>
			D.B. <input type="checkbox"/> Pg. <input type="checkbox"/>
Bounded By:	N. <input type="checkbox"/>	S. <input type="checkbox"/>	E. <input type="checkbox"/> W. <input type="checkbox"/>
			Size: (Dim. or Ac.)

Date	Grantor (From)	Grantee (To)	D.B.	Pg.	Type	W.D. Cons.
	LOWE, G. L.		46	423	WD	
2/76	LOWE, CHARLES, L.	WARREN L. CRAWFORD, ELIZABETH D.	192	500	W	30 ⁰⁰

City	G.M.D.	L.D.	L.L.	Dimensions	Acreage 10.3 AC				
	890	15	1221		Return	Deed	Plat	Comp.	Used
						444	444	444	444
Subdivision					Block	Lot	Plat Book	Page	
							2	55	
Brief Legal Description: 4.4 AC LL 1221 LD 15									



Name On Queen, J.
 Return: Acwo OLD: 1509
 Name On Deed: NEW: 1506
 MAP BLOCK PAR SUB
 014
 Date 276

FD-1
 15-9
 14
 Map Block Parcel

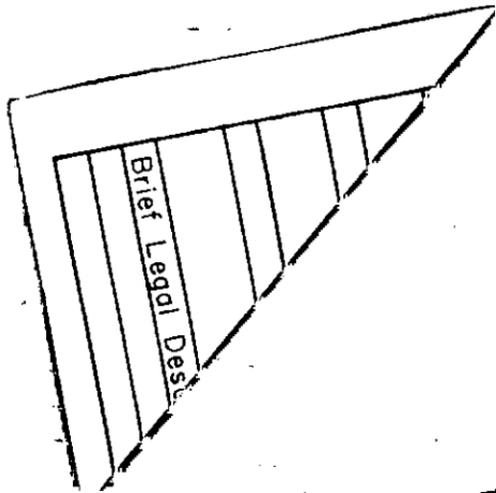
Property Address: N/5 SR 92
 Property Acquired From:
 Acquired By: Deed Will Approximate Date Acquired: Recorded Yes No D.B. Pg. Size (Dim. or Ac.)
 Bounded By: N. S. E. W.

Date	Grantor (From)	Grantee (To)	D.B.	Pg.	Type	W.D. Cons.
9/24/60	LOW, J. L. MRS.	Queen, Opal N.	57	483	WD	—
2/3/99	ESTATE QUEEN, JESSE B.	QUEEN, OPAL N.	3494	158	WD	-0-
11/17/04	QUEEN, OPAL N.	GRIM, GAYLE M.	7563	364 262	OC WD	1,500. ⁰⁰

City	G.M.D.	L.D.	L.L.	Dimensions	Acreage				
					Return	Deed	Plat	Comp.	Used
out	890	15	1221	11.63 AC 12.19 AC	12.2	12.2	12.2	12	12.2
Subdivision					Block	Lot	Plat Book	Page	
							82 2	88 188	

Brief Legal Description: 12.2 AC LL 1221 LD 15 * .012 AC[±] USED FOR R/W
PER 2002 DEED 5359-165 10/30/02 ** ADJUSTED ACREAGE PER 2004 DEED
7563-262 & PLAT 82-88 1/9/05

17



Brief Legal Des

Name On Return:	MAP. BLOCK	PAR. SUB	15-9		15
	OLD: 1509	015	Map	Block	Parcel
Name On Deed:	NEW: 1506	Photo	277	Call No.	


Property Address:	Property Acquired From:				
Acquired By:	Deed Will	Approximate Date Acquired:	Recorded Yes No	D.B. Pg.	Size (Dim. or Ac.)
Bounded By:	N.	S.	E.	W.	

Date	Grantor (From)	Grantee (To)	D.B.	Pg.	Type	W.D. Cons.
75	Simpson-Harwell	SIMPSON, MAX 1/3, Harwell, Ruth SIMPSON, MARTHA INC	191	379	W	-
76	Simpson, Max et al	Swins, Mickey & Lunsford, MN	201	693	W	-
23 1/78	Swins, Mickey & Lunsford ^{Mr.}	DIXIE SPEEDWAY INC.	232	782	W	10 ⁰⁰

City	G.M.D.	L.D.	L.L.	Dimensions	Acreage				
					Return	Deed	Plat	Comp.	Used

Subdivision	Block	Lot	Plat Book	Page
			11	169

Brief Legal Description:



FD-1
15-9 15

Name On ~~SIMPSON, Max~~ e
Return: LUNSFORD, M.A.
Name On
Deed: ~~R.L. MARRIOTT, GA.~~

Photo Call No.

Map Block Parcel

Property N/
Address: S SR 92

Property Acquired From:

Acquired By: Deed Will Approximate Date Acquired: Recorded Yes No D.B. Pg. Size: (Dim. or Ac.)

Bounded By: N. S. E. W.

R3 Leavitt

Date	Grantor (From)	Grantee (To)	D.B.	Pg.	Type	W.D. Cons.
1/3/69	SIMPSON, Max.		99	277	WD	5.50 RTT
9-17-71	MCCONNELL, W.M.K.	SIMPSON, Robert H and HARWELL, John B	116	534	WD	3.00/RTT
7-1-71	LUNSFORD, M.N.		114	691	WD	40.0/RTT
7-1-71	AVERS, W.J. Jr.		114	692	WD	40.0/RTT

City	G.M.D.	L.D.	LL.	Dimensions	Acreage 40.82				
	890	15	1155 1156 1221		Return	Deed	Plat	Comp.	Used
							74.7		74.7
Subdivision 1222				Block	Lot	Plat Book		Page	
							2	109	

Brief Legal Description: 74.7 AC LL 1155, 1156, 1221, 1222
LD 15
(Dixie Speedway)

18e/9b
44e/bb

4.5
4.7
17.4
11.1

42.7

Name On Return:

Name On Deed:

MAP BLOCK PAR SUB
 OLD: 1518 004 B
 NEW: 1506 278

FD-1
 15-18
 Map Block Parcel
 4B

Property Address:

Property Acquired From:

Acquired By: Deed: ___ Will: ___

Approximate Date Acquired:

Recorded Yes ___ No ___

D.B. ___ Pg. ___

Size: (Dim. or Ac.)

Bounded By:

N.

S.

E.

W.

Date	Grantor (From)	Grantee (To)	D.B.	Pg.	Type	W.D. Cons.
1/25/73	McCLURE, A.M.	POWELL, ROY	156	538	WD	170
12/30/84		Powell, Roy & Genevieve	439	254	WD	

City	G.M.D.	L.D.	L.L.	Dimensions	Acreage				
					Return	Deed	Plat	Comp.	Used
Subdivision					Block	Lot	Plat Book	Page	

Brief Legal Description:



Property
 Acquired From: 15-18
 Acct. No.

MAP BLOCK PAR SUB
 OLD: 1518 004 1 R
 NEW: 1506 279

<u>15-18</u>		<u>4R</u>
Map	Block	Parcel

Date	Grantor (From)	Grantee (To)	D.B.	Pg.	Type	W.D.Cons
2-86	McClure, Alfred M.	Banister, Bessie & Jack	512	348	E/D	-0-

City	G.M.D.	L.D.	L.L.	Dimensions	Acreage				
		15	1084		7.59 AC. 9.70 AC.	Return	Deed	Plat Comp.	Used
					9-76				

Subdivision	Block	Lot	Plat Bk.	Page
			28	206
			28	207

Brief Legal Description * FOR 89 TAX PARCEL 4T COMBINED PER REQUEST 1/14/88





FD-1

Name On: **McClure,**
 Return: **Woodstock,**
 Name On Deed:
 Property Address: **ON BASCOMB RD.**
 Acquired From:

MAP BLOCK PAR SUB
 OLD: 1518 --- 004
 NEW: 1506 280

15-18		4
Map	Block	Parcel

Property Address: **ON BASCOMB RD.**
 Acquired From:

Acquired By: Deed Will Approximate Date Acquired: Recorded Yes No D.B. Pg. Size: (Dim. or Ac.)

Bounded By: N. S. E. W.

Date	Grantor (From)	Grantee (To)	D.B.	Pg.	Type	W.D. Cons.
5/144	McClure, W.T.		41	147 137	WD	
10/85	McClure, A.M.	McClure, Marvin Jack	PER	Will		
1921/96	N/K/A DEBRA JEAN COLLINS. McClure, Debra Jean	" " "	2475 2441	66 118	REKEC QC	-0-

City	G.M.D.	L.D.	LL	"87" Dimensions	Acreage	Return	Deed	Plat	Comp.	Used
out	890	15	1085 1180	15.249c 10.257c 14AC± 13AC±	25 26 40	83	110		7A	7A
Subdivision			1185	60 AC±	Block	Lot	Plat Book	Page		

Brief Legal Description: ~~74~~ Ac ± LL 1083, 1084, 1085 LD 15

FOUND EGISE 5-17-89

24-977

See over

11-7-34

1/275

from J. M. Page list

LK 1080 and 201c

99 K/S 1081

1984 Duda

528-571

to Noel J. Padgett
10c. with occupier
Reduction

556-329

from Anne J Padgett
card, "some property"

Marvin Jack McClure

EXECUTOR OF

Alfred Milton McClure

LETTERS

15-18-4 N.C.

GEORGIA, Cherokee COUNTY

By the Honorable Judge of the Probate Court of said County.

To all to whom these Presents shall come or be made known—GREETING:

Know Ye, That on the 7th day of October, in the year of our Lord Nineteen Hundred and Eighty-Five, the last Will and Testament of Alfred Milton McClure, of said County, deceased, was exhibited in open Court, and in solemn form of law proved and admitted to record, a copy of which is hereunto annexed; and administration of all and singular the goods, chattels, credits, lands, and tenements of said deceased, was granted to Marvin Jack McClure


the Executor in and by said Will named and appointed, he having first taken the oath and performed all other requisites required by law, and, by order of said Court, and by virtue of these presents, legally authorized to administer the goods, chattels, credits, lands, and tenements of said deceased, according to the tenor and effect of said Will and Testament, and according to law, and he is not hereby required to render a true and perfect inventory of all and singular the goods, chattels, credits, lands, and tenements of the said deceased, appraised and returned to this Court according to law, and to render a true and correct account to the Judge of the Probate Court of said County of Cherokee acting and doings yearly, until said administration is fully completed.

In Witness Whereof, I have hereunto set my hand and affixed the seal of my office, this 7th day of October, 19 85

Willie Mae Johnson Judge of the Probate Court

Recorded October 7, 19 85

Willie Mae Johnson Judge of the Probate Court



Last Will and Testament

STATE OF GEORGIA

COUNTY OF CHEROKEE

I, ALFRED MILTON McCLURE, a resident of Cherokee County, Georgia, being of sound and disposing mind and memory do make this my Last Will and Testament, hereby revoking and annulling all other Wills and Codicils heretofore made by me.

I.

I desire and direct that my body be buried in the regular manner, suitable to my circumstances and condition in life.

II.

I desire and direct that all my just debts be paid without unnecessary delay, by my Executor hereinafter named and appointed.

III.

I give, bequeath and devise to my daughter, MAMIE LOIS FOUNTAIN, 2 acres located in the 15th District, 2nd Section of Land Lot 1083 being located at the intersection of the original line and the Northerly side of Bascomb Road; thence 210 feet along Bascomb Road, 410 feet parallel to the original line of Land Lot No. 1083, 210 feet parallel with Bascomb Road and 410 feet along the original line to the Northside of Bascomb Road, described in Warranty Deed from W. T. McClure to A. M. McClure recorded in Deed Book 41, Page 147, absolutely in fee simple. In the event my daughter, MAMIE LOIS FOUNTAIN, should not survive me, I give, bequeath and devise said property to MARVIN JACK McCLURE.

IV.

I give, bequeath and devise to DEBRA JEAN McCLURE 5 acres of my property located in the 15th District, 2nd Section, Land Lot 1084, located on the North side of Bascomb Road. Said 5 acres to be chosen by my Executor to fulfill this portion of my Will.

I further, give, bequeath and devise to MICHAEL JACK McCLURE 3 acres of land located in the 15th District, 2nd Section, Land Lot 1084, located on the Northside of Bascomb Road to be chosen by my Executor to fulfill this portion of my Will.

All the remainder of my property located in the 15th District, 2nd Section, Land Lot 1084, located on the Northside of Bascomb Road, I give, bequeath and devise to MARVIN JACK McCLURE, absolutely in fee simple. In the event that my son, MARVIN JACK McCLURE, does not survive me, I give, bequeath and devise said property to DEBRA JEAN McCLURE, MICHAEL JACK McCLURE and BESSIE McCLURE BANISTER, to share equally, per stirpes.

V.

I give, bequeath and devise to BESSIE McCLURE BANISTER, my daughter, all land located in the 15th District, 2nd Section, Land Lot 1084, located on the Southerly side of Bascomb Road, absolutely and in fee simple. In addition, I give, bequeath and devise to BESSIE McCLURE BANISTER, all household and personal property that I own, to be disposed of as she wishes at the time of my death. In the event my daughter, BESSIE McCLURE BANISTER, does not survive me, I give, bequeath and devise the above bequest to JACK BANISTER.

VI.

I give, bequeath and devise \$200.00 to each of the following: MILDRED SIMS, INEZ FREE, ESTON KUYKENDALL, GUYRENE LOWE and \$5.00 to JOHN WILLIAM McCLURE.

VII.

I hereby constitute and appoint my son, MARVIN JACK McCLURE, the sole executor of this my Last Will and Testament, and I expressly confer upon him power, as such, to administer my estate, excusing him from giving any bond, or making any returns to the Probate Court, and I expressly confer upon him the full authority and power to sell any part of my estate not hereinbefore specially devised, at public or private sale, with or without notice, as he may deem best, and without any order of court, making good and sufficient conveyances to the purchaser and holding the proceeds of the said sale to the same uses and trusts as hereinbefore declared in the several items of this my Will. I further expressly confer upon him the authority and power to borrow money for the use of my said estate, in any instance where he may think it necessary and proper, and to secure the same by lien, mortgage, security deed, or trust deed, or other form of security to or

upon any part of my estate, not hereinbefore specifically devised; this he may do without the order of any court.

VIII.

If for some reason, either physical or mental, the Executor named above is unable to act as Executor of my estate, or in the event he elects not to, I hereby constitute and appoint BESSIE McCLURE BANISTER as Executrix of this my Last Will and Testament and I expressly confer upon her all the powers, duties and immunities as set forth in the item above.

This the 14 day of ^{March} ~~March~~ 1985.
W.A. JW
April

AMM
Alfred Milton McClure (SEAL)
ALFRED MILTON McCLURE

The foregoing instrument, was signed, sealed, declared, and published by ALFRED MILTON McCLURE as his Last Will and Testament, in the presence of us, the undersigned, who, at his special instance and request, do attest as witnesses, after said testator had signed his name thereto, and in his presence, and in the presence of each other.


This the 14 day of ^{March} ~~March~~ 1985.
W.A. JW
April

Donna Andrews
Witness

3101 Kellogg Creek Rd Acworth, GA
Address *WJ* 30101

John Andrews
Witness

3101 Kellogg Creek Rd Acworth, GA
Address 30101




Property Acquired From:
Acct. No. 280

Photo	Call No
-------	---------

15-6		280A
Map	Block	Parcel

Date	Grantor (From)	Grantee (To)	D.B.	Pg.	Type	W.D. Cons
12/15/94	McCLURE MARVIN JACK	PATRICIA EPSTEIN, JACK R. E	1992	335	W/D	102.50
7/17/97	PATRICIA EPSTEIN, JACK R. E	DARLENE THRESHER, CHARLES I E	2778	182	W/D	122.00
3/28/02	DARLENE THRESHER, CHARLES I	CHRYS H. GRIFFIN, WILLIAM G. E	5219	3710	W/D	178.00

City	G.M.D.	L.D.	L.L.	Dimensions	Acreage				
		15	1084		Return	Deed	Plat	Comp.	Used
						2 ±			2 ±
Subdivision					Block	Lot	Plat Bk.	Page	
Brief Legal Description									



Property Acquired From:
Acct. No. <u>280</u>

Photo	Call No
-------	---------

<u>15-6</u>		<u>280B</u>
Map	Block	Parcel

Date	Grantor (From)	Grantee (To)	D.B.	Pg.	Type	W.D. Cons.
<u>6/28/96</u>	<u>McCLURE, MARVIN JACK</u>	<u>EHRENBERG, RONALD F.</u>	<u>2431</u>	<u>82</u>	<u>W/D</u>	<u>90.00</u>

City	G.M.D.	L.D.	L.L.	Dimensions	Acreage <u>2.47 AC.</u>				
		<u>15</u>	<u>1084</u>	<u>1.24 AC</u>	Return	Deed	Plat	Comp.	Used
					<u>5.00</u>				<u>5</u>
Subdivision					Block	Lot	Plat Bk.	Page	

Brief Legal Description



Property
 Acquired From:
 Aect. No. 280B

Photo Call No

15-6 280C
 Map Block Parcel

Date	Grantor (From)	Grantee (To)	D.B.	Pg.	Type	W.D. Cons
<u>3/14/97</u>	<u>EHRENBERG RONALD F.</u>	<u>REIDY, KRISTY K. & THOMAS P. JR.</u>	<u>2653</u>	<u>323</u>	<u>1st</u>	<u>34.90</u>
<u>5/24/00</u>	<u>THOMAS P. & REIDY, KRISTY K.</u>	<u>EHRENBERG, RONALD F. & YEAGER, MICHELLE R.</u>	<u>4157</u>	<u>88</u>	<u>WD</u>	<u>45.00</u>
<u>5/25/00</u>	<u>EHRENBERG, RONALD F.</u>	<u>YEAGER, MICHELLE R.</u>	<u>4164</u>	<u>138</u>	<u>Q/C</u>	<u>45.00</u>

City	G.M.D.	L.D.	L.L.	Dimensions	Acreage				
					Return	Deed	Plat	Comp.	Used
		<u>15</u>	<u>1084</u>				<u>1.36</u>		<u>1.36</u>
Subdivision					Block	Lot	Plat	Bk.	Page
						<u>TRACT 4</u>		<u>52</u>	<u>17</u>
Brief Legal Description									



Property
 Acquired From:
 Acct. No. 280B

Photo Call No

15-6 280D
 Map Block Parcel

REC
 1/29/05

Date	Grantor (From)	Grantee (To)	D.B.	Pg.	Type	W.D. Cons
1/9/97	EHRENBERG, RONALD F.	MICHELLE R. YEAGER, KYLE A. &	2653	325	W/D	32.90
12/6/99	MICHELLE R. YEAGER, KYLE A. &	YEAGER, MICHELLE R.	3939	1	QC	-0-
3/3/04	YEAGER, MICHELLE R.	KYLE A. YEAGER, MICHELLE R. &	6935	440	QC	-0-
3/3/04	KYLE A. YEAGER, MICHELLE R. &	YEAGER, MICHELLE R.	8464	310	QC	-0-

City	G.M.D.	L.D.	L.L.	Dimensions	Acreage				
					Return	Deed	Plat	Comp.	Used
		15	1084				1.17		1.17

Subdivision	Block	Lot	Plat	Bk.	Page
		TRACT 3		52	17

Brief Legal Description



Property Acquired From:
Acct. No. 280B

Photo	Call
-------	------

15106		280E
Map	Block	Parcel

Date	Grantor (From)	Grantee (To)	D.B.	Pg.	Type	W.D. Cons
11/4/97	Ehrenberg, Ronald F.	Charles R., III Hanson, Donna M.	2968 2884	304 122	CORR. WD	2990

City	G.M.D.	L.D.	L.L.	Dimensions	Acreage	Return	Deed	Plat	Comp.	Used
		15	1084		1.19 AC			123		123

Subdivision	Block	Lot	Plat Bk.	Page
		TRACT I	52	17

Brief Legal Description: ADJUSTED ACREAGE PER PLAT IN D.B. 29128-306 2/28/98




EXHIBIT A

FIELD BOOK 39, PAGE 48, FILE R0820

- LEGEND:
- 1) I.P.S. - IRON PIN SET (45 R.)
 - 2) I.P.F. - IRON PIN FOUND (45 R.)
 - 3) L.L. - LAND LOT LINE
 - 4) R/W - RIGHT OF WAY
 - 5) E - EASEMENT
 - 6) P - PROPERTY LINE
 - 7) R - RIGHT OF WAY
 - 8) P.P. - POWER (GROUND) PHONE BAR
 - 9) M/F - NOW OR FENCED PROPERTY POLE
 - 10) F - FENCE (APPROX. LOC.)
 - 11) B.L. - BUILDING LINE
 - 12) D.U. - DRAINAGE UTILITY LINE
 - 13) D.E. - DRAINAGE EASEMENT
 - 14) -

THE FIELD DATA UPON WHICH THIS PLAT IS BASED HAS A CLOSURE PRECISION OF ONE FOOT IN 10,000. PER ANGLE POINT AND WAS ADJUSTED USING THE COMPASS RULE.

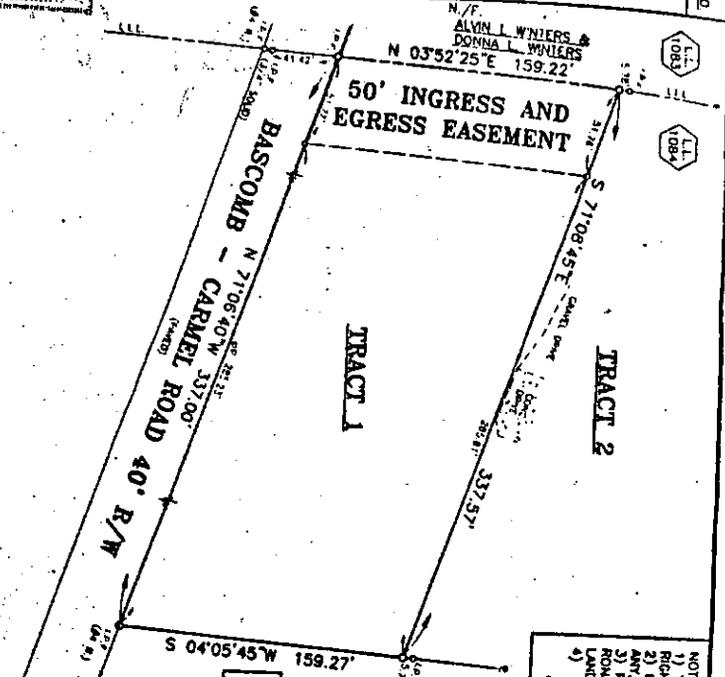
THIS PLAT HAS BEEN CALCULATED FOR CLOSURE AND FOUND TO BE ACCURATE WITHIN ONE FOOT IN 55,000 FEET.



11-8-91

AREA = 1.19 ACRES

ALL MATTERS OF TITLE ARE EXCEPTED



- NOTES:
- 1) THIS PLAT IS SUBJECT TO ALL EASEMENTS AND RIGHTS OF WAY PRIVATE AND PUBLIC STRUCTURES, IF ANY, ARE NOT SHOWN.
 - 2) UNDERGROUND UTILITIES AND/OR STRUCTURES, IF ANY, ARE NOT SHOWN.
 - 3) REFERENCE PLAT OF A BOUNDARY SURVEY FOR DONALD F. EMERBERG, DATED 7-8-96, BY: WHITLE LAND SURVEYING, INC.
 - 4)

N./F. JACK R. ESTLIN & ERIKKA ELDHORN

CHARLES R. HARRISON III & DONNA M. HARRISON

LOT SURVEY FOR:

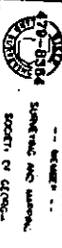
T.I.A. OFFICIAL FLOOD HAZARD MAP - COMMUNITY NO. 130224, PAGE 310. PARCELS 11-80 SHOWS THIS PROJECT NOT TO BE IN AN AREA HAVING SPECIAL FLOOD HAZARDS.

LOCATED IN LAND LOTS(S) 1084 DISTRICT - 15, SECTION - 2 CHEROKEE COUNTY, GEORGIA


PREPARED: OCTOBER 30, 1997

SCALE: 1" = 50'

BY: WHITLE LAND SURVEYING, INC. P.O. BOX 1164 CANTON, GEORGIA 30114 PHONE: (770) 478-8364




Rec. 1-26-98



Property Acquired From: 15-18	MAP BLOCK PAR. SUB OLD: 15-18 1 4 U
Acct. No.	NEW: 1506 281

15-18		4U
Map	Block	Parcel


Date	Grantor (From)	Grantee (To)	D.B.	Pg.	Type	W.D. Cons
7-87	McClure, A. M.	McClure, Michael J.	640	437	Ind.	-0-
9-87	McClure, Michael J.	Kay, Paul	1661	624	W	24.00
10/93	Kay, Paul D.	Howard R. TRUITT, KIMBERLY	1619	186	W	30.00
3/21/94	Panister, Bessie McClure	Howard R. TRUITT, Kimberly	(TO clear title) 1775	230	QCD	-0-
11/22/96	KIMBERLY TRUITT, HOWARD R.	CYNTHIA L. ARNETT-HUTTO, GEORGE M	2558	193	W/D	192.50
9/29/05	ARNETT-HUTTO, GEORGE	ARNETT-HUTTO CYNTHIA L	8218	322	QC	-0-
City		G.M.D.	L.D.	L.L.	Dimensions	Acreage
			15	1084		
Subdivision			Block	Lot	Plat Bk.	Page
Brief Legal Description						



Property Acquired From: Acct. No.	MAP BLOCK OLD: 1509 NEW: 1506	PAR SUB 028 H Photo Call No 282	15-9 Map	Block	28H Parcel
---	--	---	-------------	-------	---------------

Date	Grantor (From)	Grantee (To)	D.B.	Pg.	Type	W.D. Cons
10/83	HICKS, HOWARD	FLEMING, SAUNDRA H	370	88	W	27 ⁰⁰
12/9/97	Fleming, SAUNDRA H.	Fleming, A.R. E SAUNDRA H.	2950	53	DC	-0-


City	G.M.D.	L.D.	L.L.	Dimensions	Acreage			
		15	1292		Return	Deed	Plat Comp.	Used
						2.7		2.7
Subdivision					Block	Lot	Plat Bk.	Page
Brief Legal Description								



Property Acquired From:	MAP . BLOCK . PAR . SUB	15-19		25C
Acct. No.	OLD: 1519	025	.C	
	NEW: 1506	Photo 283	Call No	Map Block Parcel

Date	Grantor (From)	Grantee (To)	D.B.	Pg.	Type	W.D.Cons
11/83	BURRUSS, A.L. AUSTIN, CHESTER	LAKE KOINONIA, INC.	375	548	QC	16 ¹⁰

City	G.M.D.	L.D.	L.L.	Dimensions	Acreage				
		15	1291 1292		Return	Deed	Plat	Comp.	Used
						16.1			16.1
Subdivision					Block	Lot	Plat Bk.	Page	
"Lake"									
Brief Legal Description									



Property Acquired From: 25	MAP OLD: 1519	BLOCK	PAR 032	SUB	15-19		32
Acct. No.	NEW: 1506		Photo 284	Call No	Map	Block	Parcel

Date	Grantor (From)	Grantee (To)	D.B.	Pg.	Type	W.D. Cons		
8/84	BORRASS, ROAIN R.	KENNETH & PATRICIA RENE DAVIS	413	312	W	10 ⁷⁰		
9-88	Patricia Renee DAVIS, Kenneth &	Ward Quality Homes, Inc.	742	61	WD	25 ⁵⁰		
6-20-89	Ward Quality Homes INC	Ward, Anthony K.	800	229	WD	29 ⁵⁰		
3-19-90	Ward, Anthony K. 1/2 int.	Ward, Jeannie L. 1/2 int.	859	1010	QCD	0		
City		G.M.D.	L.D.	L.L.	Dimensions		Acreage	
			15	1291 1292	Return	Deed	Plat Comp.	Used
							2.35	2.3
Subdivision					Block	Lot	Plat Bk.	Page
Koinonia Lake						4	24	96
Brief Legal Description								




Property Acquired From: 23	MAP	BLOCK	PAR	SUB
Acct. No. 1533 Lake Koinonia Drive	OLD: 1519		034	
	NEW: 1506		Photo 285	Call No

15-19		34
Map	Block	Parcel

Date	Grantor (From)	Grantee (To)	D.B.	Pg.	Type	W.D. Cons
4/84	BURRUSS, ROBIN A.	DEROSA, ^{ROBERT J.} JEANNIE	399	453	W	10 ³⁰
10-491	DEROSA, Robert J. & Jeannie	HeilFron, Kevin Jay	1068	55	WO	198 ⁹⁰

City	G.M.D.	L.D.	L.L.	Dimensions	Acreage			
					Return	Deed	Plat Comp.	Used
		15	1292			2.2		2.2
Subdivision					Block	Lot	Plat Bk.	Page
Koinonia Lake Sub.						tract 3	24	96
Brief Legal Description								



Property Acquired From:	MAP	BLOCK	PAR	SUB
Acct. No.	SOLD: 1519		029	
	NEW: 1506		Prcto	Call No
			286	


15-19		29
Map	Block	Parcel

Date	Grantor (From)	Grantee (To)	D.B.	Pg.	Type	W.D. Cons
4/84	BURRUSS, ROBIN A.	EHRMANN, CHARLES H. ANGELA V.	399	452	W	13 ¹⁰
8-26-88	Ehrmann, Angela V.	Ehrmann, Charles H. Jr.	737	515	QCD	0
10-20-91	Ehrmann, Charles H. Jr. ANGELA VICKREY	Angela Vickrey Ehrmann Ehrmann, Charles H. Jr.	1121	86	WD	0
4/17/02	EHRMANN, CHARLES H. JR.	FENDIG, ALBERT	5295	317	WD	380.00
4/17/02	FENDIG, ALBERT	JANET WHITE & FENDIG, ALBERT	5295	341	Q/C	0

City	G.M.D.	L.D.	L.L.	Dimensions	Acreage			
		15	1229 1292		Return	Deed	Plat Comp.	Used
						2.80	2.8±	2.8

Subdivision	Block	Lot	Plat Bk.	Page
AIKIA Koinonia Lake S/D		street 2	24	96

Brief Legal Description



Spec. Aug, 1983

Property
 Acquired From:
 Acct. No.

MAP BLOCK PAR SUB
 OLD: 1519 025 B
 NEW: 1506 287

15-19		25B
Map	Block	Parcel

Date	Grantor (From)	Grantee (To)	D.B.	Pg.	Type	W.D. Cons
?	BURRUSS, A. L. AUSTIN, C. A.	BURRUSS, ROBIN A.	362	488	W	-0-
8/83	BURRUSS, ROBIN R.	KIRKLAND, ANTHONY	362	490	W	9 ³⁰
6/84	KIRKLAND, ANTHONY	KIRKLAND, MARGARET M.	405	96	W	-0-
6/84	KIRKLAND, ANTHONY	KIRKLAND, MARGARET	413	313	W	-0-
8-31-89	Kirkland, Margaret M.	Kirkland, Margaret M.	4817	101	WD	0

City	G.M.D.	L.D.	L.L.	Dimensions	Acreage				
		15	1229 1292		Return	Deed	Plat	Comp.	Used
						2.0			2
Subdivision					Block	Lot	Plat	Bk.	Page
Koinonia Lake						1	24		96
Brief Legal Description									



Property	MAP	BLOCK	PAR	SUB
Acquired From:	OLD: 1519		026	
Acct. No.			Photo	Call No
	NEW: 1506		288	

15-19		26
Map	Block	Parcel

Date	Grantor (From)	Grantee (To)	D.B.	Pg.	Type	W.D. Cons
2/88	FRIEDMAN, HARRIS A.	SWIMS, MICKEY	692	274	W	225.00

City	G.M.D.	L.D.	L.L.	Dimensions	Acreage				
		15	1229 1292		Return	Deed	Plat	Comp.	Used
								2±	2±
Subdivision					Block	Lot	Plat Bk.	Page	

Brief Legal Description




Property Acquired From: <i>1A</i>
Acct. No.

Photo	Call No
-------	---------

<i>15-19</i>		<i>26</i>
Map	Block	Parcel

Date	Grantor (From)	Grantee (To)	D.B.	Pg.	Type	W.D. Cons				
<i>10/84</i>	<i>ROBERT L. TRITT, IMA JEAN</i>	<i>HARRIS AVEN FRIEDMAN, ELIZABETH WILD</i>	<i>389</i>	<i>33</i>	<i>W</i>	<i>35⁰⁰</i>				
<i>7/84</i>	<i>HARRIS AVEN FRIEDMAN, ELIZABETH WILD</i>	<i>TRITT, ROBERT L.</i>	<i>413</i>	<i>570</i>	<i>W</i>	<i>-0-</i>				
<i>8/84</i>	<i>TRITT, ROBERT L.</i>	<i>FRIEDMAN, HARRIS AVEN</i>	<i>413</i>	<i>560</i>	<i>W</i>	<i>123⁰⁰</i>				
<i>8/84</i>	<i>FRIEDMAN, HARRIS AVEN</i>	<i>FRIEDMAN, ELIZABETH WILD</i>	<i>413</i>	<i>569</i>	<i>W</i>	<i>-0-</i>				
<i>8/84</i>	<i>FRIEDMAN, HARRIS AVEN</i>	<i>FRIEDMAN, ELIZABETH WILD</i>	<i>417</i>	<i>241</i>	<i>QC</i>	<i>-0-</i>				
<i>3-87</i>	<i>Friedman, Elizabeth W</i>	<i>Friedman, Harris A.</i>	<i>621</i>	<i>95</i>	<i>W</i>	<i>-0-</i>				
City		G.M.D.	L.D.	L.L.	Dimensions	Acreage				
			<i>15</i>	<i>1329</i> <i>1292</i>						
						Return	Deed	Plat	Comp.	Used
									<i>2 ±</i>	<i>2 ±</i>
Subdivision						Block	Lot	Plat Bk.	Page	
Brief Legal Description										



Property Acquired From: 1A	MAP BLOCK PAR SUB -OLD: 1519	027	
Acct. No. 15-19	NEW: 1506	Photo 289	Call No


15-19		27
Map	Block	Parcel

Date	Grantor (From)	Grantee (To)	D.B.	Pg.	Type	W.D. Cons
6/84	TRITT, ROBERT L. & IMA JEAN	BELL, RAY C. & LOIS K.	405	221	W	170 ⁰⁰

City	G.M.D.	L.D.	L.L.	Dimensions	Acreage				
					Return	Deed	Plat	Comp.	Used
		15	1239 1292	1.24 AC		2.42			2.42
Subdivision					Block	Lot	Plat Bk.	Page	
							26	37	

Brief Legal Description





Sheet of 1

Name On Return:	MAP OLD: 1519	BLOCK	PAR 001	SUB A
Name On Deed:	NEW: 1506		290	

15-19		1A
Map	Block	Parcel

Property Address: SR # 92	Property Acquired From:			
Acquired By: Deed Will	Approximate Date Acquired:	Recorded Yes No	D.B. Pg.	Size: (Dim. or Ac.)
Bounded By: N.	S.	E.	W.	

Date	Grantor (From)	Grantee (To)	D.B.	Pg.	Type	W.D. Cons.		
7/85 7/2	AYERS, W.J. JR. & FRASER, BENSON	TRITT, ROBERT L. & IMA JEAN	4415 125	659	W/D	6400		
2/82	JANNEY, DAVID	" " " " "	340	448	W	100		
1/31/97	TRITT, ROBERT L. & IMA JEAN	THE IMA JEAN TRITT LIVING TRUST	2634	337 335	QC's	-0-		
	City	G.M.D.	L.D.	L.L.	Dimensions	Acreage		
			15	1220 1229	20.3± 22.37 AC±	28 ac ±		
	Subdivision				Block	Lot	Plat Book	Page
Brief Legal Description: 0.029 AC ± USED FOR R/W PER 2002 DEED 5364-466. 10/30/02								

14 AC. OF LAKE

AGOS & BRASER

~~2507 700~~

R1 2⁵⁰ 700
89 6 1/2

R3

Property Acquired From: 290
Acct. No.

Photo	Call No
-------	---------

15N06		290A
Map	Block	Parcel

Date	Grantor (From)	Grantee (To)	D.B.	Pg.	Type	W.D. Cons
11/30/99	THE IMA JEAN TRITT LIVING TRUST	T.R. ZACHARY FUND, L.L.C.	3923	1	WD	499.50
6/20/01	T.R. ZACHARY FUND, L.L.C.	COLTEK, GARY	4631	17	Q/C	0
2/5/02	T.R. ZACHARY FUND, L.L.C.	THE IMA JEAN TRITT LIVING TRUST	500	484	D.W.P.	539.40

City	G.M.D.	L.D.	L.L.	Dimensions	Acreage				
					Return	Deed	Plat	Comp.	Used
		15	1229	162 AC		4.00	4.00		4

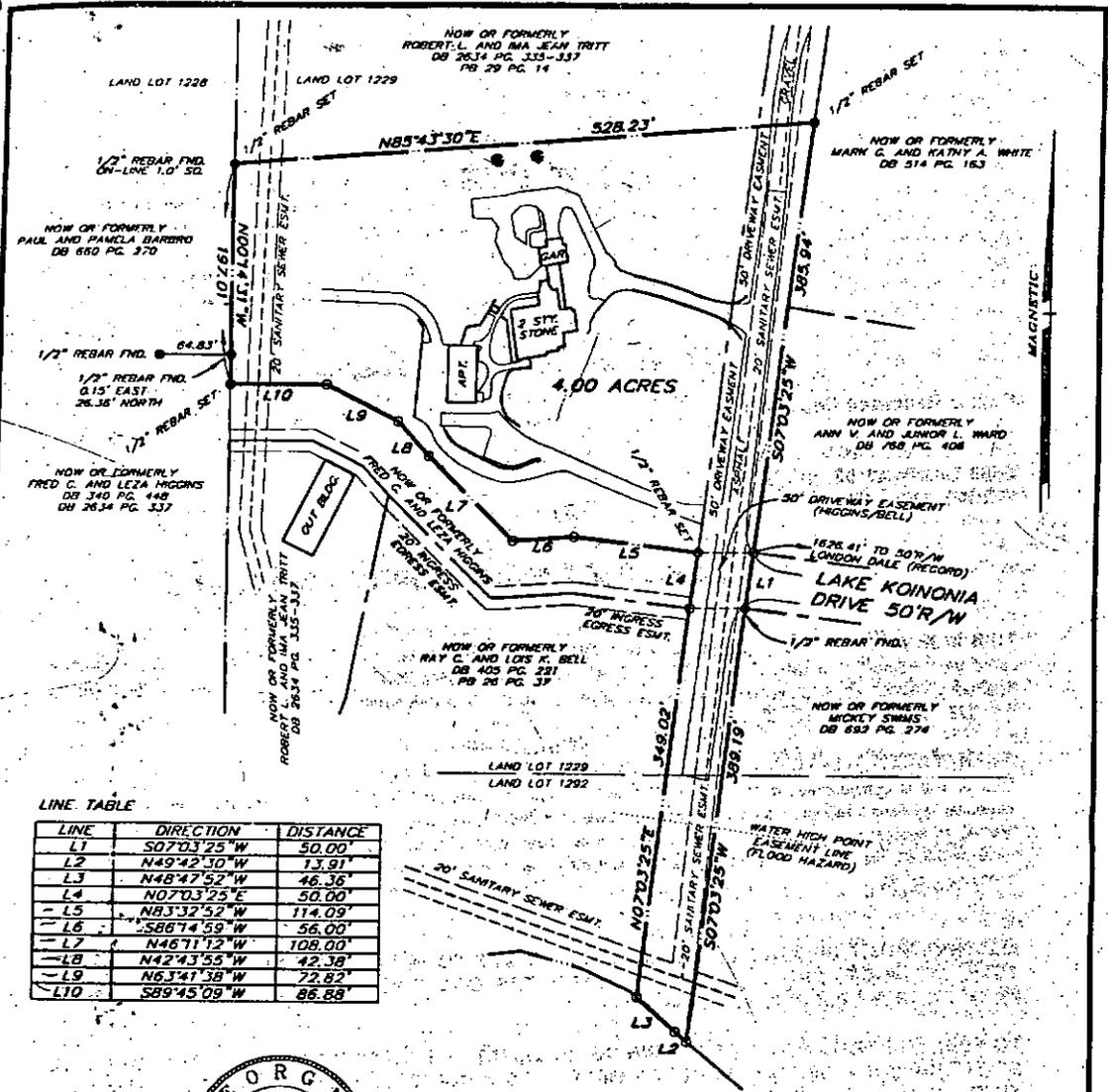
Subdivision	Block	Lot	Plat Bk.	Page
				ATTACHED

Brief Legal Description

100

100

EXHIBIT "B"




LINE TABLE

LINE	DIRECTION	DISTANCE
L1	S07°03'25" W	50.00
L2	N49°42'30" W	13.91
L3	N48°47'52" W	46.36
L4	N07°03'25" E	50.00
L5	N83°32'52" W	114.09
L6	S86°74'59" W	56.00
L7	N46°11'12" W	108.00
L8	N42°43'55" W	42.38
L9	N63°47'38" W	72.82
L10	S89°45'09" W	85.88



REDUCED



1" = 100'

NOTES:

TO THE BEST OF MY KNOWLEDGE, PART OF THIS PROPERTY IS LOCATED IN A SPECIAL FLOOD HAZARD AREA IN A FLOOD INSURANCE RATE MAP 13057C030R C, MAP REVISED 07/14/1992, THE FIELD DATA UPON WHICH THIS PLAT IS BASED HAS A CLOSURE PRECISION OF ONE PART IN 42,192 PARTS, AN ANGULAR PRECISION OF 00'01" TIMES THE SQUARE ROOT OF THE NUMBER OF ANGLES MEASURED. THIS PLAT HAS BEEN CALCULATED FOR CLOSURE AND IS FOUND TO BE ACCURATE WITHIN ONE PART IN 183,814 PARTS. THE EQUIPMENT USED FOR FIELD MEASUREMENTS WAS A DIGITAL TOTAL STATION AND ELECTRONIC DATA COLLECTOR. THIS IS TO STATE THAT THE PLAT SHOWN HEREON IS A TRUE AND CORRECT REPRESENTATION OF A SURVEY MADE UNDER MY SUPERVISION AND SAID PLAT IS ACCURATE TO THE BEST OF MY KNOWLEDGE. THIS PLAT HAS BEEN PREPARED IN CONFORMITY WITH THE MINIMUM REQUIREMENTS OF LAW FOR THE EXCLUSIVE USE OF THE PERSON, PERSONS, OR ENTITY NAMED HEREON AND MAY NOT BE USED BY ANY OTHERS, WITHOUT THE EXPRESSED WRITTEN PERMISSION OF THIS FIRM. THIS PLAT IS PREPARED FROM VISIBLE AND DISCOVERABLE SURFACE FEATURES, AND DOCUMENTS FURNISHED BY THE CLIENT OR THEIR REPRESENTATIVE AND/OR AGENT. A COMPLETE SEARCH OF PUBLIC AND PRIVATE RECORDS WAS NOT MADE BY THIS FIRM. ALL MATTERS OF TITLE ARE EXCEPTED.


SURVEY FOR
ROBERT L. TRITT
IMA JEAN TRITT


LAND LOT 1228, 1292; 15th DISTRICT, 2nd SECTION,
CHEROKEE COUNTY, GEORGIA
SCALE: 1"=100' 11 NOV 1999

REFERENCE: SET ADDENDS

ACCESS CONSULTANTS
LAND PLANNING CIVIL DESIGN LAND SURVEYING
167 DIALS DRIVE
WOODSTOCK, GA 30186-4530
TELEPHONE (770) 928-6796

Rec 12-7-99





4402 182
PG
15 NOV 4

FILED IN OFFICE
CLERK OF SUPERIOR COURT
CHEROKEE COUNTY, GA

01 JAN -3 PM 2: 59

BOOK 4402 PAGE 182

Anne M. Reneau

CHEROKEE COUNTY, GA.
REAL ESTATE TRANSFER TAX
PAID 43.00

DATE January 3, 2001

Anne M. Reneau
CLERK OF SUPERIOR COURT

Anthony Kirkland, Attorney at Law
707 Whitlock Ave., SW,
Building E, Suite 16 41
Marietta, GA. 30064 10-00
(770) 428-6380 #230

WARRANTY DEED

STATE OF GEORGIA
COUNTY OF COBB

THIS INDENTURE, made this 27 day of December, in the year of our Lord Two Thousand, between the IMA JEAN TRITT LIVING TRUST of the County of Cherokee, and the State of Georgia, as party or parties of the first part, hereinafter referred to as GRANTOR, and LAKE KOINONIA, INC. as party or parties of the second part, hereinafter referred to as GRANTEE (the words "Grantor" and "Grantee" to include their respective heirs, successors and assigns where the context requires or permits).

WITNESSETH, that the Grantor, for and in consideration of the sum of Ten Dollars and other valuable considerations (\$10.00) Dollars in hand paid at and before the sealing and delivery of these presents, the receipt whereof is hereby acknowledge, has granted, bargained, sold and conveyed, and by these presents does grant, bargain, sell and convey unto Grantee and Grantee's heirs and assigns, all the following described property, to wit:

ALL THAT TRACT OR PARCEL OF LAND lying and being in:
Land Lot 1229 and 1292 of the 15th District, 2nd section, Cherokee County, Georgia. Being a portion of a 35 acre lake, comprising 14 acres, more or less, of said lake. Said portion following the West line of Land Lot 1292 to the South shore line of said lake (normal water line); running thence Easterly along south shore line to Stancil (Burruss-Austin) line; thence Northerly to iron stake marking southeast corner of above described property. The right to the aforesaid lake is subject to the use of the same by the common owners of said lake. The above description according to plat by J.P. Phillips, Surveyor, February 12, 1959.

TO HAVE AND TO HOLD, the said bargained premises, together with all and singular the rights, members and appurtenances thereof, to the same being, belonging or in anywise appertaining, to the only proper use, benefit and behoof of Grantee herein, Grantee's heirs and assigns, forever in Fee Simple.

AND THE SAID Grantor, for Grantor's heirs, executors and administrators, will warrant and forever defend the right and title to the above-described property unto the said Grantee, Grantee's heirs and assigns, against the claims of all persons whomsoever. "Grantor" and "Grantee" are used for singular or plural, as context requires.

IN WITNESS WHEREOF, the said Grantor has hereunto set Grantor's hand and seal, the day and year first above written.

Signed, sealed and delivered
in the presence of:

Lindsey Geneva
Witness

IMA JEAN TRITT (Seal)
IMA JEAN TRITT LIVING TRUST by
IMA JEAN TRITT, TRUSTEE

Anthony Kirkland
Notary Public



Rec 1-4-2001



Property Acquired From:
Acct. No.

Photo	Call No
-------	---------

15ND6		290C
Map	Block	Parcel

Date	Grantor (From)	Grantee (To)	D.B.	Pg.	Type	W.D. Cons
5/13/07	FARAH, SUSAN	SECOND CHANCES OF STATESBORO, INC	9591	408	QC	-0-
5/4/07	SECOND CHANCES OF STATESBORO, INC.	FARAH, SUSAN	9608	46	LTD	-0-

City	G.M.D.	L.D.	L.L.	Dimensions	Acreage 3.38 AC				
		15	1229 1292		Return	Deed	Plat	Comp.	Used

Subdivision	Block	Lot	Plat Bk.	Page

Brief Legal Description



Property Acquired From: 290A
Acct. No.

Photo	Call No
-------	---------


15N06		290C
Map	Block	Parcel

Date	Grantor (From)	Grantee (To)	D.B.	Pg.	Type	W.D. Cons
3/1/04	THE IMA JEAN TRITT LIVING TRUST	AMBER EWEY RONGO, DAVID JOSEPH E	6905	1	WD	499. ⁵⁰
3/31/05	AMBER EWEY RONGO, DAVID JOSEPH E	THE IMA JEAN TRITT LIVING TRUST	7811	194	QC	-0-
2/27/06	THE IMA JEAN TRITT LIVING TRUST	FARAH, SUSAN J	8774 8594	354 146	REREC WD	497. ¹⁰
4/25/06	FARAH, SUSAN J.	THOMAS A. FARAH, SUSAN J.	8774	378	WD	-0-
11/13/06	THE IMA JEAN TRITT LIVING TRUST	SECOND CHANCES OF STATESBORD, INC.	9198	123	CORR DEED	-0-
4/30/07	SECOND CHANCES OF STATESBORD, INC	FARAH, SUSAN	9556	313	QC	-0-

City	G.M.D.	L.D.	L.L.	Dimensions	Acreage				
		15	1229 1292		Return	Deed	Plat	Comp.	Used
							3.38		3.38

Subdivision	Block	Lot	Plat Bk.	Page
			ATTACHED	

Brief Legal Description



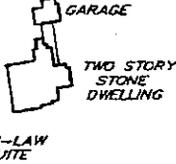
6905 003

LAND LOT 1228

LAND LOT 1229

NOW OR FORMERLY
ROBERT L. & IMA JEAN TRITT
DB 2634 PG. 335-337
PG 29 PG 14

NB5°43'30"E
397.92'
3.38 ACRES



IN-LAW SUITE

NOW OR FORMERLY
MARY G. & RUTH A. WHITE
DB 314 PG. 163

NOW OR FORMERLY
PAUL & PAMELA BARBERO
DB 660 PG. 270

1/2" REBAR END.
0.19" EAST
26.36' NORTH

1/2" REBAR END.
ON-LINE 1.0' SQ.

NB5°43'30"E
130.31'
NOW OR FORMERLY
ROBERT L. & IMA JEAN TRITT
DB 2634 PG. 335-337
PG 29 PG 14

NOW OR FORMERLY
FRED & LEZA WIGGINS
DB 234 PG. 333

NOW OR FORMERLY
ROBERT L. & IMA JEAN TRITT
DB 2634 PG. 335-337

NOW OR FORMERLY
RAY C. & LOIS H. BELL
DB 405 PG. 221
PG 26 PG 37

NOW OR FORMERLY
ANN V. & JAMES L. WARD
DB 768 PG. 405

1628.41' TO 50' R/W
LONDON DALE (RECORD)

NOW OR FORMERLY
MICKEY SIMMS
DB 692 PG. 274

LINE TABLE

LINE	DIRECTION	DISTANCE
L1	S07°03'25" W	50.00'
L2	N49°42'30" W	13.91'
L3	N48°47'52" W	46.36'
L4	N07°03'25" E	50.00'
L5	N83°32'52" W	114.09'
L6	S86°14'59" W	56.00'
L7	N46°11'12" W	108.00'
L8	N42°43'55" W	42.38'
L9	N63°41'38" W	24.62'

LAND LOT 1229
LAND LOT 1282

N07°03'25"E
349.02'

S07°03'25"W
380.19'

WATER HIGH POINT
EASEMENT LINE

30' SANITARY SEWER EASMT.


LAKE KOINONIA
NOW OR FORMERLY
ROBERT L. & IMA JEAN TRITT
DB 2634 PG. 335-337



NOTES:
1" = 100'
TO THE BEST OF MY KNOWLEDGE, PART OF THIS PROPERTY IS COVERED BY A SPECIAL FLOOD HAZARD AREA PER FLOOD INSURANCE RATE MAP (SOF) CONTROL C MAP REVISED DATE SEPT 14, 1990 THE FIELD DATA UPON WHICH THIS PLAT IS BASED WAS NOT ADJUSTED. THIS PLAT HAS BEEN CALCULATED FOR CLOSURE AND IS FOUND TO BE ACCURATE WITHIN ONE PART IN 10,000. PARTS THE EQUIPMENT USED FOR FIELD MEASUREMENTS WAS A DIGITAL TOTAL STATION AND ELECTRONIC DATA COLLECTOR. THIS IS TO STATE THAT THE PLAT SHOWN HEREON IS A TRUE AND CORRECT REPRESENTATION OF A SURVEY MADE UNDER MY SUPERVISION AND SAID PLAT IS ACCURATE TO THE BEST OF MY KNOWLEDGE. THIS PLAT HAS BEEN PREPARED IN CONFORMITY WITH THE MINIMUM REQUIREMENTS OF LAW FOR THE EXCLUSIVE USE OF THE PERSON, PERSONS, OR ENTITY IN WHOM HEREON AND MAY NOT BE USED BY ANY OTHERS WITHOUT THE EXPRESSED WRITTEN PERMISSION OF THIS FIRM. THIS PLAT IS PREPARED FROM VISIBLE AND DISCOVERABLE SURFACE FEATURES AND DOCUMENTS FURNISHED BY THE CLIENT OR THEIR REPRESENTATIVE AND, ON AGENT, A COMPLETE SEARCH OF PUBLIC AND PRIVATE RECORDS WAS NOT MADE BY THIS FIRM. ALL MATTERS OF TITLE ARE EXCEPTED.

SURVEY FOR
ROBERT L. TRITT
IMA JEAN TRITT
LAND LOT 1229, 1292; 15th DISTRICT; 2nd SECTION
CHEROKEE COUNTY, GEORGIA
SCALE: 1"=100' 01 JAN 1999 (ORIG.)
16 JUN 2002 (CHG. ACRES)
REFERENCE: SEE ADJOINERS

ACCESS CONSULTANTS
LAND PLANNING CIVIL DESIGN LAND SURVEYING
167 DIALS DRIVE
WOODSTOCK, GA 30188-4539
TELEPHONE (770) 028-6796



Property Acquired From: <u>290</u>
Acct. No.

Photo	Call No
-------	---------

<u>15N06</u>		<u>290D</u>
Map	Block	Parcel

Date	Grantor (From)	Grantee (To)	D.B.	Pg.	Type	W.D.Cons
<u>6/11/04</u>	<u>THE IMA JEAN TRITT LIVING TRUST</u>	<u>MARTHA ANN SWIMS, MICKEY D. &</u>	<u>7157</u>	<u>27</u>	<u>WD</u>	<u>150.⁰⁰</u>
<u>7/8/05</u>	<u>MARTHA ANN SWIMS, MICKEY D. &</u>	<u>MIA S. GREEN, MARSHALL &</u>	<u>8175</u>	<u>80</u>	<u>WD</u>	<u>-0-</u>

City	G.M.D.	L.D.	L.L.	Dimensions	Acreage				
		<u>15</u>	<u>1229</u>	<u>*.92 AC</u> <u>+.01 AC</u>	Return	Deed	Plat	Comp.	Used
						<u>1.537</u>			<u>1.54</u>
Subdivision					Block	Lot	Plat Bk.	Page	
							<u>85</u>	<u>194</u>	
Brief Legal Description <u>*ADJUSTED ACREAGE PER 2005 DEED 8175-80 9/29/05</u>									



Property Acquired From: **290D**
 Acct. No.

Photo Call No

15ND6 **290E**
 Map Block Parcel

Date	Grantor (From)	Grantee (To)	D.B.	Pg.	Type	W.D. Cons
8/10/04	MARTHA ANN & MICKEY D. SWIMS	MIA S. GREEN MARSHALL	7403	442	LSD	-0-

City	G.M.D.	L.D.	L.L.	Dimensions	Acreage				
					Return	Deed	Plat	Comp.	Used
		15	1229			.53			.53

Subdivision	Block	Lot	Plat Bk.	Page
			81	66

Brief Legal Description



Property Acquired From: 290
Acct. No.

Photo	Call No
-------	---------

15N06		290F
Map	Block	Parcel

Date	Grantor (From)	Grantee (To)	D.B.	Pg.	Type	W.D. Cons			
9/21/06	THE IMA JEAN TRITT LIVING TRUST 89.79% INT.	SECOND CHANCES OF STATESBORO, INC 10.21% INT	9083	209	DEED OF GIFT	-0-			
7/16/07	THE IMA JEAN TRITT LIVING TRUST SECOND CHANCES OF STATESBORO, INC	WHALE HWY 92, LLC	9730	248	LTD WD	1,611.70			
<p>DELETE ALL PARCELS USED FOR HERITAGE SPRINGS 4/16/08</p>									
City	G.M.D.	L.D.	L.L.	Dimensions	Acreage				
					Return	Deed	Plat	Comp.	Used
		15		1229' x 12-21 AC		13.06			13.06
Subdivision	Block	Lot	Plat	Bk.	Page				
Brief Legal Description									
*ADJUSTED ACREAGE PER 2007 DEED 9730-248 - 8/13/07									





Property Acquired From: 15-19	MAP	BLOCK	PAR	SUB
Acct. No.	OLD: 1519		001	L
	NEW: 1506		Photo 292	Call No

15-19		1L
Map	Block	Parcel

Date	Grantor (From)	Grantee (To)	D.B.	Pg.	Type	W.D. Cons
2-87	TRITT, ROBERT L & IMA JEAN	WARD QUALITY HOMES	657	127	W	27.50 25.00
4/88	WARD QUALITY HOMES, INC.	PATRICIA R. DAVIS, KENNETH E.	742	60	W	25.50
8/16/99	PATRICIA RENEE DAVIS, KENNETH E.	JOANN GROOMS, RAYMOND E.	3800	344	W/D	27.50
7/7/06	GROOMS, RAYMOND E	GROOMS, JOANN	8920	286	QC	-0-

City	G.M.D.	L.D.	L.L.	Dimensions	Acreage				
					Return	Deed	Plat	Comp.	Used
		15	1229						

Subdivision	Block	Lot	Plat Bk.	Page

Brief Legal Description



Property
 Acquired From: 15-19
 Acct. No.

MAP BLOCK* PAR SUB
 OLD: 1519 001 J
 NEW: 1506- 293

15-19		15
Map	Block	Parcel

Date	Grantor (From)	Grantee (To)	D.B.	Pg.	Type	W.D. Cons
3-5-86	Tritt, Robert L. & Irma Jean	White, Mark G. & Kathy A	514	163	WD	18.00
1/10/06	KATHY A. WHITE, MARK G.	PATRICIA BLACK, DUNMIRE, ROBERT	8641	365	WD	259.90

City	G.M.D.	L.D.	L.L.	Dimensions	Acreage				
		15	1229		Return	Deed	Plat	Comp.	Used
						1.07			

Subdivision	Block	Lot	Plat Bk.	Page

Brief Legal Description



Name On Return:	MAP BLOCK PAR SUB OLD: 1519	15-19	1D
Name On Deed:	NEW: 1506	294	
		Map	Block Parcel

Property Address:	Property Acquired From: 1A
-------------------	----------------------------

Acquired By:	Deed Will: <input type="checkbox"/> <input type="checkbox"/>	Approximate Date Acquired:	Recorded Yes <input type="checkbox"/> No <input type="checkbox"/>	D.B. Pg.	Size: (Dim. or Ac.)
--------------	--	----------------------------	---	----------	---------------------


Bounded By:	N.	S.	E.	W.
-------------	----	----	----	----

Date	Grantor (From)	Grantee (To)	D.B.	Pg.	Type	W.D.Cons.
1/80	ROBERT L. TRITT, IMA JEAN	DANNY R. NELMS, BRENDA J.	293	237	W	9 ⁰⁰

City	G.M.D.	L.D.	L.L.	Dimensions	Acreage				
		15	1229	1AC±	Return	Deed	Plat	Comp.	Used
								2	2±

Subdivision	Block	Lot	Plat Book	Page
		1	17	153

Brief Legal Description:



Property Acquired From: 294
Acct. No.

Photo	Call No
-------	---------

15N06		294A
Map	Block	Parcel

Date	Grantor (From)	Grantee (To)	D.B.	Pg.	Type	W.D. Cons
4/11/05	NELMS, ^{BRENDA J. F.} DANNY R. F.	NELMS, JASON	7895	139	DC	-0-
9/25/07	NELMS, JASON	NELMS, ^{CHRISTA B. F.} JASON A. F.	9881	39	DC	-0-

City	G.M.D.	L.D.	L.L.	Dimensions	Acreage				
			15	1229	Return	Deed	Plat	Comp.	Used
						1.00			1
Subdivision					Block	Lot	Plat Bk.	Page	
						2			
Brief Legal Description									



Name On Return:	MAP BLOCK PAR SUB	15-19		1E
Name On Deed:	OLD: 1519	001	E	
	NEW: 1506	295		

Property Address:	Property Acquired From: 1A
-------------------	----------------------------

Acquired By:	Deed Will	Approximate Date Acquired:	Recorded Yes No	D.B. Pg.	Size: (Dim. or Ac.)
--------------	-----------	----------------------------	-----------------	----------	---------------------


Bounded By:	N.	S.	E.	W.
-------------	----	----	----	----

Date	Grantor (From)	Grantee (To)	D.B.	Pg.	Type	W.D. Cons.
5/80	ROBERT L. & TRITT, IMA JEAN	GERALDINE S. & CAMPBELL, WILLIAM J.	288	75	W	275 ⁰⁰

City	G.M.D.	L.D.	L.L.	Dimensions	Acreage				
					Return	Deed	Plat	Comp.	Used
		15	1220	*1.88 AC		2.005			2

Subdivision	Block	Lot	Plat Book	Page

Brief Legal Description: *1.23 AC ± USED FOR R/W PER 2002 DEED 5491-278. 12/10/02



Property Acquired From:
Acct. No.

Photo	Call No
-------	---------


15ND6		296
Map	Block	Parcel

Date	Grantor (From)	Grantee (To)	D.B.	Pg.	Type	W.D. Cons
10/5/07	REES 464, LLC	AQUARIAN, LLC	9914	47B	LTD LSD	-0-

City	G.M.D.	L.D.	L.L.	Dimensions	Acreage	Return	Deed	Plat	Comp.	Used
		15	1220		1.28 A					

Subdivision	Block	Lot	Plat Bk.	Page

Brief Legal Description



Property Acquired From: 15-19-19	MAP	BLOCK	PAR	SUB	15-19		1M
Acct. No.	OLD: 1519		001	M	Map	Block	Parcel
	NEW: 1506		Photo	Call No			
				296			

Date	Grantor (From)	Grantee (To)	D.B.	Pg.	Type	W.D. Cons			
8/88	IMA JEAN & TRITT, ROBERT J.	WILSON HENRY JR.	735	483	W	500. ⁰⁰			
12/89	WILSON, HENRY JR.	PLANNED HEALTH, INC.	838	160	QC	-0-			
3/90	PLANNED HEALTH, INC.	THE CHATTAHOOCHEE BANK	854	535	Dwp	420. ⁰⁰			
7/91	THE CHATTAHOOCHEE BANK	NINETY TWO WEST, INC.	1023	100	LTD W/D	160. ⁰⁰			
4/30/97	NINETY TWO WEST, INC.	CONWAY, JAMES RALPH	2097	312	W/D	531. ⁰⁰			
4/15/05	CONWAY, JAMES RALPH	REES 4104, LLC	7854	346	LTD W/D	824. ²⁰			
	City	G.M.D.	L.D.	L.L.	Dimensions	Acreage			
			15	1220					
					Return	Deed	Plat	Comp.	Used
						1.28			
	Subdivision		Block	Lot	Plat	Bk.	Page		
Brief Legal Description									



FD#1

Name On Return: MAP BLOCK PAR SUB
 OLD: 1519 001 B

15-19		1B
Map	Block	Parcel

Name On Deed: NEW: 1506 297

Property Address: *S.R. #92* Property Acquired From:

Acquired By: Deed Will Approximate Date Acquired: Recorded Yes No D.B. Pg. Size: (Dim. or Ac.)

Bounded By: N. S. E. W.


Recorded Feb 83

Date	Grantor (From)	Grantee (To)	D.B.	Pg.	Type	W.D. Cons.
72	AYERS, W. J. JR. + FRASER BENS.	TRITT, MELVIN P. + DORIE V.	46	113	W/D	11.00
3/81	MELVIN POOL & TRITT, DORIE VIOLA	ROBERT TRITT, IMA JEAN	348	449	W	26.00
4/89	IMA JEAN & TRITT, ROBERT L.	TILLMAN, FLOYD E. & STINNETT, ROBERT A.	787	272	W	245.00

City	G.M.D.	L.D.	L.L.	Dimensions	Acreage				
		15	1220		Return	Deed	Plat	Comp.	Used
								110.00	

Subdivision	Block	Lot	Plat Book	Page
			6	157

Brief Legal Description:



Property Acquired From:
Acct. No.

Photo	Call No
-------	---------

15ND6		298
Map	Block	Parcel

Date	Grantor (From)	Grantee (To)	D.B.	Pg.	Type	W.D. Cons
1/24/05	BROWN, JOHN H. DR.	NORTH GEORGIA VETERINARY PROPERTIES, LLC	7670	415	WD	TRACTS 350. ⁰⁰

City	G.M.D.	L.D.	L.L.	Dimensions	Acreage 1.15 AC				
		15	1200		Return	Deed	Plat	Comp.	Used

Subdivision	Block	Lot	Plat Bk.	Page

Brief Legal Description




Name On Return:	MAP	BLOGK	PAR	SUB	15-19		1c
	OLD: 1519		001	C			
Name On Deed:	NEW: 1506		Photo	Call No.	Map	Block	Parcel
			298				

Property Address: S.R. #92	Property Acquired From:			
Acquired By: Deed <input type="checkbox"/> Will <input type="checkbox"/>	Approximate Date Acquired:	Recorded Yes <input type="checkbox"/> No <input type="checkbox"/>	D.B. <input type="checkbox"/> Pg. <input type="checkbox"/>	Size: (Dim. or Ac.)
Bounded By: N.	S.	E.	W.	

Date	Grantor (From)	Grantee (To)	D.B.	Pg.	Type	W.D.Cons.
7-2	AYERS, W.J. JR.	Westbrook, OSCAR.	125	617	W/D	8.50
3-14-74	Watkins, Oscar R.	Watkins, Delmar	159	649	W	15.00
9-15-71	Watkins, Delmar E.	Brown, Dr. John H.	225	638	WD	20.00

City	G.M.D.	L.D.	L.L.	Dimensions	Acreage 1.153 AC				
		15	1220		Return	Deed	Plat	Comp.	Used
						153			153
Subdivision					Block	Lot	Plat, Book	Page	
							<i>in</i>	<i>office</i>	

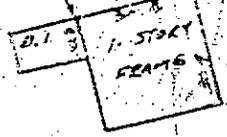
Brief Legal Description:



LAND LOT 1220
LAND LOT 1221

GEORGIA STATE HIGHWAY No. 90
100' R/W

N61°08'E
283.4




53.5

162.125
521.251

N0°15'W
195.0

352.0
S59°58'W

DR John W. Brown
926 6384



~~15-9-27A~~
15-19-1C

SURVEYED FOR
W. J. AYERS, JR., & BENSON FRASER

BEING 1.153 ACRES LOCATED IN LAND LOT 1220
15TH DISTRICT, 2ND SECTION
CHEROKEE COUNTY, GEORGIA


SURVEYED APRIL 19, 1972 BY
ROBERT T. WEAVER - SURVEYOR
MARIETTA, GEORGIA
SCALE 1" = 50'

In my opinion, this plat is a correct
recreation of the land that is and
has been previously located in with
the minimum standards and requirements
of law

Robert T. Weaver

Member Georgia Assoc. of Professional Surveyors

Burton - DeLoach, Watkins



Property Acquired From:	MAP BLOCK PAR SUB
Acct. No.	OLD: 1519
	NEW: 1506
	001 H
	Photo C 11 No 299

15-19 1H

15-19		
Map	Block	Parcel

Date	Grantor (From)	Grantee (To)	D.B.	Pg.	Type	W.D. Cons
7/83	JIMRSON-HARWELL et al	BOBO, ELWIN & ALAN	346	410	W	17 ¹⁰
5/31/07	d/b/a BOBO LEASING	d/b/a BOBO LEASING	9674	240	DC	-0-
5/31/07	BOBO, ELWIN & ALAN	BOBO LEASING, LLC	9674	242	WSD	310 ⁰⁰

City	G.M.D.	L.D.	L.L.	Dimensions	Acreage				
		15	1157	2.6 AC ±	Return	Deed	Plat	Comp.	Used
			1220		5.7	5.7±			5.7±

Subdivision	Block	Lot	Plat Bk.	Page
			21	216

Brief Legal Description



Property Acquired From: 299
Acct. No.

Photo	Call No

15ND6		299A
Map	Block	Parcel

Date	Grantor (From)	Grantee (To)	D.B.	Pg.	Type	W.D. Cons
10/14/05	d/b/a BOBO LEASING BOBO, ELWIN & ALAN	DEBI COBB, JOHN B. F	8324	338	WD	1650. ⁰⁰

City	G.M.D.	L.D.	L.L.	Dimensions	Acreage				
					Return	Deed	Plat	Comp.	Used
		15	1157 1220			3/4			3/4
Subdivision					Block	Lot	Plat Bk.	Page	

Brief Legal Description



Property
Acquired From:
Acct. No.

Photo	Call No
-------	---------

15N06		300
Map	Block	Parcel

Date	Grantor (From)	Grantee (To)	D.B.	Pg.	Type	W.D. Cons
12/29/04	1149 TATE COLE AUTO PARTS & GLASS MONROE, CARLTON M	CLIFTWOOD DEVELOPMENT, INC	7620	34	WD	2,850. ⁸⁰

DELETED
 ALL OF THIS
 USED FOR PHASE 1
 TOWNVIEW
 5/23/06

City	G.M.D.	P.D.	L.L.	Dimensions	Acreage				
					Return	Deed	Plat	Comp.	Used
			1157	1220					
			15	*15.41 AC					
Subdivision					Block	Lot	Plat	Bk.	Page
Brief Legal Description									
*ADJUSTED ACREAGE PER 2004 DEED 7620-34. 3/1/05									



Recorded 2-18-81

Name On Return:	MAP	BLOCK	PAR	SUB
	OLD: 1519		001	F
Name On Deed:	NEW: 1506		300	

15-19		1F
Map	Block	Parcel


Property Address:			Property Acquired From:		
Acquired By:	Deed <input type="checkbox"/> Will <input type="checkbox"/>	Approximate Date Acquired:	Recorded Yes <input type="checkbox"/> No <input type="checkbox"/>	D.B. <input type="checkbox"/> Pg. <input type="checkbox"/>	Size: (Dim. or Ac.)
Bounded By:	N.	S.	E.	W.	

Date	Grantor (From)	Grantee (To)	D.B.	Pg.	Type	W.D. Cons.
1/80	SIMPSON, ROBERT H. & HARWELL, JOHN B.	SIMPSON-HARWELL BLDGS, INC	299	659	W	23 ⁷⁰
11/83	SIMPSON-HARWELL BLDGS, INC	WILLIAMS BROTHERS AUTO SALVAGE, INC.	378	70	W	200 ⁰⁰
1/91	WILLIAMS BROTHERS AUTO SALVAGE, INC.	D/B/A TATE COLE AUTO PARTS & GLASS MONROE, CARLTON M.	939	45	W	950 ⁰⁰

City	G.M.D.	L.D.	L.L.	Dimensions	Acreage				
		15	1157 1,220	X15.88 AC	Return	Deed	Plat	Comp.	Used
						16.014			16.01

Subdivision	Block	Lot	Plat Book	Page

Brief Legal Description: X .13 AC ± USED FOR R/W PER 2003 DEED L655-455 3/17/04



22 700

Name On Return: **RT. 3** MAP BLOCK PAR SUB
 OLD: 1518 003

Name On Deed: **BANNISTER** NEW: 1506 301

KD-1 3

15.18		3
Map	Block	Parcel

Property Address: **ON BASCOMB RD.** Property Acquired From:

Acquired By: Deed Will Approximate Date Acquired: Recorded Yes No D.B. Pg. Size: (Dim. or Ac.)

Bounded By: N. S. E. W.

Date	Grantor (From)	Grantee (To)	D.B.	Pg.	Type	W.D. Cons.
7/3/68	McCLURE, A.M.		96	447	WD	
10/23/68	McCLURE, Jack.		98	443	WD of Corr	
10/31/05	BANISTER BESSIE M.	MARTHA ANN SWIMS, MITCHELL D.	8323	340	WD	36d. 20

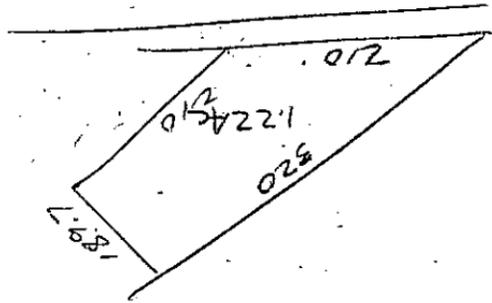
City	G.M.D.	L.D.	LL	Dimensions	Acres	Return	Deed	Plat	Comp.	Used
	890	15	1085 1148	*11.32 AC 9.44 AC	3.35				52.7	52.7
Subdivision					Block	Lot	Plat Book	Page		

Brief Legal Description: 52.7 Ac LL 1085, 1148 LD 15
 *ADJUSTED ACREAGE PER 2005 DEED 8323-340, 11/8/05

52.7

1.22

Plan 51.50



199.85
265

Property Acquired From: 15-18-2 MAP BLOCK PAR SUB
 OLD: 1518 003 C
 Acct. No. Photo Call No
 NEW: 1506 301 A

15-18 3C
 Map Block Parcel

Date	Grantor (From)	Grantee (To)	D.B.	Pg.	Type	W.D. Cons
12/11/92	BANISTER, BESSIE M.	MARTHA ANN SWIMS MITCHELL D.	1351	1103	W	548.00
12/31/02	SWIMS, MICKEY & MARTHA	d/b/a DIXIE LANDFILL SWIMS, MICKEY & MARTHA	NOT	REC	YET	

DELETE & COMB
 WITH SNODE-107
 OWNER & AT
 Request
 4/15/03
 PER ASSESSOR

City	G.M.D.	L.D.	L.L.	Dimensions	Acreage				
			1148		Return	Deed	Plat	Comp.	Used
			1085			24.91			
Subdivision					Block	Lot	Plat Bk.	Page	
							43	151	
Brief Legal Description									



Name On Return:	MAP BLOCK	PAR SUB	15-18		5	
	OLD: 1518	005	Map	Block	Parcel	
Name On Deed:	NEW: 1506	Photo	302			
Property Address:			Property Acquired From:			
Acquired By:	Deed Will	Approximate Date Acquired:	Recorded Yes No	D.B. Pg.	Size: (Dim. or Ac.)	
Bounded By:	N.	S.	E.	W.		

Date	Grantor (From)	Grantee (To)			D.B.	Pg.	Type	W.D. Cons.		
7/20/68	BANNISTER, BESSIE McClure	McCLURE, JACK -1			98	8	W	-		
12/4/00	McCLURE, JACK	LATHEM REALTY, INC			437B	399	W/D	20. ⁰⁰		
12/?/00	LATHEM REALTY, INC.	MARTHA SWIMS, MICKEY			437B	184	W/D	20. ⁰⁰		
City		G.M.D.	L.D.	L.L.	Dimensions		Acreage			
		890	15	1085 1148	210' x 315'		Return	Deed	Plat	Comp. Used
Subdivision					*1.26 AC	Block	Lot	Plat Book	Page	
Brief Legal Description: X ADJUSTED ACREAGE PER 2000 DEEDS 2/8/01 SEEM TO BE RECORDED OUT OF SEQUENCE										



LL 7085

15 LD

FD-1

VOID

Name On Return:

2-42 3
Photo Call No.

15-18
Map Block Parcel 5

Name On Deed: McCLURE, Jack

Property Address: N/5 BASCOMB RD.

Property - Acquired From:

Acquired By: Deed Will Approximate Date Acquired: Recorded Yes No D.B. Pg. Size Dim. or Ac.

Bounded By: N. S. E. W.

Date	Grantor (From)	Grantee (To)	D.B.	Pg.	Type	W.D.	Cons.
7/20/68	BANNISTER, Bessie M		98	8	WD		?

City	G.M.D.	L.D.	L.L.	Dimensions	Acreage				
					Return	Deed	Plat	Comp.	Used
	090	15	100	210 x 315					

Subdivision	Block	Lot	Plat Book	Page

Brief Legal Description: H/L LL1085 LD 15

897/86

Property Acquired From: 15-1012 MAP 1518 BLOCK
 Acct. No. NEW: 1506

PAR 004 SUB P
 Photo 303 Call No

15-18 4P
 Map Block Parcel

Date	Grantor (From)	Grantee (To)	D.B.	Pg.	Type	W.D. Cons
9/85	McCLURE, MARVIN JASON	McCLURE, MICHAEL S.	484 ⁵¹²	603 ³⁵⁰	W/D	43.50
7-87	McClure, Michael J.	Whittenbarger, David W.	651	49	W	59.30
7/89	Whittenbarger, David W.	Umberger, Jeff M.	811	224	W	2.00
5/30/02	Umberger, Jeff M.	Pearson, Tracy B.	5319	285	W/D	160.00
3/2/05	Pearson, Tracy B.	Pearson, Melinda C.	77716	491	W/D	165.00

City	G.M.D.	L.D.	L.L.	Dimensions	Acreage				
		15	1005		Return	Deed	Plat	Comp.	Used
						1.05			1.05
Subdivision					Block	Lot	Plat Bk.	Page	
							28	209	

Brief Legal Description



Name On Return:

MAP BLOCK PAR SUB
 OLD: 1518 003 A

15-18		3A
Map	Block	Parcel

Name On Deed:

NEW: 1506 304

Property Address:

Acquired From:

Acquired Deed By: Will

Approximate Date Acquired:

Recorded Yes No

D.B. Pg.

Size: (Dim. or Ac.)

Bounded By:


N.

S.

E.

W.

Date	Grantor (From)			Grantee (To)		D.B.	Pg.	Type	W.D. Cons.	
4/82	BANISTER, BESSIE McCLURE			BANISTER, JACK		320	107	W	-0-	
2/88	McCLURE, MARVIN JACK			" "		697	165	W	.15 AC 1.00	
3/91	BANISTER, JACK			DENISE H. & HUMPHREYS DERRICK BRIAN		968	42	W	80.40	
City		G.M.D.	L.D.	L.L.	Dimensions	Acreage				
			15	1085		Return	Deed	Plat	Comp.	Used
							DIM			1.15
Subdivision						Block	Lot	Plat Book	Page	
Brief Legal Description:										



15-18-4A sp TO (3A)

WARRANTY DEED

STATE OF GEORGIA, COUNTY OF CHEROKEE

THIS INDENTURE, made the _____ day of FEBRUARY _____, in the year one thousand nine hundred EIGHTY-EIGHT, between

MARVIN JACK McCLURE

of the County of CHEROKEE, and State of Georgia, as party or parties of the first part, hereinafter called Grantor, and

JACK BANISTER

as party or parties of the second part, hereinafter called Grantee (the words "Grantor" and "Grantee" to include their respective heirs, successors and assigns where the context requires or permits).

WITNESSTH that Grantor, for and in consideration of other good and valuable considerations and the sum of Ten and no/100 (\$10.00) Dollars in hand paid at and before the sealing and delivery of these presents, the receipt whereof is hereby acknowledged, has granted, bargained, sold, aliened, conveyed and confirmed, and by these presents does grant, bargain, sell, alien, convey and confirm unto the said Grantee.

All that tract or parcel of land lying and being in Land Lot 1085 of the 15th District, 2nd Section, Cherokee County, Georgia, being a tract of land containing .15 acre and being more particularly described as follows:

BEGINNING at a point located on the northerly right of way of Bascomb Carmel Road, which point is located 185.15 feet easterly from the intersection of the northerly right of way of Bascomb-Carmel Road and the west line of Land Lot 1085; thence North 49 degrees 35 minutes 04 seconds East 165.00 feet to a point; thence south 110 feet to a point located on the northerly right of way of Bascomb-Carmel Road; thence westerly along the northerly right of way of Bascomb-Carmel Road 120.00 feet to the point of beginning

GEORGIA, CHEROKEE COUNTY, CLERK SUPERIOR COURT
Filed in office this 21 day of March
19 88 at 9:45 M. Recorded in Book 697
Page 165 this 22 day of March 19 88
Annette Fleming
Clerk

Cherokee COUNTY, GA
REAL ESTATE TRANSFER TAX
PAID 1.00 ✓
DATE 3-21-88
Annette Fleming
CLERK OF SUPERIOR COURT

2/9 Sellus, Atkinson & Son
#5739
pd \$5.00

4A TO 3A

15-18-4A PRE OUT

TO HAVE AND TO HOLD the said tract or parcel of land, with all and singular the rights, members and appurtenances thereof, to the same being, belonging, or in anywise appertaining, to the only proper use, benefit and behoof of the said Grantee forever in FEE SIMPLE.


AND THE SAID Grantor will warrant and forever defend the right and title to the above described property unto the said Grantee against the claims of all persons whomsoever.

IN WITNESS WHEREOF, the Grantor has signed and sealed this deed, the day and year above written.

Signed, sealed and delivered in the presence of:

Sheda Adams
Unofficial Witness
Malone
Notary Public

Marvin Jack McClure (Seal)
MARVIN JACK McCLURE (Seal)
(Seal)



Rec 3-22-88

