

Property Acquired From:	MAP BLOCK PAR SUB OLD: 1516B	384	
Acct. No.	NEW: 1504D	Photo	Call No
		001	


15-10B		384
Map	Block	Parcel

Date	Grantor (From)	Grantee (To)	D.B.	Pg.	Type	W.D. Cons
1-11-91	EAGLE WATCH Ltd	Southern Development	945	177	WD	210 <sup>00</sup> 84 <sup>00</sup>
1-23-91	Southern Development Group, Ltd.	Good Mike D.	1035	203	WD	227 <sup>10</sup>
1-23-91	Good, Mike D.	Good, Suellen M. Good Good, Mike D. ?	1035	214	WD	0

City	G.M.D.	L.D.	L.L.	Dimensions	Acreage				
		15	708		Return	Deed	Plat	Comp.	Used

Subdivision	Block	Lot	Plat Bk.	Page
EAGLE WATCH SECT G UNIT I		1	39	46

Brief Legal Description




Property  
 Acquired From:  
 Acct. NO. 3296

MAP BLOCK PAR SUB  
 OLD: 1516B 385  
 NEW: 1504D 002

15-16B  
 Map Block Parcel  
 385

Date	Grantor (From)	Grantee (To)	D.B.	Pg.	Type	W.D. Cons
6-22-90	EAGLE WATCH LTD.	Vernon Homes, Inc.	879	169	WD	97 <sup>00</sup>
11-14-90	Vernon Homes, Inc.	Rudolph, Vernon L.	929	292	WD	155 <sup>50</sup>
11-14-90	Rudolph, Vernon L.	Rudolph, Vernon L. & Joyce H.	929	299	WD	0
11-16-92	Rudolph, Joyce H.	Rudolph, Vernon L.	1343	319	WD	0
11-16-92	Rudolph, Vernon L.	Rudolph, Vernon L. & Joyce H.	1343	328	WD	10 <sup>00</sup>

City	G.M.D.	L.D.	L.L.	Dimensions	Acreage				
					Return	Deed	Plat	Comp.	Used
		15	718 717						
Subdivision					Block	Lot	Plat Bk.	Page	
EAGLE WATCH SECT G. UNIT I						2	39	46	
Brief Legal Description									




Property Acquired From:	MAP BLOCK	PAR SUB		
Acct. No.	OLD: 1516B	386		
	NEW: 1504D	Photo	Call No	
		003		

15-116B		386
Map	Block	Parcel

Date	Grantor (From)	Grantee (To)	D.B.	Pg.	Type	W.D. Cons
10-27-90	EAGLE WATCH LTD.	Raines, Ronnie L. Builder, INC	800	247	WD	2 lots 5800
12-17-90	Raines, Ronnie L. Builder, INC	Wilson, Ronald Lee, Chom Sam Park	941	207	WD	155 <sup>50</sup>


City	G.M.D.	L.D.	L.L.	Dimensions	Acreage				
		15	717 718		Return	Deed	Plat	Comp.	Used
Subdivision					Block	Lot	Plat	Bk.	Page
EAGLE WATCH SECT G. UNIT I						3	39		46
Brief Legal Description									



Property Acquired From:	MAP	BLOCK	PAR	SUB
	OLD: 1516B		387	
Acct. No.	NEW: 1504D		Photo	Call No
			004	

15-16B		387
Map	Block	Parcel

Date	Grantor (From)	Grantee (To)	D.B.	Pg.	Type	W.D. Cons					
6-27-90	EAGLE WATCH LTD Builder, Inc	Raines Ronnie L. Builder, Inc.	880	249	WD	2 Lots 58 <sup>00</sup>					
11-27-90	Raines, Ronnie L.	Seward, Timothy P. Kendal H. Seward	929	79	WD	152 <sup>20</sup>					
11-27-90	Seward, Timothy P.	Seward, Timothy P. &	929	88	WD	0					
City		G.M.D.	L.D.	L.L.	Dimensions		Acreage				
			15	717			Return	Deed	Plat	Comp.	Used
Subdivision							Block	Lot	Plat Bk.	Page	
EAGLE WATCH SECT G. UNIT I								4	39	46	
Brief Legal Description											



Property Acquired From:	MAP A BLOCK	PAR SUB
Acct. No. 3290 Eagle Watch Div.	OLD: 1516B	388
	NEW: 1504D	005
		Call No


15-16B		388
Map	Block	Parcel

Date	Grantor (From)	Grantee (To)	D.B.	Pg.	Type	W.D. Cons
6-28-90	EAGLE WATCH LTD.	McKenzie-Perry Homes	880	442 T.W.C.	WD	10 lots 241 <sup>00</sup>
10-16-90	McKenzie-Perry Homes <sup>Inc</sup>	Bodie, James K.	923	188	WD	140 <sup>60</sup>
12-16-90	Bodie, James K.	Bodie, James K. <sup>Lisa S.</sup>	923	189	WD	0

City	G.M.D.	L.D.	L.L.	Dimensions	Acreage				
		15	717		Return	Deed	Plat	Comp.	Used

Subdivision	Block	Lot	Plat Bk.	Page
EAGLE WATCH SECT G. UNIT I		5	39	46

Brief Legal Description




Property Acquired From:	MAP BLOCK OLD: 1516B	PAR SUB 389	15-16B		389
Acct. No.	NEW: 1504D	Photo	Call No	Map	Block
		006			Parcel

Date	Grantor (From)	Grantee (To)	D.B.	Pg.	Type	W.D. Cons
6-27-90	EAGLE WATCH LTD.	Loren Construction Co. <sup>Inc</sup>	879	376	WO	8526 <sup>00</sup>
10-30-90	Loren Construction Co. <sup>Inc</sup>	Priddy, Greg S. <sup>Kelly M.</sup>	920	212	WO	620 <sup>62</sup>

City	G.M.D.	L.D.	L.L.	Dimensions	Acreage				
		15	717		Return	Deed	Plat	Comp.	Used

Subdivision	Block	Lot	Plat Bk.	Page
EAGLE WATCH SECT G. UNIT I		6	39	46

Brief Legal Description



Property Acquired From:                      MAP BLOCK PAR SUB  
 OLD: 1516B 390  
 Acct. No. NEW: 1504D 007


1516B		390
Map	Block	Parcel

Date	Grantor (From)	Grantee (To)	D.B.	Pg.	Type	W. D. Cons
6-27-90	EAGLE WATCH LTD.	Loren Construction Co. <sup>Inc.</sup>	879	376	WD	2 sheets 85'-00"
10-31-90	Loren Construction Co. <sup>INC</sup>	Deborah Brown Brown, William D. &	919	230	WD	14780

City	G.M.D.	L.D.	L.L.	Dimensions	Acreage				
		15	652 717		Return	Deed	Plat	Comp.	Used

Subdivision	Block	Lot	Plat Bk.	Page
EAGLE WATCH SECT G UNIT I		7	39	46

Brief Legal Description  
 \_\_\_\_\_  
 \_\_\_\_\_



Property Acquired From:	MAP BLOCK PAR SUB	15-16B	391	391
Aect. No. 3284 Eagle Watch Ltd	OLD: 1516B	Photo	Call No	
	NEW: 1504D		008	

Date	Grantor (From)	Grantee (To)	D.B.	Pg.	Type	W.D. Cons
6-25-90	EAGLE WATCH LTD	Raines, Ronnie L. Builder, Inc	881	55	WD	2 lots 54 <sup>00</sup>
4-30-91	RAINES, RONNIE L. BUILDER	O'Keefe, Brian P. <sup>Sharmank</sup>	995	157	W/A	130. <sup>00</sup>


City	G.M.D.	L.D.	L.L.	Dimensions	Acreage				
		15	717 718		Return	Deed	Plat	Comp.	Used
Subdivision 651, 652					Block	Lot	Plat	Bk.	Page
EAGLE WATCH SECT. G. UNIT I						8	39		40
Brief Legal Description									

1917

Property Acquired From:	MAP BLOCK PAR SUB OLD: 15168 392	1516B		392
Acct. No.	NEW: 1504D	Photo	Call No	
		Map	Block	Parcel

Date	Grantor (From)	Grantee (To)	D.B.	Pg.	Type	W.D. Cons
6-25-90	EAGLE WATCH LTD.	Raines, Ronnie L. Builder, Inc.	881	55	WN	2 lots 54 <sup>00</sup>
10-17-90	Raines, Ronnie L. Builder, Inc.	Cheryl L. Vel Ki K's May, Douglas A.	913	323	WN	140 <sup>20</sup>


City	G.M.D.	L.D.	L.L.	Dimensions	Acreage				
		15	651 652		Return	Deed	Plat	Comp.	Used
Subdivision					Block	Lot	Plat	Bk.	Page
EAGLE WATCH SECT G. UNIT I						9	39		46
Brief Legal Description									



Property Acquired From:	MAP BLOCK PAR SUB OLD: 1516B 393	15-16B	393
Acct. No.	NEW: 1504D	Map	Block Parcel
			393

Date	Grantor (From)	Grantee (To)	D.B.	Pg.	Type	W.D. Cons
6-28-90	EAGLE WATCH LTD	McKenzie-Perry Homes, Inc.	880	442	WD	10 lots 241 <sup>sq</sup>
10-31-90	McKenzie-Perry Homes, Inc.	Donna W. Benzley, William A. Benzley	919	289	WD	186 <sup>sq</sup>

City	G.M.D.	L.D.	L.L.	Dimensions	Acreage				
		15	651 652		Return	Deed	Plat	Comp.	Used
Subdivision					Block	Lot	Plat Bk.	Page	
EAGLE WATCH SECT G. UNIT I						10	39	46	
Brief Legal Description									



Property Acquired From:	MAP BLOCK	PAR SUB		
Acct. No.	OLD: 1516B	394		
	NEW: 1504D	Photo	Call No	
		011		


15-10B		394
Map	Block	Parcel

Date	Grantor (From)	Grantee (To)	D.B.	Pg.	Type	W.D. Cons
6-28-90	EAGLE WATCH LTD.	McKenzie - Perry Homes <sup>INC</sup>	880	442	WD	10 lots 241 <sup>00</sup>
11-16-90	McKenzie - Perry Homes	Rich, Robert J. & Barbara R.	Rich 925	322	WD	149 <sup>90</sup>

City	G.M.D.	L.D.	L.L.	Dimensions	Acreage				
					Return	Deed	Plat	Comp.	Used
		15	651						

Subdivision	Block	Lot	Plat Bk.	Page
EAGLE WATCH SECT G. UNIT I		11	39	4e

Brief Legal Description



Property Acquired From:	MAP BLOCK PAR SUB
Acct. No. - 3276	OLD: 1516B 395
NEW: 1504D	Photo Call No 012


15-11aB		395
Map	Block	Parcel

Date	Grantor (From)	Grantee (To)	D.B.	Pg.	Type	W.D. Cons
9-20-90	EAGLE WATCH LTD.	Loren Construction Co. <sup>Inc.</sup>	962	300	WD	24 <sup>62</sup>
11-30-90	Loren Construction Co. <sup>Inc.</sup>	Hart, Ned H.	930	288	WD	15 <sup>30</sup>
11-30-90	Hart, Ned H.	Hart, Ned H. <sup>Janice S.</sup>	930	148	QCD	0

City	G.M.D.	L.D.	L.L.	Dimensions	Acreage				
		15	651		Return	Deed	Plat	Comp.	Used

Subdivision	Block	Lot	Plat Bk.	Page
EAGLE WATCH SECT G. UNIT I		12	39	4e

Brief Legal Description



Property  
 Acquired From:  
 Acct. No.

MAP BLOCK PAR SUB  
 OLD: 1516B 396  
 NEW: 1504D 013


15-16B		396
Map	Block	Parcel

Date	Grantor (From)	Grantee (To)	D.B.	Pg.	Type	W.D. Cons
1-22-91	EAGLE WATCH LTD	LOREN CONST. CO. INC.	949	107	LTD. WD	9 LOTS 33220
9-30-91	Loren Const Co., Inc	Abrahamovitch, Jon E	1078	293	WD	150 <sup>00</sup>
9-30-91	Abrahamovitch, Jon E.	Colleen Abrahamovitch, Jon E.	1129	165	WD	8

City	G.M.D.	L.D.	L.L.	Dimensions	Acreage				
		15	651		Return	Deed	Plat	Comp.	Used


Subdivision	Block	Lot	Plat	Bk.	Page
EAGLE WATCH SECT G. UNIT I		13	39		46

Brief Legal Description



Property Acquired From:	MAP: BLOCK	PAR: SUB	15-10B		397
Acct. No.	OLD: 1516B	Photo	Map	Block	Parcel
	NEW: 1504D	Call No			
		014			

Date	Grantor (From)	Grantee (To)	D.B.	Pg.	Type	W.D. Cons					
7-9-90	EAGLE WATCH LTD.	(The) INC Wintergreen Company	883	63	WD	8 Lots 196 <sup>00</sup>					
10-25-91	(The) INC Wintergreen Company	Catherine's Kroll, David S. &	A. Kroll 1081	386	WD	174 <sup>00</sup>					
City		G.M.D.	L.D.	L.L.	Dimensions		Acreage				
			15	651			Return	Deed	Plat	Comp.	Used
Subdivision		Block		Lot	Plat	Bk.	Page				
EAGLE WATCH SECT. G. UNIT I				14	39		4e				
Brief Legal Description											




Property Acquired From:	MAP	BLOCK	PAR	SUB	1546B	398	
Acct. No.	OLD: 1516B		398				
	NEW: 1504D		Photo	Call No	Map	Block	Parcel
			015				

Date	Grantor (From)	Grantee (To)	D.B.	Pg.	Type	W.D. Cons
12/91	EAGLE WATCH LTD.	EAGLE WATCH HOME OWNERS ASSOCIATION	1115	33	LTD W/D	-0-

City	G.M.D.	L.D.	L.L.	Dimensions	Acreage				
		15	651		Return	Deed	Plat	Comp.	Used

Subdivision	Block	Lot	Plat Bk.	Page
EAGLE WATCH SECT G UNIT I			39	4e

Brief Legal Description \* LAND SCAPE AREA ONLY \*



Property Acquired From:	MAP BLOCK PAR SUB OLD: 1516B 399
Acct. No.	NEW: 1504D 016


1516B		399
Map	Block	Parcel

Date	Grantor (From)	Grantee (To)	D.B.	Pg.	Type	W.D. Cons
7-5-90	EAGLE WATCH LTD.	McLaughlin Construction Company	891	351	WD	2 lots 41 <sup>00</sup>
12-13-90	McLaughlin Const. Co.	Carol A. Kaul Kaul, Lowell Ross &	937	159	WD	146 <sup>70</sup>

City	G.M.D.	L.D.	L.L.	Dimensions	Acreage				
		15	6051		Return	Deed	Plat	Comp.	Used

Subdivision	Block	Lot	Plat Bk.	Page
EAGLE WATCH SECT G. UNIT I.		15	39	4e

Brief Legal Description



Property Acquired From:	MAP . BLOCK	PAR SUB
Acct. No.	OLD: 1516B	400
	NEW: 1504D	Photo Call No
		017


15-16B		400
Map	Block	Parcel

Date	Grantor (From)	Grantee (To)	D.B.	Pg.	Type	W.D. Cons
6-28-90	EAGLE WATCH LTD.	McKenzie-Perry Homes <sup>Inc</sup>	880	442	WD	10 lots 241 <sup>00</sup>
9-26-90	McKenzie-Perry Homes <sup>Inc</sup>	Smith, Kevin R. & Letitia <sup>A. Smith</sup>	906	341	WD	108 <sup>00</sup>

City	G.M.D.	L.D.	L.L.	Dimensions	Acreage				
		15	651		Return	Deed	Plat	Comp.	Used

Subdivision	Block	Lot	Plat Bk.	Page
EAGLE WATCH SECT G. UNIT I		16	39	46

Brief Legal Description




Property Acquired From: Acct. No. 1765 Jm MAP BLOCK, PAR SUB  
 OLD: 1516B 401 NEW: 1504D 018

15-116B		401
Map	Block	Parcel

Date	Grantor (From)	Grantee (To)	D.B.	Pg.	Type	W.D. Cons
6-28-90	EAGLE WATCH LTD.	McKenzie - Perry Homes Inc.	880	442	WD	10 sheets 241.00
9-14-90	McKenzie - Perry Homes Inc.	Gudron Vengling, Theodore F. & Gudron	915	54	WD	0
9-25-92	Gudron Vengling Vengling, Theodore F. &	Gudron (St. Ten. of Suv.) Vengling, Theodore F. &	908	265	WD	118.00

City	G.M.D.	L.D.	L.L.	Dimensions	Acreage				
					Return	Deed	Plat	Comp.	Used
		15	651						
Subdivision					Block	Lot	Plat	Bk.	Page
EAGLE WATCH SECT. G. UNIT I						17	39		46
Brief Legal Description									




Property Acquired From:	MAP BLOCK PAR SUB OLD: 1516B 402	1516B	402
Acct. No.	NEW: 1504D	Map	Block Parcel

Date	Grantor (From)	Grantee (To)	D.B.	Pg.	Type	W.D. Cons
7-19-90	EAGLE WATCH LTD.	Loren Construction Co., Inc	886	86	WD	3 photos 88 <sup>00</sup>
10-31-90	Loren Const. Co., Inc	Stephanie K. Hayes Hayes, D. Michael &	920	228	WD	68 <sup>00</sup>

City	G.M.D.	L.D.	L.L.	Dimensions	Acreage				
					Return	Deed	Plat	Comp.	Used
		15	651						

Subdivision	Block	Lot	Plat Bk.	Page
EAGLE WATCH SECT G. UNIT I		18	39	46

Brief Legal Description



Property Acquired From:	MAP BLOCK	PAR SUB
Acct. No.	OLD: 1516B	403
	NEW: 1504D	Photo Call No
		020


1516B		403
Map	Block	Parcel

Date	Grantor (From)	Grantee (To)	D.B.	Pg.	Type	W.D. Cons
1-9-90	EAGLE WATCH LTD	(The) Inc. Wintergreen Company	883	63	WD	8 Lots 196 <sup>00</sup>
2-25-91	(The) Div Wintergreen Company	(Geraldine A.) Mark Kobrady, Alex &	Sm A 11/e 965	6	WD	147 <sup>70</sup>

City	G.M.D.	L.D.	L.L.	Dimensions	Acreage				
		15	051		Return	Deed	Plat	Comp.	Used

Subdivision	Block	Lot	Plat Bk.	Page
EAGLE WATCH SECT G. UNIT I		19	39	46

Brief Legal Description



Property Acquired From:	MAP	BLOCK	PAR	SUB
Asst. No. 1711 <i>Indian Rider Drive</i>	OLD: 1516B		404	
	NEW: 1504D		Photo 021	Call No


15-16B		404
Map	Block	Parcel

Date	Grantor (From)	Grantee (To)	D.B.	Pg.	Type	W.D. Cons
7-12-90	EAGLE WATCH LTD.	Crawford Robert <sup>Inc</sup> G.	883	161	WD	8 lots 184 <sup>00</sup>
3-29-91	Crawford, Robert G. <sup>Inc</sup>	Smith, Paul R. <sup>Mary O. Smith</sup>	976	16	WD	117 <sup>50</sup>

City	G.M.D.	L.D.	L.L.	Dimensions	Acreage				
		15	651		Return	Deed	Plat	Comp.	Used

Subdivision	Block	Lot	Plat Bk.	Page
EAGLE WATCH SECT G. UNIT I		20	39	46

Brief Legal Description




Property Acquired From:	MAP BLOCK	PAR SUB
Acct. No.	OLD: 1516B	405
	NEW: 1504D	Photo Call No
		022

15-110B		405
Map	Block	Parcel

Date	Grantor (From)	Grantee (To)	D.B.	Pg.	Type	W.D. Cons
7-9-90	EAGLE WATCH LTD	Raines Ronnie L. Builder Inc	886	225	WD	7/10/300
12-7-90	Builder, Inc Raines, Ronnie L.	Amy S. Wreede Young, Gary R. &	934	322	WD	139 70

City	G.M.D.	L.D.	L.L.	Dimensions	Acreage				
		15	1051		Return	Deed	Plat	Comp.	Used
Subdivision					Block	Lot	Plat Bk.	Page	
EAGLE WATCH SECT G. UNIT I						21	39	46	
Brief Legal Description									




Property Acquired From:	MAP BLOCK OLD: 1516B	PAR SUB 406
Acct. No.	NEW: 1504D	Photo Call No 023

15-1aB		406
Map	Block	Parcel

Date	Grantor (From)	Grantee (To)	D.B.	Pg.	Type	W.D. Cons
7-20-90	EAGLE WATCH LTD.	McLaughlin Construction Company	890	457	WD	2 lots 46 <sup>00</sup>
12-7-90	McLaughlin Const. Company Cynthia L. Sudderth	Messerly, James W. & Cynthia L. Sudderth	934	59	WD	111 <sup>00</sup>
7-31-92	Messerly, James W. & Cynthia L. Sudderth	Messerly, James W. & Cynthia S. Messerly	1860	80	WD	117 <sup>00</sup>

City	G.M.D.	L.D.	L.L.	Dimensions	Acreage				
		15	651		Return	Deed	Plat	Comp.	Used
Subdivision					Block	Lot	Plat Bk.	Page	
EAGLE WATCH SECT G. UNIT I						22	39	46	
Brief Legal Description									



Property Acquired From:	MAP BLOCK	PAR SUB
Acct. No.	OLD: 1516B	407
	NEW: 1504D	Photo Call No
		024

1546B		407
Map	Block	Parcel


Rec 7-31-91

Date	Grantor (From)	Grantee (To)	D.B.	Pg.	Type	W.D. Cons
7-20-90	EAGLE WATCH LTD.	M <sup>c</sup> Laughlin Construction Company	884	425	WD	2 lots 43 <sup>00</sup>
10-8-90	M <sup>c</sup> Laughlin Const. Co.	Terminella John A. Bridget M.	911	155	WD	127 <sup>10</sup>
10-8-90	Terminella, John A.	Terminella, John A. & Maureen	911	163	WD	0
10-25-90	Terminella, Bridget	Terminella, John A.	1033	20	QUD	0

City	G.M.D.	L.D.	L.L.	Dimensions	Acreage				
					Return	Deed	Plat	Comp.	Used
		15	651						

Subdivision	Block	Lot	Plat Bk.	Page
EAGLE WATCH SECT G UNIT I		23	39	46

Brief Legal Description




Property Acquired From:	MAP BLOCK	PAR SUB	15-11aB	408
Acct. No.	OLD: 1516B	408	Map	Block
	NEW: 1504D	025		Parcel

Date	Grantor (From)	Grantee (To)	D.B.	Pg.	Type	W.D. Cons
7-13-90	EAGLE WATCH LTD.	Loren Construction Co. <sup>INC</sup>	883	202	WD	5 hats 105 <sup>00</sup>
3-15-91	Loren Construction Co. <sup>INC</sup>	Linda M. Durrie Durrie, Jeffrey E. <sup>3</sup>	969	197	WD	139 <sup>80</sup>

City	G.M.D.	L.D.	L.L.	Dimensions	Acreage				
		15	651		Return	Deed	Plat	Comp.	Used

Subdivision	Block	Lot	Plat Bk.	Page
EAGLE WATCH SECT 6 UNIT I		24	39	41e


Brief Legal Description



Property Acquired From:	MAP BLOCK	PAR SUB	1516B	409	1516B	409
Acct. No.	OLD: 1516B	Photo	NEW: 1504D	Call No	Map	Block
						Parcel
				026		

Date	Grantor (From)	Grantee (To)	D.B.	Pg.	Type	W.D. Cons
7-9-90	EAGLE WATCH LTD	Raines Ronnie L. Builder, INC	886	225	WD	7 Lots 163 <sup>00</sup>
7-31-91	Raines, Ronnie L. <i>Builder, Inc</i>	Deborah A. Deerman, Joseph A. &	1042	85	WD	123 <sup>40</sup>

City	G.M.D.	L.D.	L.L.	Dimensions	Acreage				
		15	651		Return	Deed	Plat	Comp.	Used
Subdivision					Block	Lot	Plat Bk.	Page	
EAGLE WATCH SECT. G. UNIT I						25	39	46	
Brief Legal Description									




Property Acquired From:	MAP BLOCK OLD: 1516B	PAR SUB 410	
Acct. No.	NEW: 1504D	Photo 027	Call No

15-16B		410
Map	Block	Parcel

Date	Grantor (From)	Grantee (To)	D.B.	Pg.	Type	W.D. Cons
7-9-90	EAGLE WATCH LTD.	Raines Ronnie L. Builder	886	225	WD	7/105 16309
10-30-90	Raines, Ronnie L. Builder, INC.	Suzanne Bridges Dowdy, Dowdy, Miller Quincy	921	83	WD	144 <sup>10</sup>

City	G.M.D.	L.D.	L.L.	Dimensions	Acreage				
		15	651		Return	Deed	Plat	Comp.	Used
Subdivision					Block	Lot	Plat Bk.	Page	
EAGLE WATCH SECT. G UNIT II						26	39	46	
Brief Legal Description									




Property Acquired From:	MAP. BLOCK	PAR SUB
Acct. No.	OLD: 1516B	411
	NEW: 1504D	Photo Call No
		028

15-16B		411
Map	Block	Parcel

Date	Grantor (From)	Grantee (To)	D.B.	Pg.	Type	W.D. Cons
7-27-90	EAGLE WATCH Ltd.	Four Star Properties	886 Inc.	320	WD	3 lots 7300
2-26-91	Four Star Properties <i>Inc.</i>	Bealer, Leroy J., Jr.	961	201	WD	132 <sup>00</sup>


City	G.M.D.	L.D.	L.L.	Dimensions	Acreage				
		15	051		Return	Deed	Plat	Comp.	Used
Subdivision					Block	Lot	Plat Bk.	Page	
EAGLE WATCH SECT. G. UNIT I						27	39	46	
Brief Legal Description									



Property Acquired From:	MAP	BLOCK	PAR	SUB	15-16B	412
Acct. No.	OLD: 1516B		412			
	NEW: 1504D		Photo	Call No		Parcel
			029			

Date	Grantor (From)	Grantee (To)	D.B.	Pg.	Type	W.D. Cons
7-9-90	EAGLE WATCH LTD	Raines, Ronnie L. Builder, Inc	886	225	WD	Photo 163 <sup>00</sup>
9-30-91	Raines, Ronnie L. Builder, Inc.	Carr, Harold D. Jean M.	1071	229	WD	151 <sup>20</sup>

City	G.M.D.	L.D.	L.L.	Dimensions	Acreage				
		15	1051		Return	Deed	Plat	Comp.	Used
Subdivision					Block	Lot	Plat Bk.	Page	
EAGLE WATCH SECT G. UNIT I						28	39	46	
Brief Legal Description									



Property Acquired From:	MAP BLOCK	PAR SUB
Acct. No.	OLD: 1516B	413
	NEW: 1504D	Photo 030
		Call No


15-16B		413
Map	Block	Parcel

Date	Grantor (From)	Grantee (To)	D.B.	Pg.	Type	W.D. Cons
10-28-90	EAGLE WATCH LTD.	McKenzie - Perry Homes <sup>INC</sup>	880	442	WD	10 lots 241 <sup>00</sup>
10-31-90	McKenzie - Perry Homes <sup>INC</sup>	Onden, Lexie D. & Walter D. &	920	168	WD	148 <sup>90</sup>

City	G.M.D.	L.D.	L.L.	Dimensions	Acreage				
		15	651		Return	Deed	Plat	Comp.	Used

Subdivision	Block	Lot	Plat Bk.	Page
EAGLE WATCH SECT. G. UNIT I		29	39	46

Brief Legal Description




Property Acquired From:	MAP	BLOCK	PAR	SUB	15-16B	414	
Acct. No.	OLD: 1516B		414				
	NEW: 1504D		Photo	Call No	Map	Block	Parcel
			031				414

Date	Grantor (From)	Grantee (To)	D.B.	Pg.	Type	W.D. Cons
6-28-90	EAGLE WATCH LTD	McKenzie - Perry Homes Inc.	880	442	WD	10 lots 241 <sup>00</sup>
9-14-90	McKenzie - Perry Homes Inc.	Alex Cohen & Joyce Cohen Cohen, Michael J. &	902	14	WD	1/3 <sup>70</sup>

City	G.M.D.	L.D.	L.L.	Dimensions	Acreage				
		15	651 718		Return	Deed	Plat	Comp.	Used

Subdivision	Block	Lot	Plat Bk.	Page
EAGLE WATCH SECT G UNIT I		30	39	41e

Brief Legal Description




Property Acquired From:	MAP: BLOCK PAR - SUB
Acct. No. 918 Feet 1/2	OLD: 1516B
NEW: 1504D	415
	Photo Call No
	032

15-110B		415
Map	Block	Parcel

Date	Grantor (From)	Grantee (To)	D.B.	Pg.	Type	W.D. Cons
7-27-90	EAGLE WATCH LTD.	Four Star Properties	886	320	WD	3 lots 73 <sup>00</sup>
7-19-91	Four Star Properties, Inc.	Ratliff, Tanka B. Carl R. &	1032	306	WD	128 <sup>90</sup>

City	G.M.D.	L.D.	L.L.	Dimensions	Acreage				
					Return	Deed	Plat	Comp.	Used
		15	651 718						
Subdivision					Block	Lot	Plat Bk.	Page	
EAGLE WATCH SECT G UNIT I						31	39	46	
Brief Legal Description									




Property Acquired From:	MAP BLOCK PAR SUB OLD: 1516B 416
Acct. No.	NEW: 1504D Photo Call No 033

15-16B		416
Map	Block	Parcel

Date	Grantor (From)	Grantee (To)	D.B.	Pg.	Type	W.D. Cons
7-12-90	EAGLE WATCH LTD.	Crawford, Robert G. <sup>INC</sup>	883	161	W/O	8 lots 184.00
4-19-91	Crawford, Robert G. <sup>INC</sup>	marcy H. Morrypenny, John N. +	986	338	W/O	117.80

City	G.M.D.	L.D.	L.L.	Dimensions	Acreage				
		15	651 718		Return	Deed	Plat	Comp.	Used


Subdivision	Block	Lot	Plat Bk.	Page
EAGLE WATCH SECT G. UNIT I		32	39	46e
Brief Legal Description				



Property Acquired From:	MAP BLOCK PAR SUB OLD: 1516B	1516B	417
Acct. No.	NEW: 1504D	Map	Block Parcel 417
			Call No 034

Date	Grantor (From)	Grantee (To)	D.B.	Pg.	Type	W.D. Cons
4-12-90	EAGLE WATCH LTD.	Crawford Robert G. <sup>Inc</sup>	883	161	WD	Photo 184 <sup>00</sup>
11-16-90	Crawford, Robert G. <sup>Inc</sup>	McClain, Jerry L. & <sup>margom. m. c</sup> McClain	928	342	WD	120 <sup>80</sup>

City	G.M.D.	L.D.	L.L.	Dimensions	Acreage				
		15	651 718		Return	Deed	Plat	Comp.	Used
Subdivision					Block	Lot	Plat Bk.	Page	
EAGLE WATCH SECT G. UNIT I						33	39	46	
Brief Legal Description									




Property Acquired From:	MAP OLD: 1516B	BLOCK	PAR 418	SUB	15-16B		418
Acct. No.	NEW: 1504D		Photo	Call No	Map	Block	Parcel

Date	Grantor (From)	Grantee (To)	D.B.	Pg.	Type	W.D. Cons
4-12-90	EAGLE WATCH LTD.	Crawford, Robert G. <sup>Inc</sup>	883	161	WD	8 sheets 184.00
4-26-91	Crawford, Robert G. <sup>Inc.</sup>	Underwood, James M. <sup>HADA</sup>	990	133	W/O	117.00

City	G.M.D.	L.D.	L.L.	Dimensions	Acreage				
		15	601 718		Return	Deed	Plat	Comp.	Used

Subdivision	Block	Lot	Plat Bk.	Page
EAGLE WATCH SECT G. UNIT I		34	39	40


Brief Legal Description



Property Acquired From:	MAP BLOCK	PAR SUB	15-16B		419
Acct. No.	OLD: 1516B	Photo			Call No
	NEW: F1504D				036
			Map	Block	Parcel

Date	Grantor (From)	Grantee (To)	D.B.	Pg.	Type	W.D. Cons
1-20-90	EAGLE WATCH LTD.	McLaughlin Construction Company	884	425	WD	2 hats 43.00
12-27-90	McLaughlin Const. Co.	Joan G. Gordon Gordon, Louis W. &	936	314	WD	114.50
7-1-91						

City	G.M.D.	L.D.	L.L.	Dimensions	Acreage				
		15	651 718		Return	Deed	Plat	Comp.	Used
Subdivision					Block	Lot	Plat	Bk.	Page
EAGLE WATCH SECT G UNIT I						35	39		46
Brief Legal Description									




Property	MAP	BLOCK	PAR	SUB
Acquired From:	OLD: 1516B		420	
Acct. No.	NEW: 1504D		Photo	Call No
			037	

15-16B		420
Map	Block	Parcel

Date	Grantor (From)	Grantee (To)	D.B.	Pg.	Type	W.D. Cons
4-9-90	EAGLE WATCH LTD.	Raines, Ronnie L. Builder, Inc.	886	225	WD	7 Lots 163 <sup>00</sup>
6-28-91	Builder, Inc. Raines, Ronnie L.	Martin Wayne Fluke Fluke, Lesley Anne	1037	2	WD	118 <sup>00</sup>

City	G.M.D.	L.D.	L.L.	Dimensions	Acreage				
		15	651 718		Return	Deed	Plat	Comp.	Used
Subdivision					Block	Lot	Plat Bk.	Page	
EAGLE WATCH SECT G. UNIT 2						36	39	46	
Brief Legal Description									




Property Acquired From:	MAP BLOCK	PAR SUB
Acct. No. 906	OLD: 1516B	421
906 <i>Aviation Creek Lane</i>	NEW: 1504D	Photo Call No
		038

15110B		421
Map	Block	Parcel

Date	Grantor (From)	Grantee (To)	D.B.	Pg.	Type	W.D. Cons
7-9-90	EAGLE WATCH LTD.	(The) Inc Wintergreen Company	883	63	WD	8 lots 196 <sup>00</sup>
12-13-90	Wintergreen Company, Inc	Victoria S. Harkins, J. William III	934	51	WD	125 <sup>70</sup>

City	G.M.D.	L.D.	L.L.	Dimensions	Acreage				
		15	65 718		Return	Deed	Plat	Comp.	Used
Subdivision					Block	Lot	Plat Bk.	Page	
EAGLE WATCH SECT G UNIT I						37	39	46	
Brief Legal Description									




Property Acquired From:	MAP BLOCK	PAR SUB
Acct. No.	OLD: 1516B	422
	NEW: 1504D	Photo Call No
		039

1516B		422
Map	Block	Parcel

Date	Grantor (From)	Grantee (To)	D.B.	Pg.	Type	W.D. Cons
7-9-90	EAGLE WATCH LTD	(The) Inc Wintergreen Company	883	63	WD	8 Lots 196 <sup>00</sup>
11-6-90	(The) Inc Wintergreen Company	Carole W. Honrath Honrath, John F.	920	16	WD	129 <sup>90</sup>

City	G.M.D.	L.D.	L.L.	Dimensions	Acreage				
		15	651 718		Return	Deed	Plat	Comp.	Used

Subdivision	Block	Lot	Plat Bk.	Page
EAGLE WATCH SECT G. UNIT I		38	39	41e
Brief Legal Description				




Property Acquired From:	MAP BLOCK	PAR SUB
Acct. No.	OLD: 1516B	423
	NEW: 1504D	Photo Call No
		040

15-16B		423
Map	Block	Parcel

Date	Grantor (From)	Grantee (To)	D.B.	Pg.	Type	W.D. Cons
7-13-90	EAGLE WATCH LTD.	Loren Construction Co. <sup>Inc.</sup>	883	202	WD	5 lots 105 <sup>00</sup>
10-5-90	Loren Construction Co. <sup>Inc.</sup>	Catharine M. Long Long, Michael Lee	909	223	WD	123 <sup>90</sup>

City	G.M.D.	L.D.	L.L.	Dimensions	Acreage				
		15	651 768		Return	Deed	Plat	Comp.	Used

Subdivision	Block	Lot	Plat Bk.	Page
EAGLE WATCH SECT G. UNIT I		39	39	46
Brief Legal Description				



Property Acquired From:	MAP BLOCK PAR SUB
Aeet. No. 1715 <i>Tranched Bedon Dave</i>	OLD: 1516B 424
	Photo Call No
	NEW: 1504D 041


15-16B		424
Map	Block	Parcel

Date	Grantor (From)	Grantee (To)	D.B.	Pg.	Type	W.D. Cons
7-20-90	EAGLE WATCH LTD.	McLaughlin Construction Company	890	457	WD	2 lots 46 <sup>00</sup>
11-30-90	McLaughlin Construction Company	Kathleen A. Morris Morris, Robert Wesley	930	228	WD	112 <sup>90</sup>

City	G.M.D.	L.D.	L.L.	Dimensions	Acreage				
		15	718		Return	Deed	Plat	Comp.	Used

Subdivision	Block	Lot	Plat Bk.	Page
EAGLE WATCH SECT G. UNIT I		40	39	46

Brief Legal Description



Property Acquired From:	MAP	BLOCK	PAR	SUB	15-16B	425	
Acct. No.	OLD: 1516B		425				
	NEW: 1504D		Photo	Call No	Map	Block	Parcel
			042				425

Date	Grantor (From)	Grantee (To)	D.B.	Pg.	Type	W.D. Cons
7-9-90	EAGLE WATCH LTD.	(The) Inc. Wintergreen Company	883	63	WD	8 Lots 196 <sup>00</sup>
3-1-91	Wintergreen Company Inc.	Brenda Gail Saucier SAUCIER, Gerald W.	963	15	WD	119 <sup>00</sup>

City	G.M.D.	L.D.	L.L.	Dimensions	Acreage				
		15	718		Return	Deed	Plat	Comp.	Used
Subdivision					Block	Lot	Plat Bk.	Page	
EAGLE WATCH SECT G. UNIT I						41	39	46	
Brief Legal Description									




Property Acquired From:	MAP	BLOCK	PAR	SUB	15-16B	426	426
Acct. No.	OLD: 1516B		426				
	NEW: 1504D		Photo	Call No	Map	Block	Parcel
			043				

Date	Grantor (From)	Grantee (To)	D.B.	Pg.	Type	W.D. Cons
6-28-90	EAGLE WATCH LTD.	McKenzie - Perry Homes <sup>INC.</sup>	890	442	WD	10 lots 241 <sup>00</sup>
9-28-90	McKenzie - Perry Homes <sup>INC.</sup>	Kristin F. Simmons Simmons, Michael A. &	906	217	WD	99 <sup>50</sup>

City	G.M.D.	L.D.	L.L.	Dimensions	Acreage				
		15	768		Return	Deed	Plat	Comp.	Used

Subdivision	Block	Lot	Plat Bk.	Page
EAGLE WATCH SECT G. UNIT I		42	39	46


Brief Legal Description



Property Acquired From:	MAP. BLOCK	PAR	SUB	15-16B	427	
Acct. No.	OLD: 1516B	427				
	NEW: 1504D	Photo	Call No	Map	Block	Parcel
		044				

Date	Grantor (From)	Grantee (To)	D.B.	Pg.	Type	W.D. Cons
7-9-90	EAGLE WATCH LTD.	Wintergreen <sup>The Inc</sup> Company	883	63	WD	8 photos 196 <sup>00</sup>
11-25-90	Wintergreen Company <sup>(The)</sup> Inc.	Gawloski, Casimer J. <sup>Veronica Gawloski</sup>	916	243	WD	134 <sup>30</sup>

City	G.M.D.	L.D.	L.L.	Dimensions	Acreage				
		15	718		Return	Deed	Plat	Comp.	Used
Subdivision					Block	Lot	Plat Bk.	Page	
EAGLE WATCH SECT G. UNIT I						43	39	46	
Brief Legal Description									



Property Acquired From:	MAP BLOCK	PAR SUB
Acct. No.	OLD: 1516B	428
	NEW: 1504D	Photo Call No
		045


15-16B		428
Map	Block	Parcel

Date	Grantor (From)	Grantee (To)	D.B.	Pg.	Type	W.D. Cons
7-19-90	EAGLE WATCH LTD.	Loren Construction Co. <sup>INC.</sup>	886	86	WD	3 lots 88 <sup>00</sup>
9-28-90	Loren Construction Co.	Mary C. Russell Russell, Thomas A. &	911	287	WD	148 <sup>90</sup>

City	G.M.D.	L.D.	L.L.	Dimensions	Acreage			
		15	718		Return	Deed	Plat	Comp. Used

Subdivision	Block	Lot	Plat Bk.	Page
EAGLE WATCH SECT G. UNIT I		44	39	46

Brief Legal Description




Property Acquired From:	MAP BLOCK	PAR SUB		
Acct. No.	OLD: 1516B	429		
	NEW: 1504D	Photo	Call No	
		046		

15-16B		429
Map	Block	Parcel

Date	Grantor (From)	Grantee (To)	D.B.	Pg.	Type	W.D. Cons
7-13-90	EAGLE WATCH LTD.	Loren Construction Co. <sup>INC</sup>	883	202	WD	5 Lots 105 <sup>00</sup>
9-21-90	Loren Construction Co. <sup>INC.</sup>	Barbara D. Franks Franks, Alton E., Jr. &	904	235	WD	144 <sup>40</sup>

City	G.M.D.	L.D.	L.L.	Dimensions	Acreage				
		15	718		Return	Deed	Plat	Comp.	Used


Subdivision	Block	Lot	Plat Bk.	Page
EAGLE WATCH SECT G. UNIT I		45	39	46
Brief Legal Description				



Property Acquired From:	MAP	BLOCK	PAR	SUB	15-16B	430	
Acct. No.	OLD: 1516B		430				
	NEW: 1504D		Photo	Call No	Map	Block	Parcel
			047				430


Date	Grantor (From)	Grantee (To)	D.B.	Pg.	Type	W.D. Cons
7-12-90	EAGLE WATCH LTD	Crawford, Robert G. <sup>INC</sup>	883	161	WD	8 photo 184 <sup>00</sup>
3-5-91	Crawford, Robert G. <sup>INC</sup>	Rose, Andrew C.	1394 965	82 65	Re-recorded WD	126 <sup>00</sup>

City	G.M.D.	L.D.	L.L.	Dimensions	Acreage				
		15	718		Return	Deed	Plat	Comp.	Used
Subdivision					Block	Lot	Plat Bk.	Page	
EAGLE WATCH SECT G. UNIT I						46	39	46	
Brief Legal Description									



Property Acquired From:	MAP BLOCK PAR SUB OLD: 1516B 431	15-110B		431
Acct. No.	NEW: 1504D	Photo	Call No	
		048		
		Map	Block	Parcel

Date	Grantor (From)	Grantee (To)	D.B.	Pg.	Type	W.D. Cons.					
6-28-90	EAGLE WATCH LTD.	McKenzie-Perry Homes <sup>Inc.</sup>	880	442	WD	10 lots 241 <sup>00</sup>					
9-28-90	McKenzie-Perry Homes <sup>Inc.</sup>	Birch, David E. <sup>Laurie</sup>	e. Birch 908	37	WD	101 <sup>00</sup>					
City		G.M.D.	L.D.	L.L.	Dimensions		Acreage				
			15	718			Return	Deed	Plat	Comp.	Used
Subdivision							Block	Lot	Plat	Bk.	Page
EAGLE WATCH SECT G. UNIT I								47	39		46
Brief Legal Description											



Property Acquired From:	MAP BLOCK PAR SUB OLD: .1516B NEW: .1504D	432	
Acct No. 1731 Indian Ridge Drive	Photo 049	Cali No	

15-168		432
Map	Block	Parcel

Date	Grantor (From)	Grantee (To)	D.B.	Pg.	Type	W.D. Cons
7-12-90	EAGLE WATCH LTD.	Crawford Robert G. <sup>INC</sup>	883	161	WD	860 184 <sup>00</sup>
11-21-90	Crawford, Robert G., Inc	Vanetta Mae Springfield Keyes, Leslie Shawn &	927	17	WD	145 <sup>10</sup>

City	G.M.D.	L.D.	L.L.	Dimensions	Acreage				
		15	712		Return	Deed	Plat	Comp.	Used
Subdivision					Block	Lot	Plat Bk.	Page	
EAGLE WATCH SECT G. UNIT I						48	39	46	
Brief Legal Description									



Property	MAP	BLOCK	PAR	SUB		
Acquired From:	OLD: 1516B		433			15-46B
Acct. No.			photo	Call No		Block
	NEW: 1504D		050			Parcel
						433

Date	Grantor (From)	Grantee (To)	D.B.	Pg.	Type	W.D. Cons
10-12-90	EAGLE WATCH LTD.	McKenzie - Perry Home <sup>Inc</sup>	912	234	WD	23 <sup>30</sup>
1-31-91	McKENZIE-PERRY HOMES, INC.	Bradley, Sandra Lou	951	235	WD	103 <sup>00</sup>

City	G.M.D.	L.D.	L.L.	Dimensions	Acreage				
		15	718		Return	Deed	Plat	Comp.	Used

Subdivision	Block	Lot	Plat Bk.	Page
EAGLE WATCH SECT G. UNIT I		49	39	46


Brief Legal Description



Property Acquired From:	MAP OLD: 1516B	BLOCK	PAR 434	SUB	1516B	434	
Acct. No.	NEW: 1504D		Photo	Call No			Map

Date	Grantor (From)	Grantee (To)	D.B.	Pg.	Type	W.D. Cons
7-27-90	EAGLE WATCH Ltd.	Four Star Properties <sup>INC.</sup>	886	320	WD	3 Lots 73 <sup>00</sup>
11-15-90	Four Star Properties <sup>INC.</sup>	Christine m. Doring Doring, Thomas m. &	928	106	WN	117 <sup>80</sup>
5-29-92	Christine m. Doring, Thomas m. &	Debbie K. Floyd Shelling, Edward K &	1222	284	WD	124 <sup>90</sup>

City	G.M.D.	L.D.	L.L.	Dimensions	Acreage				
		15	651 768		Return	Deed	Plat	Comp.	Used
Subdivision					Block	Lot	Plat	Bk.	Page
EAGLE WATCH SECT G. UNIT I						50	39		46
Brief Legal Description									




Property Acquired From:	MAP BLOCK	PAR SUB
Acct. No.	OLD: 1516B	435
	NEW: 1504D	Photo Call No
		052

1516B		435
Map	Block	Parcel

Date	Grantor (From)	Grantee (To)	D.B.	Pg.	Type	W.D. Cons.
7-9-90	EAGLE WATCH LTD.	(The) Inc. Wintergreen Company	883	63	WD	8 lots 196 <sup>00</sup>
10-12-90	(The) Inc. Wintergreen Company,	Angelal B. Bruton Bruton, Eric L. &	916	326	WD	135 <sup>00</sup>

City	G.M.D.	L.D.	L.L.	Dimensions	Acreage				
		15	651 718		Return	Deed	Plat	Comp.	Used
Subdivision				717	Block	Lot	Plat Bk.	Page	
EAGLE WATCH SECT G. UNIT I						51	39	46	
Brief Legal Description									



Property  
Acquired From:  
Acct. No.

MAP BLOCK PAR SUB  
 OLD: 1516B 436  
 NEW: 1504D 053  
 Photo Call No


15-16B  
 Map Block Parcel  
 436e

Date	Grantor (From)	Grantee (To)	D.B.	Pg.	Type	W.D. Cons
7-9-90	EAGLE WATCH LTD.	Raines, Ronnie L. Builder	886	225	WD	7 plat 16300
5-15-91	Haynes, Ronnie L. Builder Inc.	Potter, Tim M.	997	201	W/D	139.00

City	G.M.D.	L.D.	L.L.	Dimensions	Acreage				
		15	717 718		Return	Deed	Plat	Comp.	Used

Subdivision	Block	Lot	Plat	Bk.	Page
EAGLE WATCH SECT G. UNIT I		52	39		46

Brief Legal Description



Property  
Acquired From:

MAP BLOCK | PAR SUB  
 OLD: 1516B 437  
 NEW: 1504D 054

Acct. No. 1750

1516B		437
Map	Block	Parcel

Date	Grantor (From)	Grantee (To)	D.B.	Pg.	Type	W.D. Cons
7-27-90	EAGLE WATCH LTD.	Four Star Properties, Inc.	890	456	WD	2300
7-22-91	Four Star Properties, Inc.	Wright, Darrell E.	1038	155	WD	13930
7-22-91	Wright, Darrell E.	Wright, Suzanne M. Wright, Darrell E. &	1038	165	WD	0

City	G.M.D.	L.D.	L.L.	Dimensions	Acreage				
		15	717 718		Return	Deed	Plat	Comp.	Used

Subdivision	Block	Lot	Plat Bk.	Page
EAGLE WATCH SECT B. UNIT I		53	39	46

Brief Legal Description

UNION

Property Acquired From:	MAP BLOCK PAR SUB OLD: 1516B 438
Acct. No.	Photo Call No NEW: 1504D 055

1516B		438
Map	Block	Parcel

Date	Grantor (From)	Grantee (To)	D.B.	Pg.	Type	W.D. Cons
11-21-90	EAGLE WATCH LTD	Raines, Ronnie L. <sup>Builder, Inc</sup>	930	268	WD	3 lots 76 <sup>46</sup>
4-4-91	Raines, Ronnie L. <sup>Builder, Inc.</sup>	Novvis, John L.	981	61	WD	149 <sup>99</sup>

City	G.M.D.	L.D.	L.L.	Dimensions	Acreage				
		15	718		Return	Deed	Plat	Comp.	Used

Subdivision	Block	Lot	Plat Bk.	Page
EAGLE WATCH SECT G UNIT I		54	39	46

Brief Legal Description

1954

Property  
 Acquired From:  
 Aect. No. 1746 In

MAP BLOCK PAR SUB  
 OLD: 1516B 439  
 NEW: -1504D -056

15-16B		439
Map	Block	Parcel

Date	Grantor (From)	Grantee (To)	D.B.	Pg.	Type	W.D. Cons
7-9-90	EAGLE WATCH LTD.	Paines Ronnie L. Builder	886	225	WD	71 to 163 <sup>00</sup>
11-9-90	Paines, Ronnie L. Builder, Inc.	Penny L. Murphy Murphy, Michael J. &	929	34	WD	136 <sup>00</sup>

City	G.M.D.	L.D.	L.L.	Dimensions	Acreage				
		15	718		Return	Deed	Plat	Comp.	Used

Subdivision	Block	Lot	Plat Bk.	Page
EAGLE WATCH SEC 1 G. UNIT #		55	39	46

Brief Legal Description

17

Property Acquired From:	MAP BLOCK PAR SUB OLD: 1516B 440
Acct. No.	NEW: 1504D Photo Call No 057

1516B		440
Map	Block	Parcel

Date	Grantor (From)	Grantee (To)	D.B.	Pg.	Type	W.D. Cons
5-7-91	EAGLE WATCH LTD.	Balmer Associates, INC.	990	313	W/D	78. <sup>60</sup> / <sub>210</sub>
12-6-91	Balmer & Associates, INC.	FAY S. Kennedy, Kennedy, Michael R.	1108	33	W/D	180 <sup>40</sup> / <sub>20</sub>

City	G.M.D.	L.D.	L.L.	Dimensions	Acreage				
		15	718		Return	Deed	Plat	Comp.	Used

Subdivision	Block	Lot	Plat Bk.	Page
EAGLE WATCH SECT G. UNIT I		56	39	46

Brief Legal Description

77-100  
1961

Property Acquired From:	MAP BLOCK PAR SUB OLD: 1516B 441
Acct. No.	Photo Call No NEW: 1504D 058


15-16B		441
Map	Block	Parcel

Date	Grantor (From)	Grantee (To)	D.B.	Pg.	Type	W.D. Cons
10-9-91	EAGLE WATCH LTD.	McKenzie-Perry Homes	1078	175	WD	4 lots 157.90
3-5-92	McKenzie-Perry Homes Inc.	Goodell, Brett H.	1204 1158	65	WD	WD 181.80
3-5-92	Goodell, Brett H.	Kelli Patricia Goodell Goodell, Brett H. E.	1158	20	WD	-0-

City	G.M.D.	L.D.	L.L.	Dimensions	Acreage				
		15	718		Return	Deed	Plat	Comp.	Used

Subdivision	Block	Lot	Plat Bk.	Page
EAGLE WATCH SECT G UNIT I		57	39	46

Brief Legal Description



Property Acquired From:	MAP	BLOCK	PAR	SUB
Acct. No.	OLD: 1516B		442	
	NEW: 1504D		Photo 059	Call No


1516B		442
Map	Block	Parcel

Date	Grantor (From)	Grantee (To)	D.B.	Pg.	Type	W.D. Cons
10-9-91	EAGLE WATCH LTD.	McKenzie - Perry Homes	1078	175	WD	4 lots 157 <sup>90</sup>
4-8-92	McKenzie - Perry Homes, Inc.	Butler, Max Wiley	1204 1182	65 340	WD WD	982 <sup>50</sup>

City	G.M.D.	L.D.	L.L.	Dimensions	Acreage				
					Return	Deed	Plat	Comp.	Used
		15	718						

Subdivision	Block	Lot	Plat Bk.	Page
EAGLE WATCH SECT G. UNIT I		58	39	46

Brief Legal Description



Property Acquired From:	MAP	BLOCK	PAR	SUB
Acct. No.	OLD: 1516B		443	
	NEW: 1504D		Photo	Call No
			060	


15-16B		443
Map	Block	Parcel

Date	Grantor (From)	Grantee (To)	D.B.	Pg.	Type	W. D. Cons
12-11-90	EAGLE WATCH LTD.	McKenzie - Perry Homes Inc.	933	38	WD	4 Lots 161 <sup>20</sup>
3-29-91	McKenzie - Perry Homes Inc.	Vogt, Wendy H. Vogt, Donald A. Vogt	979	14	(WD)	181 <sup>20</sup>

City	G.M.D.	L.D.	L.L.	Dimensions	Acreage				
		15	718		Return	Deed	Plat	Comp.	Used

Subdivision	Block	Lot	Plat Bk.	Page
EAGLE WATCH SECT G. UNIT I		59	39	46

Brief Legal Description



Property Acquired From:	MAP BLOCK	PAR SUB	15-16B		444
Acct. No.	OLD: 1516B	444	Map	Block	Parcel
	NEW: 1504D	Photo Call No			
		061			

Date	Grantor (From)	Grantee (To)	D.B.	Pg.	Type	W.D. Cons
12-11-90	EAGLE WATCH LTD.	McKenzie-Perry Homes Inc.	933	38	WD	4 lots 161 <sup>20</sup>
6-28-91	McKenzie-Perry Homes Inc.	Anthony S. Suttin, Linda S. Suttin	1024	190	WD	192 <sup>85</sup>

City	G.M.D.	L.D.	L.L.	Dimensions	Acreage				
		15	718		Return	Deed	Plat	Comp.	Used

Subdivision	Block	Lot	Plat Bk.	Page
EAGLE WATCH SECT G. UNIT T		600	39	46

Brief Legal Description

1900

1901

1902

1903

1904

1905

1906

1907

1908

1909

1910

1911

1912

1913

1914

1915

1916

1917

1918

1919

1920

1921

1922

1923

1924

1925

1926

1927

1928

1929

1930

1931

1932

1933

1934

1935

1936

1937

1938

1939

1940

1941

1942

1943

1944

1945

1946

1947

1948

1949

1950

1951

1952

1953

1954

1955

1956

1957


1958

1959

1960

Property Acquired From:	MAP	BLOCK	PAR	SUB	15-10B	445
Acct. No.	OLD: 1516B		445			
	NEW: 1504D		photo	Call No		Parcel
				062		

Date	Grantor (From)	Grantee (To)	D.B.	Pg.	Type	W.D. Cons
10/24/90	EAGLE WATCH LTD.	Traveler Builders Inc.	920	59	W	80 <sup>60</sup> 210 <sup>+</sup>
1-31-91	Traveler Builders, Inc.	Kirkpatrick, Ian W. <i>Sue Martin</i>	953	252	W/O	168 <sup>00</sup>
City		G.M.D.	L.D.	L.L.	Dimensions	Acreage
			15	718		Return Deed Plat Comp. Used
Subdivision			Block	Lot	Plat Bk.	Page
EAGLE WATCH SECT G UNIT I				61	39	46
Brief Legal Description						



Property Acquired From:	MAP BLOCK	PAR SUB	15-16B	446	446
Acct. No.	OLD: 1516B	photo Call No			
	NEW: 1504D	063			

Map	Block	Parcel
		446

Date	Grantor (From)	Grantee (To)	D.B.	Pg.	Type	W.D. Cons
7-5-91	EAGLE WATCH LTD.	Travelers Builders <sup>INC</sup>	1021	137	WD	2 lots 8092
1-31-92	TRAVELER BUILDERS, INC.	STEWART, LINDA G. HURAND, KEITH M. &	1127	122	WD	185.30

City	G.M.D.	L.D.	L.L.	Dimensions	Acreage				
		15	718		Return	Deed	Plat	Comp.	Used

Subdivision	Block	Lot	Plat	Bk.	Page
EAGLE WATCH SECT G UNIT I		62	39		46

Brief Legal Description

1924

1924

1924

1924

1924

1924

1924

1924

1924

1924

1924

1924

1924

1924

1924

1924

1924

1924

1924

1924

1924

1924

1924

1924

1924

1924

1924

1924

1924

1924

Property Acquired From:	MAP. BLOCK	PAR. SUB
Acct. No.	OLD: 1516B	447
	NEW: 1504D	064
	Photo	Call No

15-16B		447
Map	Block	Parcel

Date	Grantor (From)	Grantee (To)	D.B.	Pg.	Type	W.D. Cons
5-20-91	EAGLE WATCH LTD.	Nantucket Builders Inc.	998	135	W/D	117 <sup>46</sup>
10-24-91	Nantucket Builders Inc	Cynthia Gave York York, William Kenneth, Jr.	K1083 98		WD	182 <sup>90</sup>

City	G.M.D.	L.D.	L.L.	Dimensions	Acreage				
		15	718		Return	Deed	Plat	Comp.	Used

Subdivision	Block	Lot	Plat Bk.	Page
EAGLE WATCH SECT. G. UNIT I		63	39	46


Brief Legal Description

1911  
L. A. ...

Property Acquired From:	MAP OLD: 1516B	BLOCK	PAR 448	SUB	15-16B		448
Acct. No.	NEW: 1504D		Photo	Call No	Map	Block	Parcel
			065				

Date	Grantor (From)	Grantee (To)	D.B.	Pg.	Type	W.D. Cons
12/20/90	EAGLE WATCH LTD.	Traveler Builders, Inc.	920	59	W	80 <sup>60</sup> <del>210</del>
1-14-91	Traveler Builders, Inc.	Maureen D. Dumesnil Dumesnil, Paul A., Jr.	945	110	WD	173 <sup>50</sup>
6-29-92	Maureen D. Dumesnil, Paul A.	Linda M. Rice, Thomas F.	1239	171	WD	182 <sup>00</sup>

City	G.M.D.	L.D.	L.L.	Dimensions	Acreage				
		15	718		Return	Deed	Plat	Comp.	Used
Subdivision					Block	Lot	Plat	Bk.	Page
EAGLE WATCH SECT. G. UNIT T						64	39		46
Brief Legal Description									



Property Acquired From:	MAP BLOCK PAR . SUB OLD: 1516B 449	15-16B	449
Acct. No.	NEW: 1504D	Map	Block Parcel
			066

Date	Grantor (From)	Grantee (To)	D.B.	Pg.	Type	W.D. Cons
10-9-91	EAGLE WATCH LTD.	McKenzie-Perry Homes	1078	175	WD	4 lots 157 <sup>90</sup>
5-8-92	McKenzie-Perry Homes, Inc.	DARLA P. Turner Turner, Patrick S. &	1804	65	WD	190 <sup>00</sup>
			1221	269	WD	

City	G.M.D.	L.D.	L.L.	Dimensions	Acreage				
		15	718		Return	Deed	Plat	Comp.	Used
Subdivision					Block	Lot	Plat Bk.	Page	
EAGLE WATCH SECT G. CLAVIT I						65	39	410	
Brief Legal Description									

1950

1951

1952

1953

1954

1955

1956

1957

1958

1959

1960

1961

1962

1963

1964

1965

1966

1967

1968

1969

1970

1971

1972

1973

1974

1975

1976

1977

1978

1979


1980

Property Acquired From:	MAP	BLOCK	PAR	SUB		
Acct. No.	OLD: 1516B		450		1516B	
	NEW: 1504D		Photo	Call No	Map	Block
			067			Parcel
						450

Date	Grantor (From)	Grantee (To)	D.B.	Pg.	Type	W.D. Cons
2-12-91	EAGLE WATCH LTD.	Ford, Gary Wayne	955	284	W/O	35 <sup>30</sup>

City	G.M.D.	L.D.	L.L.	Dimensions	Acreage				
		15	718		Return	Deed	Plat	Comp.	Used


Subdivision	Block	Lot	Plat Bk.	Page
EAGLE WATCH SECT G. UNIT I		606	39	46
Brief Legal Description				



Property Acquired From:	MAP: BLOCK	PAR: SUB		
Acct. No.	OLD: 1516B	451		
	NEW: 1504D	Photo 068	Call No	
		1516B		451
		Map	Block	Parcel

Date	Grantor (From)	Grantee (To)	D.B.	Pg.	Type	W.D. Cons
7-13-90	EAGLE WATCH LTD.	Loren Construction Co. <sup>Inc</sup>	883	202	WD	5 lots 105 <sup>00</sup>
9-14-90	Loren Construction Co. <sup>Inc</sup>	Lisa H. Reeves, Reeves, B. Scott &	901	10	WD	140 <sup>do</sup>

City	G.M.D.	L.D.	L.L.	Dimensions	Acreage				
		15	718		Return	Deed	Plat	Comp.	Used
Subdivision					Block	Lot	Plat Bk.	Page	
EAGLE WATCH SECT G UNIT I						67	39	46	
Brief Legal Description									




Property  
 Acquired From:  
 Acct. No.

MAP BLOCK PAR SUB  
 OLD: 1516B 452  
 NEW: 1504D 069

15-16B		452
Map	Block	Parcel

Date	Grantor (From)	Grantee (To)	D.B.	Pg.	Type	W.D. Cons					
6-28-90	EAGLE WATCH LTD	McKenzie - Perry Homes Inc.	890	442	WD	10 lots 241 <sup>00</sup>					
9-21-90	McKenzie - Perry Homes Inc.	Mary Alice Schuster Schuster, James Brian	902	332	WD	120 <sup>50</sup>					
City		G.M.D.	L.D.	L.L.	Dimensions		Acreage				
			15	718			Return	Deed	Plat	Comp.	Used
Subdivision							Block	Lot	Plat	Bk.	Page
EAGLE WATCH SECT G. (LOW) I								108	39		46
Brief Legal Description											



Property Acquired From:	MAP BLOCK	PAR SUB
Acct. No.	OLD: 1516B	453
	NEW: 1504D	Photo Call No
		070

15-16B		453
Map	Block	Parcel

Date	Grantor (From)	Grantee (To)	D.B.	Pg.	Type	W.D. Cons
4-12-90	EAGLE WATCH LTD.	Crawford, Robert G. <sup>Inc</sup>	883	161	WD	8 Lots 184 <sup>00</sup>
11-30-90	Crawford, Robert G. <sup>Inc</sup>	Cobb, Brian K. & Lori G.	933	292	WD	105 <sup>00</sup>

City	G.M.D.	L.D.	L.L.	Dimensions	Acreage				
		15	651 718		Return	Deed	Plat	Comp.	Used

Subdivision	Block	Lot	Plat Bk.	Page
EAGLE WATCH SECT G UNIT I		69	39	46
Brief Legal Description				

1942  
1943  
1944  
1945  
1946  
1947  
1948  
1949  
1950  
1951  
1952  
1953  
1954  
1955  
1956  
1957  
1958  
1959  
1960  
1961  
1962  
1963  
1964  
1965  
1966  
1967  
1968  
1969  
1970  
1971  
1972  
1973  
1974  
1975  
1976  
1977  
1978  
1979  
1980  
1981  
1982  
1983  
1984  
1985  
1986  
1987  
1988  
1989  
1990  
1991  
1992  
1993  
1994  
1995  
1996  
1997  
1998  
1999  
2000  
2001  
2002  
2003  
2004  
2005  
2006  
2007  
2008  
2009  
2010  
2011  
2012  
2013  
2014  
2015  
2016  
2017  
2018  
2019  
2020  
2021  
2022  
2023  
2024  
2025

Property Acquired From:	MAP BLOCK	PAR SUB
Aect. No. 1716 Indiana Ridge Drive.	OLD: 1516B	454
	NEW: 1504D	Photo Call No
		071

15-16B		454
Map	Block	Parcel

Date	Grantor (From)	Grantee (To)	D.B.	Pg.	Type	W.D. Cons
7-5-90	EAGLE WATCH LTD	McLaughlin Construction Company	891	351	WD	2 Lots 41 <sup>00</sup>
8-31-90	McLaughlin Construction Company	Davey L. Robinson Mele, Donna R. &	898	121	WD	113 <sup>30</sup>

City	G.M.D.	L.D.	L.L.	Dimensions	Acreage			
		15	651		Return	Deed	Plat Comp.	Used

Subdivision	Block	Lot	Plat Bk.	Page
EAGLE WATCH SECT G UNIT I		70	39	416

Brief Legal Description

1000

1000

1000

1000

1000

1000

1000

1000

1000

1000

1000

1000

1000

1000

1000

1000

1000

1000

1000

1000

1000

1000

1000

1000

1000

1000

1000

Property Acquired From:	MAP BLOCK PAR SUB OLD: 1516B	455		15-168		455
Acct. No.	NEW: 1504D	Photo	Call No	Map	Block	Parcel
		072				

Date	Grantor (From)	Grantee (To)	D.B.	Pg.	Type	W.D. Cons
7-13-90	EAGLE WATCH LTD.	Loren Construction Co. <sup>IWC</sup>	883	202	WD	5 lots 105 <sup>00</sup>
8-31-90	Loren Construction Co. <sup>IWC</sup>	Julie D. Burton	896	99	WD	113 <sup>90</sup>
11-30-91	Burton, James Scott <sup>Julie D. Burton</sup>	Corbin, Rebecca Jolly	1085	258	WD	128 <sup>00</sup>

City	G.M.D.	L.D.	L.L.	Dimensions	Acreage				
		15	1051		Return	Deed	Plat	Comp.	Used
Subdivision					Block	Lot	Plat Bk.	Page	
EAGLE WATCH SECT G UNIT I						71	39	46	
Brief Legal Description									

Yours  
Sincerely,  
[Signature]

Property Acquired From:	MAP	BLOCK	PAR	SUB		
Acct. No.	OLD: 1516B		456		15-16B	456
	NEW: 1504D		Photo 073	Call No	Map	Block
						Parcel

Date	Grantor (From)	Grantee (To)	D.B.	Pg.	Type	W.D. Cons
7-9-90	EAGLE WATCH LTD.	(Inc) Wintergreen Company	88.3	63	WD	8 Lots 196 <sup>00</sup>
11-28-90	Wintergreen Company	Sandra Leigh Jones Powers, John J. &	928	58	WD	119 <sup>10</sup>
4-6-92	(FKA Sandra Lee Jones) Powers, John J. & Sandra Leigh	CREE, William R. & June M.	1182	97	WD	124.90

City	G.M.D.	L.D.	L.L.	Dimensions	Acreage				
					Return	Deed	Plat	Comp.	Used
		15	651						

Subdivision	Block	Lot	Plat Bk.	Page
EAGLE WATCH SECT G. UNIT I		72	39	46

Brief Legal Description

1950

1951

1952

1953

1954

1955

1956

1957

1958

1959

1960

1961

1962

1963

1964

1965

Property  
Acquired From:  
Acct. No.

MAP BLOCK  
OLD: 1516B  
NEW: 1504D

PAR SUB  
457  
Photo Call No  
074

15-10B  
457  
Map Block Parcel

Date	Grantor (From)	Grantee (To)	D.B.	Pg.	Type	W.D. Cons
9-26-90	EAGLE WATCH LTD.	McLaughlin Construction Company	910	289	WD	20 <sup>30</sup>
1-14-91	McLaughlin Const.	BRESLIN, DAVID P. & MARY M.	948	292	WD	114 <sup>00</sup>

City	G.M.D.	L.D.	L.L.	Dimensions	Acreage				
					Return	Deed	Plat	Comp.	Used
		15	651						
Subdivision					Block	Lot	Plat Bk.	Page	
EAGLE WATCH SECT. G. UNIT I						73	39	46	
Brief Legal Description									

1920

10

11

12

13

14

15

16

17

18

19

20

21

22


23

24

25

Property Acquired From:	MAP OLD: 1516B	BLOCK	PAR 458	SUB	15-110B		458
Acct. No: 201 Indian Ridge Tract	NEW: 1504D		Photo	Call No	Map	Block	Parcel

Date	Grantor (From)	Grantee (To)	D.B.	Pg.	Type	W.D. Cons
11-19-90	EAGLE WATCH LTD.	Loren Construction Co. <sup>INC.</sup>	925	202	WD	82.60
3-15-91	Loren Construction Co. <sup>INC.</sup>	Dianna C. Driscoll Robert T. &	968	21	WD	126.90
4/30/96		<sup>SUZANNE</sup> McGEARY, BRIAN &	2385	101	W/D	112.80
1/24/99	<sup>STACY</sup> DOTSON, RAYMOND &	" " "	3523	80	QC	FOR. OIAC 1.50 623#
City		G.M.D.	L.D.	L.L.	Dimensions	Acreage
			15	651		
Subdivision		Block	Lot	Plat	Bk.	Page
EAGLE WATCH SECT G UNIT I			74	39		46
Brief Legal Description		E PART OF 75				




Property Acquired From:	MAP . BLOCK	PAR . SUB
Asst. No. <i>203 Indian Head Trail</i>	OLD: 1516B	459
	NEW: 1504D	076

<i>15-16B</i>		<i>459</i>
Map	Block	Parcel

Date	Grantor (From)	Grantee (To)	D.B.	Pg.	Type	W.D. Cons
<i>11-30-90</i>	<i>EAGLE WATCH LTD</i>	<i>McKenzie-Perry Homes INC</i>	<i>934</i>	<i>184</i>	<i>WD</i>	<i>2 lots 45<sup>00</sup></i>
<i>4-5-91</i>	<i>McKenzie-Perry Homes INC</i>	<i>Tracy Wilson Perry</i>	<i>975</i>	<i>216</i>	<i>WD</i>	<i>104<sup>00</sup></i>
<i>9/15/97</i>		<i>STACY DOTSON, RAYMOND</i>	<i>2837</i>	<i>344</i>	<i>W/D</i>	<i>131<sup>00</sup></i>
<i>10/26/01</i>	<i>DOTSON, STACY</i>	<i>DOTSON, RAY D.</i>	<i>4950</i>	<i>91</i>	<i>QC</i>	<i>-0-</i>

City	G.M.D.	L.D.	L.L.	Dimensions	Acreage				
		<i>15</i>	<i>651</i>		Return	Deed	Plat	Comp.	Used
Subdivision					Block	Lot	Plat Bk.	Page	
<i>EAGLE WATCH SECT G UNIT I</i>					<i>PAGE</i>	<i>OF 75</i>	<i>39</i>	<i>46</i>	
Brief Legal Description									



Property Acquired From:	MAP BLOCK PAR SUB	15-16B	460	4100
Acct. No.	OLD: 1516B	Map	Block	Parcel
	NEW: 1504D			
			077	

Date	Grantor (From)	Grantee (To)	D.B.	Pg.	Type	W.D. Cons
7-12-90	EAGLE WATCH LTD.	Crawford Robert G., <sup>INC</sup>	883	161	WD	8 hats 184 <sup>00</sup>
10-30-90	Crawford, Robert G., <sup>INC</sup>	<sup>Teresa W.</sup> Apuzzo, Peter J. &	919	297	WD	153 <sup>00</sup>

City	G.M.D.	L.D.	L.L.	Dimensions	Acreage				
		15	051		Return	Deed	Plat	Comp.	Used
Subdivision					Block	Lot	Plat Bk.	Page	
EAGLE WATCH SECT G. UNIT I						70	39	46	
Brief Legal Description									


Y. M.  
12. 3. 19

Property Acquired From:	MAP	BLOCK	PAR	SUB
Acct. No.	OLD: 1516B		461	
	NEW: 1504D		Photo	Call No
			078	

15-108B		461
Map	Block	Parcel

Date	Grantor (From)	Grantee (To)	D.B.	Pg.	Type	W.D. Cons
1991	EAGLE WATCH LTD	CRAWFORD, Robert G. INC.	955	306	WD	189 <sup>20</sup>
6-3-91	Crawford, Robert G. Inc.	Mundquist, J. Thomas Jr.	1011	28	WD	162 <sup>08</sup>


City	G.M.D.	L.D.	L.L.	Dimensions	Acreage				
		15	1051		Return	Deed	Plat	Comp.	Used
Subdivision					Block	Lot	Plat Bk.	Page	
EAGLE WATCH SECT G UNIT I						77	39	46	
Brief Legal Description									



Property Acquired From:	MAP BLOCK	PAR SUB	15-16B		462	462
Acct. No.	OLD: 1516B	Photo	Call No	Map	Block	Parcel
	NEW: 1504D	079				

Date	Grantor (From)	Grantee (To)	D.B.	Pg.	Type	W.D. Cons
8-30-90	EAGLE WATCH LTD.	McKenzie - Perry Homes	894	39	WD	50 <sup>30</sup>
10-30-90	McKenzie - Perry Homes, Inc.	Maloney, Joseph T.	924	315	WD	150 <sup>00</sup>
10-30-92	Maloney, Joseph T.	Maloney, Joseph T. & Pamela D.	1349	338	WD	0

City	G.M.D.	L.D.	L.L.	Dimensions	Acreage				
		15	1001		Return	Deed	Plat	Comp.	Used
Subdivision					Block	Lot	Plat Bk.	Page	
EAGLE WATCH SECT. G. UNIT I						78	39	46	
Brief Legal Description									



Property Acquired From:	MAP BLOCK PAR SUB OLD: 1516B	15-10B	463	463
Acct. No.	NEW: 1504D	Map	Block	Parcel
				463
			Photo	Call No
			080	

Date	Grantor (From)	Grantee (To)	D.B.	Pg.	Type	W.D. Cons
	EAGLE WATCH LTD.					
3-27-92	CRAWFORD, ROBERT G. INC.	CALKINS, JOHN R. & JILL A.	1182	265	WD	184.50

City	G.M.D.	L.D.	L.L.	Dimensions	Acreage				
		15	651		Return	Deed	Plat	Comp.	Used

Subdivision	Block	Lot	Plat Bk.	Page
EAGLE WATCH SECT. G. UNIT I		79	39	46

Brief Legal Description

1911

1912

1913

1914

1915

1916

1917

1918

1919

1920

1921

1922

1923

1924

1925

Property Acquired From: 1706  
 Acct. No. W'st

MAP BLOCK PAR SUB  
 OLD: 1516B 464  
 NEW: 1504D 081

15-12-83  
 Map Block Parcel  
 464

Date	Grantor (From)	Grantee (To)	D.B.	Pg.	Type	W.D. Cons
9-19-91	EAGLE WATCH LTD.	La Bonte James F.	1059	69	WD	47 <sup>20</sup>
10-14-91	La Bonte, James F.	La Bonte, Jim Builders, Inc.	1074	97	WD	5
8-13-92	LABONTE, JIM BUILDERS	RAMSEY, REBECCA A. & ROBERT S.	1264	155	J.T.S WD	166 <sup>90</sup>

City	G.M.D.	L.D.	L.L.	Dimensions	Acreage				
		15	651		Return	Deed	Plat	Comp.	Used
Subdivision					Block	Lot	Plat Bk.	Page	
EAGLE WATCH SECT. G. UNIT I						80	39	46	
Brief Legal Description									

Y  
THE

Property Acquired From:	MAP. BLOCK	PAR SUB		
Acct. No.	OLD: 1516B	465		
	NEW: 1504D	Call No		
		082		

15-16B		465
Map	Block	Parcel

Date	Grantor (From)	Grantee (To)	D.B.	Pg.	Type	W.D. Cons
1-91	EAGLE WATCH LTD.	TRAVELER Bldrs. INC.	947	210	LWD	81 <sup>60</sup>
5-21-91	Traveler Builders, Inc.	<sup>Dawn M.</sup> Knuckles, Michael P.	1013	112	W.D.	169 <sup>00</sup>

City	G.M.D.	L.D.	L.L.	Dimensions	Acreage				
					Return	Deed	Plat	Comp.	Used
		15	6051						
Subdivision					Block	Lot	Plat Bk.	Page	
EAGLE WATCH SECT. G. UNIT I						81	39		46
Brief Legal Description									

Y100  
1917

Property Acquired From:	MAP BLOCK	PAR SUB
Acct. No.	OLD: 1516B	466
	NEW: 1504D	Photo Call No
		083

1516B		466
Map	Block	Parcel

Date	Grantor (From)	Grantee (To)	D.B.	Pg.	Type	W.D. Cons
1-22-91	EAGLE WATCH LTD.	LOREN CONST CO., INC.	949	107	LTD. WD	4 LOTS 332.20
6-27-91	Loren Construction Co. Inc.	E. Melinda F. McDermott McDermott, Steven A.	1018	20	WD	158.58

City	G.M.D.	L.D.	L.L.	Dimensions	Acreage				
		15	651		Return	Deed	Plat	Comp.	Used

Subdivision	Block	Lot	Plat Bk.	Page
EAGLE WATCH SECT G. UNIT I		82	39	46
Brief Legal Description				



Property Acquired From:	MAP BLOCK PAR SUB OLD: 1516B 467
Acct. No.	Photo Call No NEW: 1504D 084


15-16B		467
Map	Block	Parcel

Date	Grantor (From)	Grantee (To)	D.B.	Pg.	Type	W.D. Cons
7-19-90	EAGLE WATCH LTD.	Loren Construction Co. <sup>Inc.</sup>	886	86	WD	3 Lots 88 <sup>00</sup>
9-28-90	Loren Construction Co. <sup>INC</sup>	Wilborn, Gerald T.	907	133	WD	157 <sup>20</sup>

City	G.M.D.	L.D.	L.L.	Dimensions	Acreage				
		15	651		Return	Deed	Plat	Comp.	Used

Subdivision	Block	Lot	Plat Bk.	Page
EAGLE WATCH SECT G. UNIT I		83	39	46


Brief Legal Description



Property Acquired From:	MAP BLOCK PAR SUB OLD: 1516B .468	15-16B	468
Acct. No.	NEW: 1504D	Map	Block Parcel 468
			Photo Call No 085

Date	Grantor (From)	Grantee (To)	D.B.	Pg.	Type	W.D. Cons
5-20-91	EAGLE WATCH P. SHIP	Boehm, <sup>Amy B. Boehm</sup> Mitchell J. E.	1000	99	WD	244.90

City	G.M.D.	L.D.	L.L.	Dimensions	Acreage				
		15	(65)		Return	Deed	Plat	Comp.	Used
Subdivision					Block	Lot	Plat Bk.	Page	
EAGLE WATCH SECT 2 UNIT I						1	39	115	
Brief Legal Description									




Property Acquired From:	MAP BLOCK PAR SUB	OLD: 1516B	469
Acct. No. 3256 Eagle Watch Dr	Photo	NEW: 1504D	Call No 086

15-16B		469
Map	Block	Parcel

Date	Grantor (From)	Grantee (To)	D.B.	Pg.	Type	W.D. Cons
3-15-91	EAGLE WATCH P. SHIP	Haymore, D.H.	965	243	WD	41 <sup>30</sup>
12-12-91	Haymore, D.H.	Brenda L. Silva, Richard K., Jr	1103	266	WD	208 <sup>30</sup>


City	G.M.D.	L.D.	L.L.	Dimensions	Acreage			
		15	1651		Return	Deed	Plat Comp.	Used
Subdivision					Block	Lot	Plat Bk.	Page
EAGLE WATCH SECT. L UNIT I						2	39	115
Brief Legal Description								



Property Acquired From:	MAP: 1516B	BLOCK	PAR: 470	SUB
Acct. No. 3254	Eagle Watch Trce		Photo	Call No
	NEW: 1504D		087	

15-16B		470
Map	Block	Parcel

Date	Grantor (From)	Grantee (To)	D.B.	Pg.	Type	W.D. Cons		
1/29/91	EAGLE WATCH P'SHIP	Jennings Construction, Inc.	228	221	W	30 <sup>30</sup>		
6-18-91	Jennings Construction, Inc.	Mary M. Lehner Lehner, Victor C. E.	2016	40	WD	177 <sup>80</sup>		
City		G.M.D.	L.D.	L.L.	Dimensions		Acreage	
			15	651				
Subdivision					Block	Lot	Plat Bk.	Page
EAGLE WATCH SECT L UNIT T						3	39	115
Brief Legal Description								



Property Acquired From:	MAP	BLOCK	PAR	SUB
Acst. No. 1001 Longwood Drive	OLD: 1516B		471	
	NEW: 1504D		Photo	Call No
			088	


15-16B		471
Map	Block	Parcel

Date	Grantor (From)	Grantee (To)	D.B.	Pg.	Type	W.D. Cons
12-11-90	EAGLE WATCH, P. SHIP	M <sup>c</sup> Kenzie - Perry Homes <sup>Inc.</sup>	933	38	W/D	4 lots 161.30
4-26-91	M <sup>c</sup> Kenzie, Perry Homes <sup>Inc.</sup>	CAVANAGH, LOUIS R. + <sup>L. Ann</sup>	991	235	W/D	159.90

City	G.M.D.	L.D.	L.L.	Dimensions	Acreage				
		15	651		Return	Deed	Plat	Comp.	Used

Subdivision	Block	Lot	Plat Bk.	Page
EAGLE WATCH SECT L UNIT I		4	39	115

Brief Legal Description




Property Acquired From:	MAP	BLOCK	PAR	SUB
Acct. No.	OLD: 1516B		472	
	NEW: 1504D		Photo	Call No
			089	

15-16B		472
Map	Block	Parcel

Date	Grantor (From)	Grantee (To)	D.B.	Pg.	Type	W.D. Cons
11-9-90	EAGLE WATCH P. SHIP	Loren Construction Co. <sup>INC</sup>	925	202	WD	32 <sup>62</sup>
6-28-91	Loren Construction <sup>Inc.</sup>	Teresa H. Allen, John B. Allen	1017	49	WD	175 <sup>80</sup>

City	G.M.D.	L.D.	L.L.	Dimensions	Acreage				
		15	651		Return	Deed	Plat	Comp.	Used
Subdivision					Block	Lot	Plat Bk.	Page	
EAGLE WATCH SECT L UNIT I						5	39	115	
Brief Legal Description									




Property Acquired From:	MAP: 1516B	BLOCK	PAR 473	SUB
Acct. No.	NEW: 1504D		Photo 090	Call No

15-11aB		473
Map	Block	Parcel

Date	Grantor (From)	Grantee (To)	D.B.	Pg.	Type	W.D. Cons
3-21-91	EAGLE WATCH P. SHIP	Bunn W.E. & Associates	968	231	WD	2 Lots 76 <sup>60</sup>
4-24-91	Bunn, W.E. & Associates, Inc.	Parlato, Marilyn J. Parlato, Thomas &	1039	215	WD	205 <sup>40</sup>
			1092	188	Re-Rev.	

City	G.M.D.	L.D.	L.L.	Dimensions	Acreage				
		15	646 651		Return	Deed	Plat	Comp.	Used
Subdivision					Block	Lot	Plat Bk.	Page	
EAGLE WATCH SECT L UNIT I						34	39	115	
Brief Legal Description									




Property Acquired From:	MAP BLOCK PAR SUB
Acct. No.	OLD: 1516B
	NEW: 1504D
	Photo Call No
	474 091

15-16B		474
Map	Block	Parcel

Date	Grantor (From)	Grantee (To)	D.B.	Pg.	Type	W.D. Cons
10-12-90	EAGLE WATCH P. SHIP	Merritt, W.D. Construction Co., Inc.	910	157	WD	3030
7-1-91	Merritt, W.D. Construction Co., Inc.	Lowe, George M.	1023	153	WD	159.90

City	G.M.D.	L.D.	L.L.	Dimensions	Acreage				
		15	646		Return	Deed	Plat	Comp.	Used
			651						

Subdivision	Block	Lot	Plat Bk.	Page
EAGLE WATCH SECT L UNIT I		35	39	115
Brief Legal Description				




Property Acquired From:	MAP	BLOCK	PAR	SUB
Acct. No.	OLD: 1516B		475	
	NEW: 1504D		Photo	Call No
			092	

15-16B		475
Map	Block	Parcel

Date	Grantor (From)	Grantee (To)	D.B.	Pg.	Type	W.D. Cons
5-23-91	EAGLE WATCH P. SHIP	McKenzie-Perry Homes, Inc	1010	252	WD	2685 175.00
9-30-91	McKenzie-Perry Homes, Inc.	Judith H. d Hultquist, John W. &	1068	107	WD	157.00

City	G.M.D.	L.D.	L.L.	Dimensions	Acreage				
		15	646		Return	Deed	Plat	Comp.	Used
Subdivision					Block	Lot	Plat	Bk.	Page
EAGLE WATCH SECT L UNIT I						36	39		115
Brief Legal Description									



Property Acquired From:	MAP	BLOCK	PAR	SUB
Acct. No.	OLD: 1516B		476	
	NEW: 1504D		Photo	Call No
			093	


15-16B		476
Map	Block	Parcel

Date	Grantor (From)	Grantee (To)	D.B.	Pg.	Type	W.D. Cons
11-9-90	EAGLE WATCH P. SHIP	Loren Construction Co. <sup>Inc.</sup>	925	202	WD	3 lots 82 <sup>60</sup>
8-17-91	Loren Const. Co., Inc.	Leigh Tara Barr Barr, Clifford, &	1044	309	WD	168 <sup>40</sup>

City	G.M.D.	L.D.	L.L.	Dimensions	Acreage				
		15	1646		Return	Deed	Plat	Comp.	Used

Subdivision	Block	Lot	Plat Bk.	Page
EAGLE WATCH SECT L UNIT I		24	39	115

Brief Legal Description



Property Acquired From:	MAP	BLOCK	PAR	SUB
Acct. No.	OLD: 1516B		477	
	NEW: 1504D		Photo	Call No
			094	


15-16B		477
Map	Block	Parcel

Date	Grantor (From)	Grantee (To)	D.B.	Pg.	Type	W.D. Cons
10-22-90	EAGLE WATCH P. SHIP Inc.	McKenzie - Perry Homes Dianne Tyus Lee	914	81	WD	(11 Lots) 224 <sup>30</sup>
2-28-91	McKenzie - Perry Homes Dianne Tyus Lee	Lee, W. Randolph aka Randolph Lee	961	187	WD	278 <sup>60</sup>
5-8-92	Lee, W. Randolph	Lee, Wilbert Randolph	1228	48	00	0

City	G.M.D.	L.D.	L.L.	Dimensions	Acreage				
		15	646		Return	Deed	Plat	Comp.	Used

Subdivision	Block	Lot	Plat Bk.	Page
EAGLE WATCH SECT L UNIT I		23	39	115


Brief Legal Description



Property Acquired From:	MAP BLOCK	PAR SUB	15-10B	478
Acct. No.	OLD: 1516B	478	Map	Block
	NEW: 1504D	Photo	Call No	Parcel
		095		

Date	Grantor (From)	Grantee (To)	D.B.	Pg.	Type	W.D. Cons
1/20/90	EAGLE WATCH P. SHIP	Sequoya Construction Inc.	927	330	W	64 <sup>30</sup>
5/29/91	Sequoya Construction, Inc.	Jeanne K. Williams Williams, Thomas H. E	1003	112	WD	311 <sup>88</sup>


City	G.M.D.	L.D.	L.L.	Dimensions	Acreage				
		15	1646		Return	Deed	Plat	Comp.	Used
Subdivision					Block	Lot	Plat Bk.	Page	
EAGLE WATCH SECT L UNIT I					-	37	39	115	
Brief Legal Description									



Property Acquired From:	MAP	BLOCK	PAR	SUB	15-110B		479
Acct. No.	OLD: 1516B		479		Map	Block	Parcel
	NEW: 1504D		Photo	Call No			
			096				

Date	Grantor (From)	Grantee (To)	D.B.	Pg.	Type	W.D. Cons
2-15-91	EAGLE WATCH P. SHIP	Clamon Associates Inc	958	255	WD	2 lots 99 <sup>50</sup>
11-12-91	Clamon Associates, INC	Doris Leod Eng Eng Kirby J. &	1089	185	WD	275 <sup>00</sup>

City	G.M.D.	L.D.	L.L.	Dimensions	Acreage				
		15	646		Return	Deed	Plat	Comp.	Used
Subdivision					Block	Lot	Plat Bk.	Page	
EAGLE WATCH SECT L UNIT I						38	39	115	
Brief Legal Description									




Property Acquired From: MAP BLOCK  
 OLD: 1516B  
 Acct. No. 1008 *Kenwood Drive*  
 NEW: 1504D

PAR SUB  
 480  
 Photo Call No  
 097

1516B  
 480  
 Map Block Parcel

Date	Grantor (From)	Grantee (To)	D.B.	Pg.	Type	W.D. Cons				
4/10/91	EAGLE WATCH P. SHIP	Loren Construction Co. Inc	982	149	W	86 <sup>60</sup> (20A)				
7-30-91	Loren Const. Co., INC.	Pierce, Sandra L. Pierce, Robert L. 2	1037	110	WD	271 <sup>00</sup>				
City		G.M.D.	L.D.	L.L.	Dimensions		Acreage			
			15	646			Return	Deed	Plat Comp.	Used
Subdivision					Block	Lot	Plat Bk.	Page		
EAGLE WATCH SECT L UNIT I						39	39	115		
Brief Legal Description										




Property Acquired From:	MAP BLOCK	PAR SUB
Acct. No.	OLD: 1516B	481
	NEW: 1504D	Photo Call No
		098

15-16B		481
Map	Block	Parcel

Date	Grantor (From)	Grantee (To)	D.B.	Pg.	Type	W.D. Cons
12-15-90	EAGLE WATCH P. SHIP	Stephens, J.W. Builder <sup>Inc</sup> 912		242	WD	3430
1-18-91	Stephens, J.W. Builder <sup>Inc</sup>	Shari E. Brunson Brunson, Phillip M. 949		3	WD	26160

City	G.M.D.	L.D.	L.L.	Dimensions	Acreage				
		15	646		Return	Deed	Plat	Comp.	Used


Subdivision	Block	Lot	Plat Bk.	Page
EAGLE WATCH SECT L UNIT I		40	39	115
Brief Legal Description				



Property Acquired From:	MAP BLOCK OLD: 1516B	PAR SUB 482			
Acct. No.	NEW: 1504D	Photo	Call No	15-16B	482
				Map	Block
		099			Parcel

Date	Grantor (From)	Grantee (To)	D.B.	Pg.	Type	W.D. Cons
12-14-90	EAGLE WATCH PSHIP	Daws, Kenna J, Inc	935	172	WD	3430
4-16-91	Daws, Kenna J, Inc.	E. Carol Wiegand Wiegand, E. Richard	981	1	WD	226'0

City	G.M.D.	L.D.	L.L.	Dimensions	Acreage				
					Return	Deed	Plat	Comp.	Used
1		15	646 651						
Subdivision					Block	Lot	Plat Bk.	Page	
EAGLE WATCH SECT L UNIT I						50	39	115	
Brief Legal Description									




Property	MAP. BLOCK	PAR SUB
Acquired From:	OLD: 1516B	483
Acct. No.	NEW: 1504D	Photo Call No
		100

15-16B		483
Map	Block	Parcel

Date	Grantor (From)	Grantee (To)	D.B.	Pg.	Type	W.D. Cons
11-20-90	EAGLE WATCH P. SHOP	Sequoia Construction <sup>INC</sup>	925	215	WD	34 <sup>30</sup>
5-1-91	Sequoia Construction <sup>INC</sup>	Wilson, Catherine Malbone Wilson, Charles Scott	990	161	WD	199 <sup>10</sup>

City	G.M.D.	L.D.	L.L.	Dimensions	Acreage				
		15	646 651		Return	Deed	Plat	Comp.	Used
Subdivision					Block	Lot	Plat Bk.	Page	
EAGLE WATCH SECT L UNIT I						51	39	115	
Brief Legal Description									



Property Acquired From:	MAP OLD: 1516B	BLOCK	PAR 484	SUB
Acct. No.	NEW: 1504D		Photo	Call No
			101	


15-16B		484
Map	Block	Parcel

Date	Grantor (From)	Grantee (To)	D.B.	Pg.	Type	W.D. Cons
5-7-91	EAGLE WATCH P. SHIP	Daws, Kenna J., Inc	989	152	WD	55 <sup>30</sup>
8-27-91	Daws, Kenna J., Inc	McLaughlin, James F.	1049	333	WD	252 <sup>00</sup>
8-27-91	McLaughlin, James F.	McLaughlin, James F. <sup>Laura F.</sup>	1059	243	WD	-

City	G.M.D.	L.D.	L.L.	Dimensions	Acreage				
		15	1051		Return	Deed	Plat	Comp.	Used

Subdivision	Block	Lot	Plat Bk.	Page
EAGLE WATCH SECT L UNIT I		177	39	115

Brief Legal Description




Property  
Acquired From:  
Acct. No.

MAP	BLOCK	PAR	SUB
OLD: 1516B		485	
NEW: 1504D		Photo	Call No
		102	

15-11aB		485
Map	Block	Parcel

Date	Grantor (From)	Grantee (To)	D.B.	Pg.	Type	W.D. Cons
5-30-91	EAGLE WATCH P. SHIP	McKenzie-Perry Home, Inc.	1005	275	WD	5 1075 200.00
3-31-92	McKenzie-Perry Homes Inc	Stone, James E. Jr & Irene	1177	254	WD	248.00


City	G.M.D.	L.D.	L.L.	Dimensions	Acreage				
		15	651		Return	Deed	Plat	Comp.	Used
Subdivision					Block	Lot	Plat Bk.	Page	
EAGLE WATCH SECT L UNIT I						178	39	115	
Brief Legal Description									



Property Acquired From:	MAP BLOCK	PAR SUB	15-16B	486	486
Acct. No.	OLD: 1516B	Photo	Map	Call No	Parcel
	NEW: 1504D	103			

Date	Grantor (From)	Grantee (To)	D.B.	Pg.	Type	W.D. Cons
5-28-91	EAGLE WATCH P. SHIP	Crawford, Robert G., Inc.	1002	45	WD	31040 168'
11-6-91	Crawford, Robert G., Inc.	Fattes, James J.	1138	202	WD	25899


City	G.M.D.	L.D.	L.L.	Dimensions	Acreage				
		15	651		Return	Deed	Plat	Comp.	Used
Subdivision					Block	Lot	Plat Bk.	Page	
EAGLE WATCH SECT L UNIT I						179	39	115	
Brief Legal Description									



Property	MAP: BLOCK	PAR	SUB	15-16B	487	487
Acquired From:	OLD: 1516B	487				
Acct. No.	NEW: 1504D	Photo	Call No	Map	Block	Parcel
		104				

Date	Grantor (From)	Grantee (To)	D.B.	Pg.	Type	W.D. Cons
2-6-91	EAGLE WATCH P. SHIP	Jennings Construction Inc.	952	71	WD	3 lots 13240
8-29-91	Jennings Consti, Inc.	Lauren M. Hancock Hancock, Steve &	1053	165	WD	20460

City	G.M.D.	L.D.	L.L.	Dimensions	Acreage				
					Return	Deed	Plat	Comp.	Used
		15	1651						
Subdivision					Block	Lot	Plat Bk.	Page	
EAGLE WATCH SECT. UNIT I						180	39	115	
Brief Legal Description									




Property Acquired From:	MAP --- BLOCK	PAR --- SUB		
Acct. No. <i>3259</i>	OLD: 1516B	488		
	NEW: <i>1504D</i>	Photo 105	Call No	

<i>15-16B</i>		<i>488</i>
Map	Block	Parcel

Date	Grantor (From)	Grantee (To)	D.B.	Pg.	Type	W.D. Cons
<i>3-27-91</i>	<i>EAGLE WATCH P. SHIP</i>	<i>Daws, Kenna J. Inc.</i>	<i>974</i>	<i>138</i>	<i>WD</i>	<i>55<sup>80</sup></i>
<i>8-29-91</i>	<i>Daws, Kenna J., Inc.</i>	<i>Beverly C. Gendematte, Duane H.</i>	<i>1060</i>	<i>117</i>	<i>WD</i>	<i>263<sup>80</sup></i>

City	G.M.D.	L.D.	L.L.	Dimensions	Acreage				
					Return	Deed	Plat	Comp.	Used
		<i>15</i>	<i>651</i>						
Subdivision					Block	Lot	Plat Bk.	Page	
<i>EAGLE WATCH SECT 1 UNIT I</i>						<i>181</i>	<i>39</i>	<i>115</i>	
Brief Legal Description									




Property Acquired From:	MAP BLOCK	PAR SUB
Acct. No. 3361 Eagle Watch Drive	OLD: 1516B	489
NEW: 1504D	Photo 106	Call No

15-11aB		489
Map	Block	Parcel

Date	Grantor (From)	Grantee (To)	D.B.	Pg.	Type	W.D. Cons
5-21-91	EAGLE WATCH P. SHIP	Mckenzie Perry Homes Inc.	997	43	W/O	55.30
6-2-91	Mckenzie-Perry Homes Inc.	Leam Callardy Callardy, Linda S. &	1018	340	WD	187.20

City	G.M.D.	L.D.	L.L.	Dimensions	Acreage				
		15	651		Return	Deed	Plat	Comp.	Used
Subdivision					Block	Lot	Plat Bk.	Page	
EAGLE WATCH SECT L UNIT T						182	39	115	
Brief Legal Description									



Property  
 Acquired From:  
 Aect. No. 3283

MAP BLOCK PAR SUB  
 OLD: 15168  
 490  
 PHOTO Call No  
 NEW: 1504D 107


15-168  
 Map Block Parcel  
490

Date	Grantor (From)	Grantee (To)	D.B.	Pg.	Type	W.D. Cons
	Eagle Watch Partnership					

City	G.M.D.	L.D.	L.L.	Dimensions	Acreage				
					Return	Deed	Plat	Comp.	Used
		<u>15</u>	<u>652</u>						


Subdivision	Block	Lot	Plat Bk.	Page
EAGLE WATCH SECT. F UNIT 1		<u>1</u>	<u>42</u>	<u>122</u>

Brief Legal Description



Property Acquired From:	MAP .BLOCK OLD: 1516B NEW: 1504D	PAR SUB 491 Call No 108	15-10B		491
Acct. No. 402			Map	Block	Parcel

Date	Grantor (From)	Grantee (To)	D.B.	Pg.	Type	W.D. Cons					
10/26/92	Eagle Watch Partnership	McKenzie-Peppy Homes Inc	13/16	297	W	(2/10/95) 194 20					
City		G.M.D.	L.D.	L.L.	Dimensions		Acreage				
			15	652			Return	Deed	Plat	Comp.	Used
Subdivision							Block	Lot	Plat	Bk.	Page
EAGLE WATCH SECT. F UNIT 1								2	42		122
Brief Legal Description											



Property  
 Acquired From:  
 Acct. No. 404

MAP BLOCK PAR SUB  
 OLD: 1516B " 492  
 NEW: 1504D 109


15-16B		492
Map	Block	Parcel

Date	Grantor (From)	Grantee (To)	D.B.	Pg.	Type	W.D. Cons
7-16-92	Eagle Watch Partnership	Loren Construction Co. <sup>Inc</sup>	1254	139	WD	136.70 <sup>Shets</sup>
10-1-92	Loren Construction Co. <sup>Inc</sup>	Joan M. Wells & Stella Wells, Douglas A. &	1401	46	WD	220 <sup>10</sup>

City	G.M.D.	L.D.	L.L.	Dimensions	Acreage				
		15	652		Return	Deed	Plat	Comp.	Used

Subdivision	Block	Lot	Plat	Bk.	Page
EAGLE WATCH SECT. F UNIT 1		3		42	122

Brief Legal Description




Property Acquired From:	MAP . BLOCK	PAR SUB	15-16B		493
Acct. No. 406	OLD: 1516B	493	Map	Block	Parcel 493
	NEW: 1504D	110			

Date	Grantor (From)	Grantee (To)	D.B.	Pg.	Type	W.D. Cons
10/27/92	Eagle Watch Partnership	Faver, Lem D, Jr.	1330	282	W	195 <sup>00</sup>
7-16-92			1254	139	WD	136,703 <sup>05</sup>

City	G.M.D.	L.D.	L.L.	Dimensions	Acreage				
					Return	Deed	Plat	Comp.	Used
		15	652						

Subdivision	Block	Lot	Plat Bk.	Page
EAGLE WATCH SECT. F UNIT 1		4	42	122

Brief Legal Description




Property Acquired From:	MAP	BLOCK	PAR	SUB	15-16B		494
Acct. No. 408	OLD: 1516B		494	Call No	Map	Block	Parcel
	NEW: 1504D		111				

Date	Grantor (From)	Grantee (To)	D.B.	Pg.	Type	W.D. Cons
10/22/92	Eagle Watch Partnership	Mary Alice Gresch, Theodore G. +	1238 1325	70 188	WO W	512 223 ad

City	G.M.D.	L.D.	L.L.	Dimensions	Acreage				
					Return	Deed	Plat	Comp.	Used
		15	652						

Subdivision	Block	Lot	Plat Bk.	Page
EAGLE WATCH SECT. F UNIT 1		5	42	122

Brief Legal Description



Property  
Acquired From:  
Acct. No. 410

MAP BLOCK  
OLD: 1516B  
NEW: 1504D  
PAR SUB  
495  
Photo Call No  
112


15-16B  
Map Block Parcel  
495

Date	Grantor (From)	Grantee (To)	D.B.	Pg.	Type	W.D. Cons
8-12-92	Eagle Watch Partnership	Clamon Associates Inc	1271	134	WD	2hals 115-90

City	G.M.D.	L.D.	L.L.	Dimensions	Acreage				
		15	652		Return	Deed	Plat	Comp.	Used

Subdivision	Block	Lot	Plat Bk.	Page
EAGLE WATCH SECT. F UNIT 1		6	42	122

Brief Legal Description




Property Acquired From:	MAP BLOCK PAR SUB	15-16B		496	496
Acct. No. 412	OLD: 1516B	496	Call No	Map	Block
	NEW: 1504D	113			Parcel

Date	Grantor (From)	Grantee (To)	D.B.	Pg.	Type	W.D. Cons
	Eagle Watch Partnership					

City	G.M.D.	L.D.	L.L.	Dimensions	Acreage				
					Return	Deed	Plat	Comp.	Used
		15	652						

Subdivision	Block	Lot	Plat Bk.	Page
EAGLE WATCH SECT. F UNIT 1		7	42	122

Brief Legal Description



Property  
 Acquired From:  
 Acct. No. 414 B

MAP BLOCK PAR SUB  
 OLD: 1516B 497  
 NEW: 1504D 114


<u>15-16B</u>		<u>497</u>
Map	Block	Parcel

Date	Grantor (From)	Grantee (To)	D.B.	Pg.	Type	W.D. Cons
	Eagle Watch Partnership					

City	G.M.D.	L.D.	L.L.	Dimensions	Acreage				
					Return	Deed	Plat	Comp.	Used
		<u>15</u>	<u>652</u>						

Subdivision	Block	Lot	Plat	Bk.	Page
EAGLE WATCH SECT. F UNIT 1		<u>8</u>	<u>42</u>		<u>122</u>

Brief Legal Description



Property Acquired From:	MAP	BLOCK	PAR	SUB	15-16B		498
Acct. No. 416	OLD: 1516B		498	Call No	Map	Block	Parcel


NEW: 1504D	115
------------	-----

Date	Grantor (From)	Grantee (To)	D.B.	Pg.	Type	W.D. Cons
9-14-92	Eagle Watch Partnership	Jennings Construction, Inc.	1286	46	WD	2 Lots 12820

City	G.M.D.	L.D.	L.L.	Dimensions	Acreage				
					Return	Deed	Plat	Comp.	Used
		15	652						

Subdivision	Block	Lot	Plat Bk.	Page
EAGLE WATCH SECT. F UNIT 1		9	42	122

Brief Legal Description



Property  
 Acquired From:  
 Acct. No. 418

MAP BLOCK PAR SUB  
 OLD: 1516B 499  
 NEW: 1504D -116


<u>15-10B</u>		<u>499</u>
Map	Block	Parcel

Date	Grantor (From)	Grantee (To)	D.B.	Pg.	Type	W.D. Cons
	Eagle Watch Partnership					

City	G.M.D.	L.D.	L.L.	Dimensions	Acreage				
					Return	Deed	Plat	Comp.	Used
		<u>15</u>	<u>652</u>						

Subdivision	Block	Lot	Plat Bk.	Page
EAGLE WATCH SECT. F UNIT 1		<u>10</u>	<u>42</u>	<u>122</u>

Brief Legal Description




Property Acquired From:	MAP BLOCK PAR SUB	15-16B	500	500
Acct. No. 419	OLD: 1516B	to	Call No.	
	NEW: 1504D		117	

Date	Grantor (From)	Grantee (To)	D.B.	Pg.	Type	W.D. Cons
8-12-92	Eagle Watch Partnership	Chamon Associates, Inc.	1271	134	WD	2 Lots 11599

City	G.M.D.	L.D.	L.L.	Dimensions	Acreage				
					Return	Deed	Plat	Comp.	Used
		15	652						

Subdivision	Block	Lot	Plat Bk.	Page
EAGLE WATCH SECT. F UNIT 1		11	42	122

Brief Legal Description




Property Acquired From:	MAP: BLOCK	PAR SUB	15-116B	501	501
Acct. No. 417	OLD: 1516B	Call No	Map	Block	Parcel
NEW: 1504D		118			

Date	Grantor (From)	Grantee (To)	D.B.	Pg.	Type	W.D. Cons
11-17-92	Eagle Watch Partnership	Betty Ann Haendel, Charles R. & i	1243 1353	279 105	WD WD	718 <sup>00</sup> 333

City	G.M.D.	L.D.	L.L.	Dimensions	Acreage				
					Return	Deed	Plat	Comp.	Used
		15	652						

Subdivision	Block	Lot	Plat Bk.	Page
EAGLE WATCH SECT. F UNIT 1		12	42	122


Brief Legal Description



Property Acquired From:	MAP	BLOCK	PAR	SUB	15-16B		502
Acct. No. 415	OLD: 1516B		502		Map	Block	Parcel 502
	NEW: 1504D		119				

Date	Grantor (From)	Grantee (To)	D.B.	Pg.	Type	W.D. Cons
	Eagle Watch Partnership					

City	G.M.D.	L.D.	L.L.	Dimensions	Acreage				
					Return	Deed	Plat	Comp.	Used
		15	652						
Subdivision					Block	Lot	Plat Bk.	Page	
EAGLE WATCH SECT. F UNIT 1						13	42	122	
Brief Legal Description									



Property  
 Acquired From:  
 Acct. No. 413

MAP BLOCK PAR SUB  
 OLD: 1516B . 503  
 NEW: 1504D . . . 120


<u>15-16B</u>		<u>503</u>
Map	Block	Parcel

Date	Grantor (From)	Grantee (To)	D.B.	Pg.	Type	W.D. Cons
<u>6-29-92</u>	Eagle Watch Partnership	<u>Haymore, Douglas H.</u>	<u>1232</u>	<u>231</u>	<u>WD</u>	<u>8590</u>

City	G.M.D.	L.D.	L.L.	Dimensions	Acreage				
					Return	Deed	Plat	Comp.	Used
		<u>15</u>	<u>652</u>						

Subdivision	Block	Lot	Plat Bk.	Page
EAGLE WATCH SECT. F UNIT 1		<u>14</u>	<u>42</u>	<u>122</u>

Brief Legal Description




Property Acquired From:	MAP BLOCK PAR SUB	15-16B		504
Acct. No. <i>411 Beachwood Ave</i>	OLD: 1516B	504	Call No	504
	NEW: 1504D	121	Map	Block
				Parcel

Date	Grantor (From)	Grantee (To)	D.B.	Pg.	Type	W.D. Cons
<i>10/23/92</i>	Eagle Watch Partnership	<i>Jennifer D. Sionis Leonard G. +</i>	<i>1225</i> <i>1330</i>	<i>1</i> <i>40</i>	<i>WO</i> <i>W</i>	<i>4635</i> <i>24720</i>

City	G.M.D.	L.D.	L.L.	Dimensions	Acreage				
					Return	Deed	Plat	Comp.	Used
		<i>15</i>	<i>652</i>						

Subdivision	Block	Lot	Plat Bk.	Page
EAGLE WATCH SECT. F UNIT 1		<i>15</i>	<i>42</i>	<i>122</i>

Brief Legal Description



Property  
 Acquired From:  
 Acct. No. 409 L

MAP BLOCK PAR SUB  
 -OLD: -1516B 505  
 -NEW: 1504D - - - 122


<u>15-16B</u>		<u>505</u>
Map	Block	Parcel

Date	Grantor (From)	Grantee (To)	D.B.	Pg.	Type	W.D. Cons
	Eagle Watch Partnership					

City	G.M.D.	L.D.	L.L.	Dimensions	Acreage				
					Return	Deed	Plat	Comp.	Used
		<u>15</u>	<u>652</u>						

Subdivision	Block	Lot	Plat Bk.	Page
EAGLE WATCH SECT. F UNIT 1		<u>16</u>	<u>42</u>	<u>122</u>

Brief Legal Description




Property Acquired From:	MAP BLOCK	PAR SUB	15-16B		506
Acct. No. 407	OLD: 1516B	506	Map	Block	Parcel 506
	NEW: 1504D	123			

Date	Grantor (From)	Grantee (To)	D.B.	Pg.	Type	W.D. Cons
6-26-92	Eagle Watch Partnership	McKenzie - Perry Homes, Inc.	1232	65	WD	3 lots / 13780

City	G.M.D.	L.D.	L.L.	Dimensions	Acreage				
		15	652		Return	Deed	Plat	Comp.	Used

Subdivision	Block	Lot	Plat Bk.	Page
EAGLE WATCH SECT. F UNIT 1		17	42	122

Brief Legal Description



Property  
 Acquired From:  
 Acct. No. 4051

MAP BLOCK PAR SUB  
 OLD: 1516B 507  
 NEW: 1504D 124


15-16B		507
Map	Block	Parcel

Date	Grantor (From)	Grantee (To)	D.B.	Pg.	Type	W.D. Cons
10/19/92	Eagle Watch Partnership	Loren Const. Co. INC.	1367	306	WD	40.70
11/13/92	Loren Const. Co. INC.	STRICKLAND, RANDALL A. & Angela B.	1367	308	WD	199.20

City	G.M.D.	L.D.	L.L.	Dimensions	Acreage				
					Return	Deed	Plat	Comp.	Used
		15	652						

Subdivision	Block	Lot	Plat Bk.	Page
EAGLE WATCH SECT. F UNIT 1		18	42	122

Brief Legal Description



Property  
 Acquired From:  
 Acct. No. 403 De

MAP BLOCK PAR SUB  
 OLD: 1516B 508  
 -NEW: 1504D - - 125


<u>15-16B</u>		<u>508</u>
Map	Block	Parcel

Date	Grantor (From)	Grantee (To)	D.B.	Pg.	Type	W.D. Cons
	Eagle Watch Partnership					

City	G.M.D.	L.D.	L.L.	Dimensions	Acreage				
					Return	Deed	Plat	Comp.	Used
		<u>15</u>	<u>652</u>						

Subdivision	Block	Lot	Plat Bk.	Page
EAGLE WATCH SECT. F UNIT 1		<u>19</u>	<u>42</u>	<u>122</u>

Brief Legal Description



Property Acquired From:	MAP	BLOCK	PAR	SUB
Acct. No. 3281	OLD: 1516B		509	Call No
8/02 401	NEW: 1504D		126	


15-16B		509
Map	Block	Parcel

Date	Grantor (From)	Grantee (To)	D.B.	Pg.	Type	W.D. Cons
10/26/92	Eagle Watch Partnership	McKenzie-Perry Homes, Inc.	1316	297	W	(5/10/85) 174 <sup>20</sup>

City	G.M.D.	L.D.	L.L.	Dimensions	Acreage				
		15	651 652		Return	Deed	Plat	Comp.	Used

Subdivision	Block	Lot	Plat	Bk.	Page
EAGLE WATCH SECT. F UNIT 1		20	42		122

Brief Legal Description



Property Acquired From: MAP BLOCK PAR SUB  
 Acct. No. 3279 OLD: 1516B 510  
 1/2 500 C4 NEW: 1504D 127


15-16B		510
Map	Block	Parcel

Date	Grantor (From)	Grantee (To)	D.B.	Pg.	Type	W.D.Cons
	Eagle Watch Partnership					

City	G.M.D.	L.D.	L.L.	Dimensions	Acreage				
			651		Return	Deed	Plat	Comp.	Used
		15	652						

Subdivision	Block	Lot	Plat Bk.	Page
EAGLE WATCH SECT. F UNIT 1		21	42	122


Brief Legal Description



Property Acquired From:	MAP: BLOCK	PAR SUB	15-16B	511	511
Acct. No. 502	OLD: 1516B	Call No	<i>Capitola</i>		
	NEW: 1504D	128			

Date	Grantor (From)	Grantee (To)	D.B.	Pg.	Type	W.D. Cons
10/8/92	Eagle Watch Partnership	Artisano, David A.	1232 1308	65 176	WD WD	13780 15.3

City	G.M.D.	L.D.	L.L.	Dimensions	Acreage				
		15	651 652		Return	Deed	Plat	Comp.	Used
Subdivision					Block	Lot	Plat Bk.	Page	
EAGLE WATCH SECT. F UNIT 1						22	42	122	
Brief Legal Description									




Property Acquired From:	MAP	BLOCK	PAR	SUB	1516B		512
Aect. No. 504	OLD: 1516B		512		Map	Block	Parcel
	NEW: 1504D		129				

Date	Grantor (From)	Grantee (To)	D.B.	Pg.	Type	W.D. Cons
12-22-92	Eagle Watch Partnership	McKenzie - Perry Homes, Inc	1362	77	WD	21 20

City	G.M.D.	L.D.	L.L.	Dimensions	Acreage				
		15	652		Return	Deed	Plat	Comp.	Used

Subdivision	Block	Lot	Plat	Bk.	Page
EAGLE WATCH SECT. F UNIT 1		23	42		122

Brief Legal Description



Property  
Acquired From:


Acct. No. 506

MAP BLOCK PAR SUB  
OLD: 1516B 513

NEW: 1504D 130

15-16B		513
Map	Block	Parcel

Date	Grantor (From)	Grantee (To)				D.B.	Pg.	Type	W.D. Cons	
	Eagle Watch Partnership									
City		G.M.D.	L.D.	L.L.	Dimensions	Acreage				
			15	652		Return	Deed	Plat	Comp.	Used
Subdivision					Block	Lot	Plat Bk.	Page		
EAGLE WATCH SECT. F UNIT 1						24	42	122		
Brief Legal Description										



Property  
Acquired From:  
Acct. No. *508*

MAP BLOCK PAR SUB  
~~OLD: 1516B~~ ~~514~~  
*Map No. 1516B* Call No  
 NEW: 1504D 131


*1516B* *514*  
 Map Block Parcel

Date	Grantor (From)	Grantee (To)	D.B.	Pg.	Type	W.D. Cons
	Eagle Watch Partnership					

City	G.M.D.	L.D.	L.L.	Dimensions	Acreage				
					Return	Deed	Plat	Comp.	Used
		<i>15</i>	<i>652</i>						

Subdivision	Block	Lot	Plat Bk.	Page
EAGLE WATCH SECT. F UNIT 1		<i>25</i>	<i>42</i>	<i>122</i>

Brief Legal Description



Property  
Acquired From:  
Acct. No. *510*

MAP BLOCK  
OLD: *1516B-1*  
*Map 7015*  
NEW: *1504D*

PAR SUB  
515  
Call No  
132


*15-16B*  
Map Block Parcel  
*515*

Date	Grantor (From)	Grantee (To)	D.B.	Pg.	Type	W.D. Cons
<i>10/10/92</i>	<i>Eagle Watch Partnership</i>	<i>Traveler Builders, Inc.</i>	<i>1312</i>	<i>36</i>	<i>WD</i>	<i>35.20</i>

City	G.M.D.	L.D.	L.L.	Dimensions	Acreage				
					Return	Deed	Plat	Comp.	Used
		<i>15</i>	<i>652</i>						

Subdivision	Block	Lot	Plat Bk.	Page
<i>EAGLE WATCH SECT. F UNIT 1</i>		<i>26</i>	<i>42</i>	<i>122</i>

Brief Legal Description




Property Acquired From:	MAP	BLOCK	PAR	SUB	15-16B		516
Acct. No. 512	OLD: 1516B		516	Call No	Map	Block	Parcel 516
NEW: 1504D		133					

Date	Grantor (From)	Grantee (To)	D.B.	Pg.	Type	W.D. Cons
	Eagle Watch Partnership					

City	G.M.D.	L.D.	L.L.	Dimensions	Acreage				
		15	652		Return	Deed	Plat	Comp.	Used

Subdivision	Block	Lot	Plat Bk.	Page
EAGLE WATCH SECT. F UNIT 1		27	42	122


Brief Legal Description



Property Acquired From:	MAP	BLOCK	PAR	SUB	1516B		517
Acct. No. 514	OLD: 1516B		517	Call No	Map	Block	Parcel
NEW: 1504D		134					

Date	Grantor (From)	Grantee (To)	D.B.	Pg.	Type	W.D. Cons
11/13/92	Eagle Watch Partnership	Mrs. Sullivan Sullivan, Stanley J. &	1222 1341	45 203	WD WD	206.75 380.00

City	G.M.D.	L.D.	L.L.	Dimensions	Acreage				
		15	652		Return	Deed	Plat	Comp.	Used
Subdivision					Block	Lot	Plat Bk.	Page	
EAGLE WATCH SECT. F UNIT 1						28	42	122	
Brief Legal Description									




Property Acquired From:	MAP	BLOCK	PAR	SUB	15-116B		518
Acct. No: 516	OLD: 1516B		518	Call No	Map	Block	Parcel
	NEW: 1504D		135				

Date	Grantor (From)	Grantee (To)	D.B.	Pg.	Type	W.D. Cons
1/25-92	Eagle Watch Partnership	Karen P. Griffin, Richard J.	1355	26	WD	326 <sup>00</sup>
6-9-92			1215	250	WD	190,000 <sup>lot</sup>

City	G.M.D.	L.D.	L.L.	Dimensions	Acreage				
					Return	Deed	Plat	Comp.	Used
		15	652						

Subdivision	Block	Lot	Plat Bk.	Page
EAGLE WATCH SECT. F UNIT 1		29	42	122

Brief Legal Description



Property Acquired From:	MAP BLOCK	PAR SUB
Acct. No. <i>519</i>	OLD: <i>1516B</i>	519
	NEW: <i>1504D</i>	136


<i>15-16B</i>		<i>519</i>
Map	Block	Parcel

Date	Grantor (From)	Grantee (To)	D.B.	Pg.	Type	W.D. Cons
<i>6-25-92</i>	Eagle Watch Partnership	<i>McKenzie - Perry Homes, Inc.</i>	<i>1231</i>	<i>226</i>	<i>WD</i>	<i>7180</i>

City	G.M.D.	L.D.	L.L.	Dimensions	Acreage				
					Return	Deed	Plat	Comp.	Used
		<i>15</i>	<i>652</i>						

Subdivision	Block	Lot	Plat Bk.	Page
EAGLE WATCH SECT. F UNIT 1		<i>30</i>	<i>42</i>	<i>122</i>

Brief Legal Description




Property Acquired From:	MAP	BLOCK	PAR	SUB	1516B		520
Acet. No. 515	OLD: 1516B		520	Call No	1516B	Block	Parcel 520
	NEW: 1504D		137				

Date	Grantor (From)	Grantee (To)	D.B.	Pg.	Type	W.D. Cons
6-2-92	Eagle Watch Partnership	Stephens J. W. Builders	1256	270	WD	7180
11-20-92	Stephens, W.J. Builders, Inc	+ Elsie M. Carlson Gray, Robert M. Carol L.	1346	223	WD	379.10

City	G.M.D.	L.D.	L.L.	Dimensions	Acreage				
		15	652		Return	Deed	Plat	Comp.	Used

Subdivision	Block	Lot	Plat Bk.	Page
EAGLE WATCH SECT. F UNIT 1		31	42	122

Brief Legal Description




Property Acquired From:	MAP BLOCK	PAR SUB	15-16B	521	521
Acct. No. 513	OLD: 1516B	Call No	Map	Block	Parcel
NEW: 1504D		138			

Date	Grantor (From)	Grantee (To)	D.B.	Pg.	Type	W.D. Cons
	Eagle Watch Partnership					

City	G.M.D.	L.D.	L.L.	Dimensions	Acreage				
		15	652		Return	Deed	Plat	Comp.	Used

Subdivision	Block	Lot	Plat Bk.	Page
EAGLE WATCH SECT. F UNIT 1		32	42	122

Brief Legal Description



Property  
 Acquired From:  
 Acct. No. 511

MAP BLOCK PAR SUB  
 OLD: 1516B 522  
 NEW: 1504D 139


<u>15-16B</u>		<u>522</u>
Map	Block	Parcel

Date	Grantor (From)	Grantee (To)	D.B.	Pg.	Type	W.D. Cons
<u>6-9-92</u>	Eagle Watch Partnership	<u>Crawford, Robert G.</u>	<u>1215</u>	<u>250</u>	<u>WD</u>	<u>3 lots 190.00</u>

City	G.M.D.	L.D.	L.L.	Dimensions	Acreage				
					Return	Deed	Plat	Comp.	Used
		<u>15</u>	<u>651</u>						
			<u>652</u>						

Subdivision	Block	Lot	Plat Bk.	Page
<u>EAGLE WATCH SECT. F UNIT 1</u>		<u>33</u>	<u>42</u>	<u>122</u>

Brief Legal Description



Property  
Acquired From:  
Aect. No. 509

MAP - BLOCK  
OLD: 1516B  
NEW: 1504D

PAR SUB  
523  
Proto Call No  
140


15-16B  
Map Block Parcel  
523

Date	Grantor (From)	Grantee (To)	D.B.	Pg.	Type	W.D. Cons
6-26-92	Eagle Watch Partnership	McKenzie-Lessy Homes Inc.	1232	65	WD	3 hats 13780
11-25-92	Homes, Inc McKenzie-Lessy	Mary B. Moore Moore, David H.	1343	117	WD	308 <sup>89</sup>

City	G.M.D.	L.D.	L.L.	Dimensions	Acreage				
		15	651 652		Return	Deed	Plat	Comp.	Used

Subdivision	Block	Lot	Plat	Bk.	Page
EAGLE WATCH SECT. F UNIT 1		34	42		122

Brief Legal Description



Property  
Acquired From:  
Acct. No. 507

MAP BLOCK , PAR SUB  
OLD: 1516B . 524  
NEW: 1504D . 141


1516B		524
Map	Block	Parcel

Date	Grantor (From)	Grantee (To)	D.B.	Pg.	Type	W.D. Cons
	Eagle Watch Partnership					

City	G.M.D.	L.D.	L.L.	Dimensions	Acreage				
					Return	Deed	Plat	Comp.	Used
		15	651 652						

Subdivision	Block	Lot	Plat	Bk.	Page
EAGLE WATCH SECT. F UNIT 1		35	42		122


Brief Legal Description



Property Acquired From:	.MAP BLOCK OLD: 1516B9	PAR SUB 525	15-16B		525
Acct. No. 505	NEW: 1504D	Photo Call No 142	Map	Block	Parcel

Date	Grantor (From)	Grantee (To)	D.B.	Pg.	Type	W.D. Cons
9-14-92	Eagle Watch Partnership	Jennings Construction,	1286	46	WD	2 lots 128 <sup>20</sup>

City	G.M.D.	L.D.	L.L.	Dimensions	Acreage				
		15	651		Return	Deed	Plat	Comp.	Used
Subdivision					Block	Lot	Plat Bk.	Page	
EAGLE WATCH SECT. F UNIT 1						36	42	122	
Brief Legal Description									




Property  
Acquired From:  
Acct. No. 50

MAP BLOCK PAR SUB  
OLD: 1516B . 526  
NEW: 1504D 143

<u>15-16B</u>		<u>526</u>
Map	Block	Parcel

Date	Grantor (From)	Grantee (To)			D.B.	Pg.	Type	W.D.	Cons		
	Eagle Watch Partnership										
City		G.M.D.	L.D.	L.L.	Dimensions		Acreage				
			<u>15</u>	<u>651</u>			Return	Deed	Plat	Comp.	Used
Subdivision					Block	Lot	Plat	Bk.	Page		
EAGLE WATCH SECT. F UNIT 1						<u>37</u>	<u>42</u>		<u>122</u>		
Brief Legal Description											




Property Acquired From:	MAP - BLOCK	PAR SUB.	15-16B		527
Acct. No. 3275	OLD: 1516B	Photo	Call No	Map	Block
9/02 501	NEW: 1504D	144			527 Parcel

Date	Grantor (From)	Grantee (To)	D.B.	Pg.	Type	W.D. Cons
	Eagle Watch Partnership					

City	G.M.D.	L.D.	L.L.	Dimensions	Acreage				
		15	651		Return	Deed	Plat	Comp.	Used

Subdivision	Block	Lot	Plat Bk.	Page
EAGLE WATCH SECT. F UNIT 1		38	42	122

Brief Legal Description




Property Acquired From:	MAP — BLOCK	PAR — SUB
OLD: 1516B	528	
XXXXXXX 1603 GR	NEW: 1504D	Photo Call No
	145	

15-16B		528
Map	Block	Parcel

Date	Grantor (From)	Grantee (To)	D.B.	Pg.	Type	W.D. Cons
	EAGLE WATCH LTD. PARTNERSHIP					

City	G.M.D.	L.D.	L.L.	Dimensions	Acreage				
		15	646		Return	Deed	Plat	Comp.	Used
Subdivision					Block	Lot	Plat Bk.	Page	
EAGLE WATCH SECT. L UNIT III						41	43	15	
Brief Legal Description									




Property Acquired From: MAP BLOCK  
 OLD: 1516B  
~~XXXXXXX~~ 1605 GREENVIEW COURT  
 NEW: 1504D

PAR SUB  
 529  
 Photo Call No  
 146

<i>15-16B</i>		<i>529</i>
Map	Block	Parcel

Date	Grantor (From)	Grantee (To)	D.B.	Pg.	Type	W.D. Cons					
	EAGLE WATCH LTD. PARTNERSHIP										
City		G.M.D.	L.D.	L.L.	Dimensions		Acreage				
			<i>15</i>	<i>646</i>			Return	Deed	Plat	Comp.	Used
Subdivision							Block	Lot	Plat BK.	Page	
EAGLE WATCH SECT. L UNIT III								<i>42</i>	<i>43</i>	<i>15</i>	
Brief Legal Description											



Property Acquired From: **MAP BLOCK**  
 XXXXXXXX 1607 GREENVIEW COURT  
 NEW: 1504D

**PAR SUB**  
 530  
 Photo Call No  
 147

**15-16B** **530**  
 Map Block Parcel

Date	Grantor (From)	Grantee (To)	D.B.	Pg.	Type	W.D. Cons
9-28-92	EAGLE WATCH LTD. PARTNERSHIP	Mckenzie <sup>Inc.</sup> Perry Homes	1290	171	WD	31875 130-20

City	G.M.D.	L.D.	L.L.	Dimensions	Acreage				
					Return	Deed	Plat	Comp.	Used
		15	646						
Subdivision					Block	Lot	Plat Bk.	Page	
EAGLE WATCH SECT. L UNIT III						43	43	15	
Brief Legal Description									



Property Acquired From: **MAP BLOCK PAR SUB**  
 OLD: 1516B  
 1609 GREENVIEW COURT  
 NEW: 1504D

531  
 Photo Call No  
 148


15-16B  
 Map Block Parcel  
 531

Date	Grantor (From)	Grantee (To)	D.B.	Pg.	Type	W.D. Cons
10/27/92	EAGLE WATCH LTD. PARTNERSHIP	Agilvie Construction Company, Inc. & others	1330	99	WD	99.90
11/8/93	Jaws, Kenneth J, Inc	Lamarta, Capla T. + Kenneth P	1590	070	Re-rec	Corrected

City	G.M.D.	L.D.	L.L.	Dimensions	Acreage				
					Return	Deed	Plat	Comp.	Used
		15	64 1/2						

Subdivision	Block	Lot	Plat	Bk.	Page
EAGLE WATCH SECT. L UNIT III		44	43		15

Brief Legal Description \* Deed 1590/070 mentions this lot, but according to prior deeds & st. address, lot 44 would be correct in my opinion, etc.




Property Acquired From:	MAP BLOCK PAR SUB
AGCT No. XXXXXXXX 1611 GREENVIEW COURT	532
NEW: 1504D	Photo Call No
	149

15-16B		532
Map	Block	Parcel

Date	Grantor (From)	Grantee (To)	D.B.	Pg.	Type	W.D. Cons
12-9-92	EAGLE WATCH LTD. PARTNERSHIP	Crawford, Robert G.	1352 Inc.	20	WD	2 photos 11740

City	G.M.D.	L.D.	L.L.	Dimensions	Acreage				
					Return	Deed	Plat	Comp.	Used
		15	646						
Subdivision					Block	Lot	Plat	Bk.	Page
EAGLE WATCH SECT. L UNIT III						45	43		15
Brief Legal Description									



Property Acquired From:	MAP BLOCK	PAR SUB
XXXXXXXX 1610 GREENVIEW COURT NEW: 1504D	OLD: 1516B	533
		Photo Call No
		150


15-16B		533
Map	Block	Parcel

Date	Grantor (From)	Grantee (To)	D.B.	Pg.	Type	W.D. Cons
10/6/92	EAGLE WATCH LTD. PARTNERSHIP	Daws, Kenna J. Inc.	1322	288	WD	59' 10"
11/18/93	Daws, Kenna J. Inc.	Kenneth P. Lamorta, Carla T. +	1405 1590	001 070	WD RE-REC.	

City	G.M.D.	L.D.	L.L.	Dimensions	Acreage				
					Return	Deed	Plat	Comp.	Used
		15	1646						

Subdivision	Block	Lot	Plat	Bk.	Page
EAGLE WATCH SECT. L UNIT III		46		43	15


Brief Legal Description  
 \*Re-Recorded deed 1540/070 references Lot 44 but believe it should be Lot 46 because of part of deeds 1322/288 & 1330/199



Property Acquired From:	MAP BLOCK OLD: 1516B	PAR SUB 534	
<del>XXXXXXXX</del> 1608 GREENVIEW COURT NEW: 1504D		Photo 151	Call No

15-16B		534
Map	Block	Parcel


Date	Grantor (From)	Grantee (To)	D.B.	Pg.	Type	W. D. Cons
9/30/92	EAGLE WATCH LTD. PARTNERSHIP	McKenzie Leroy Adams, Inc.	1299	184	WD	4 lots 187.30
City	G.M.D.	L.D.	L.L.	Dimensions	Acreage	
		15	646		Return	Deed
					Plat	Comp.
					Used	
Subdivision				Block	Lot	Plat Bk. Page
EAGLE WATCH SECT. L UNIT III					47	43 15
Brief Legal Description						



Property Acquired From:	MAP OLD: .15168	BLOCK 535	PAR 535	SUB	1516B Map	Block	535 Parcel
<del>XXXXXX</del> 1606 GREENVIEW COURT NEW: +1504D			Photo 152	Call No			

Date	Grantor (From)	Grantee (To)	D.B.	Pg.	Type	W.D. Cons
10-16-92	EAGLE WATCH LTD. PARTNERSHIP	Stephens, J.W. Builder, Inc.	1311	237	WD	4370

City	G.M.D.	L.D.	L.L.	Dimensions	Acreage				
					Return	Deed	Plat	Comp.	Used
		15	646						
Subdivision					Block	Lot	Plat	Bk.	Page
EAGLE WATCH SECT. L UNIT III						48	43		15
Brief Legal Description									




Property  
Acquired From:

MAP BLOCK PAR SUB  
 OLD: 1516B . . . 536  
 NEW: 1504D . . . 153

1516B		536
Map	Block	Parcel


~~ACCT XXXX~~ 1604 GRE

Date	Grantor (From)	Grantee (To)	D.B.	Pg.	Type	W.D.	Cons		
9/30/92	EAGLE WATCH LTD. PARTNERSHIP	<i>McKenzie-Perry Homes Inc.</i>	1299	184	WD	4	187.30		
12/31/92	<i>McKENZIE-PERRY HOMES INC</i>	KLEE, MARK & JAMIE L.	1376	105	WD	173	90		
City	G.M.D.	L.D.	L.L.	Dimensions		Acreage			
		15	646			Return	Deed		
						Plat	Comp.		
						Used			
Subdivision					Block	Lot	Plat	Bk.	Page
EAGLE WATCH SECT. L UNIT III						49	43		15
Brief Legal Description									



Property Acquired From:	MAP BLOCK PAR SUB		
<del>XXXXXX</del> 1602 GREENVIEW COURT	OLD: 1516B	537	
	NEW: 1504D	Photo 154	Call No
		15-16B	537
		Map	Block Parcel

Date	Grantor (From)	Grantee (To)	D.B.	Pg.	Type	W.D. Cons			
12-7-92	EAGLE WATCH LTD. PARTNERSHIP	UDC Homes of Georgia, Inc	1351	44	WD	2100 67 <sup>00</sup>			
City	G.M.D.	L.D.	L.L.	Dimensions	Acreage				
		15	646		Return	Deed	Plat	Comp.	Used
Subdivision					Block	Lot	Plat Bk.	Page	
EAGLE WATCH SECT. L UNIT III						52	43	15	
Brief Legal Description									



Property Acquired From:	MAP OLD: 1516B	BLOCK	PAR 538	SUB
Acct. No. <del>XXXXXX</del> 3248 EAGLE WATCH DRIVE	NEW: 1504D	Photo 155	Call No	


1516B		538
Map	Block	Parcel

Date	Grantor (From)	Grantee (To)	D.B.	Pg.	Type	W.D. Cons
	EAGLE WATCH LTD. PARTNERSHIP					

City	G.M.D.	L.D.	L.L.	Dimensions	Acreage				
		15	646 651		Return	Deed	Plat	Comp.	Used

Subdivision	Block	Lot	Plat Bk.	Page
EAGLE WATCH SECT. L UNIT III		53	43	15

Brief Legal Description



Property Acquired From:	MAP BLOCK PAR SUB OLD: 1516B 539	15-16B	539
<del>XXXXXXXX</del> 3246 EAGLE WATCH DRIVE	Photo Call No 156	Map	Block Parcel
	NEW: 1504D		

Date	Grantor (From)	Grantee (To)	D.B.	Pg.	Type	W.D. Cons
	EAGLE WATCH LTD. PARTNERSHIP					

City	G.M.D.	L.D.	L.L.	Dimensions	Acreage				
					Return	Deed	Plat	Comp.	Used
		15	646						
Subdivision					Block	Lot	Plat Bk.	Page	
EAGLE WATCH SECT. L UNIT III						54	43	15	
Brief Legal Description									




Property Acquired From:	MAP BLOCK
OLD: 1516B	
ASSET NO. X 3244 EAGLE WATCH DRIVE	NEW: 1504D

PAR SUB	
540	
Photo	Call No
157	

1516B		540
Map	Block	Parcel

Date	Grantor (From)	Grantee (To)	D.B.	Pg.	Type	W.D. Cons
10-27-92	EAGLE WATCH LTD. PARTNERSHIP	Dailvie Construction Company, Inc.	1330	49	WD	2990

City	G.M.D.	L.D.	L.L.	Dimensions	Acreage				
					Return	Deed	Plat	Comp.	Used
		15	646						
Subdivision					Block	Lot	Plat Bk.	Page	
EAGLE WATCH SECT. L UNIT III						55	43	15	
Brief Legal Description									




Property Acquired From:	MAP: 1516B	BLOCK: 541	PAR: 541	SUB: 541
ASST. XXXX 3242 EAGLE WATCH PARTNERSHIP	NEW: 1504D	Photo: 158	Call No:	

1516B		541
Map	Block	Parcel

Date	Grantor (From)	Grantee (To)	D.B.	Pg.	Type	W.D. Cons
12-1-92	EAGLE WATCH LTD. PARTNERSHIP	LOREN CONST. Co. INC.	1364	202	WD	108 <sup>10</sup>


City	G.M.D.	L.D.	L.L.	Dimensions	Acreage				
					Return	Deed	Plat	Comp.	Used
		15	646						
Subdivision					Block	Lot	Plat	Bk.	Page
EAGLE WATCH SECT. L UNIT III						56	43		15
Brief Legal Description									



Property Acquired From:	MAP BLOCK PAR SUB OLD: 1516B 542	1516B	542
<del>XXXXXX</del> 3240 EAGLE WATCH DRIVE NEW: 1504D	Photo Call No 159	Map	Block Parcel 542


Date	Grantor (From)	Grantee (To)	D.B.	Pg.	Type	W.D. Cons
12/1/92	EAGLE WATCH LTD. PARTNERSHIP	LOREN CONST. Co., Inc.	1364	202	WD	360 <sup>10</sup> 108-

City	G.M.D.	L.D.	L.L.	Dimensions	Acreage				
					Return	Deed	Plat	Comp.	Used
		15	646						
Subdivision					Block	Lot	Plat Bk.	Page	
EAGLE WATCH SECT. L UNIT III						57	43	15	
Brief Legal Description									



Property Acquired From:	MAP BLOCK PAR SUB OLD: 1516B 543	15-16B		543
<del>XXXXXXX</del> 3238 EAGLE WATCH DRIVE OR 601 ASH	NEW: 1504D	Photo 160	Call No	Map Block Parcel


Date	Grantor (From)	Grantee (To)	D.B.	Pg.	Type	W.D. Cons					
12-1-92	EAGLE WATCH LTD. PARTNERSHIP	Loren Construction Co. <i>Kimberly A.</i>	1344	289	WD	312.50 104.30					
11/29/93	Loren Const Co, INC	White, Craig A. &	15102	215	WD	189.50					
City		G.M.D.	L.D.	L.L.	Dimensions		Acreage				
							Return	Deed	Plat	Comp.	Used
			15	1046							
Subdivision						Block	Lot	Plat Bk.	Page		
EAGLE WATCH SECT. L UNIT III							58	43	15		
Brief Legal Description											



Property Acquired From:	MAP BLOCK OLD: 1516B	PAR SUB 544		
<del>Acct No</del> 603 ASHWOOD COURT NEW: 1504D		Photo 161	Call No	
		1516B Map	Block	544 Parcel

Date	Grantor (From)	Grantee (To)	D.B.	Pg.	Type	W.D. Cons
10/26/92	EAGLE WATCH LTD. PARTNERSHIP	McKenzie-Perry Homes, Inc.	1316	297	WD	5128 1/14/80

City	G.M.D.	L.D.	L.L.	Dimensions	Acreage				
					Return	Deed	Plat	Comp.	Used
		15	1646						
Subdivision					Block	Lot	Plat Bk.	Page	
EAGLE WATCH SECT. L UNIT III						59	43	15	
Brief Legal Description									




Property	MAP	BLOCK	PAR	SUB
Acquired From:	OLD: 1516B		545	
Acct. No. XXXXXXXX	605 ASHWOOD NEW	1504D	162	Call No

15-16B		545
Map	Block	Parcel

Date	Grantor (From)	Grantee (To)	D.B.	Pg.	Type	W.D.Cons
	EAGLE WATCH LTD. PARTNERSHIP					

City	G.M.D.	L.D.	L.L.	Dimensions	Acreage				
		15	646		Return	Deed	Plat	Comp.	Used
Subdivision					Block	Lot	Plat Bk.	Page	
EAGLE WATCH SECT. L UNIT III						60	43	15	
Brief Legal Description									




Property Acquired From:	MAP BLOCK PAR SUB OLD: 1516B 546
<del>XXXXXX</del> 607 ASHWOOD NEW 1504D	Photo Call No 163

15-110B		546
Map	Block	Parcel

Date	Grantor (From)	Grantee (To)	D.B.	Pg.	Type	W.D. Cons
12-22-92	EAGLE WATCH LTD. PARTNERSHIP	Jennings Construction, Inc	1362	283	WD	63 <sup>20</sup>

City	G.M.D.	L.D.	L.L.	Dimensions	Acreage				
		15	646		Return	Deed	Plat	Comp.	Used
Subdivision					Block	Lot	Plat Bk.	Page	
EAGLE WATCH SECT. L UNIT III						61	43	15	
Brief Legal Description									




Property Acquired From: **MAP BLOCK**  
 OLD: 1516B  
 Acct. No. ~~XXXXXXXX~~ 609 ASHLEY COURT NEW: 1504D

PAR SUB  
 547  
 Photo 164 Call No

15-16B  
 Map Block Parcel  
 547

Date	Grantor (From)	Grantee (To)	D.B.	Pg.	Type	W.D. Cons
	EAGLE WATCH LTD. PARTNERSHIP					

City	G.M.D.	L.D.	L.L.	Dimensions	Acreage				
			645		Return	Deed	Plat	Comp.	Used
		15	646						
Subdivision					Block	Lot	Plat Bk.	Page	
EAGLE WATCH SECT. L UNIT III						62	43	15	
Brief Legal Description									




Property Acquired From:	MAP BLOCK OLD: 1516B	PAR SUB 548	
<del>Acct. No.</del> 611 ASHWOOD COURT	NEW: 1504D	Photo 165	Call No

15-16B		548
Map	Block	Parcel

Date	Grantor (From)	Grantee (To)	D.B.	Pg.	Type	W.D. Cons
12/29/92	EAGLE WATCH LTD. PARTNERSHIP	DAWS, Kenna J. INC.	1379	40	WD	105 <sup>40</sup>


City	G.M.D.	L.D.	L.L.	Dimensions	Acreage				
			645		Return	Deed	Plat	Comp.	Used
		15	646						
Subdivision					Block	Lot	Plat Bk.	Page	
EAGLE WATCH SECT. L UNIT III						63	43	15	
Brief Legal Description									



Property Acquired From:	MAP OLD: 1516B	BLOCK	PAR 549	SUB
Acct. No. XXXXXXX 613 ASH	NEW: 1504D		photo 166	Call No.

1516B		549
Map	Block	Parcel


Date	Grantor (From)	Grantee (To)	D.B.	Pg.	Type	W.D.Cons
	EAGLE WATCH LTD. PARTNERSHIP					
City	G.M.D.	L.D.	L.L.	Dimensions	Acreage	
		15	645		Return	Deed
					Plat	Comp.
					Used	
Subdivision				Block	Lot	Plat Bk.
EAGLE WATCH SECT. L UNIT III					64	43
Brief Legal Description						15



Property Acquired From:	MAP BLOCK PAR SUB HOLD: 1516B 550	15-16B		550
<del>XXXXXX</del> 615 ASHWOOD COURT	Photo 167	Map	Block	Parcel
NEW: 1504D	Call No			

Date	Grantor (From)	Grantee (To)	D.B.	Pg.	Type	W.D.Cons
	EAGLE WATCH LTD. PARTNERSHIP					

City	G.M.D.	L.D.	L.L.	Dimensions	Acreage				
		15	645		Return	Deed	Plat	Comp.	Used
Subdivision					Block	Lot	Plat Bk.	Page	
EAGLE WATCH SECT. L UNIT III						65	43	15	
Brief Legal Description									




Property Acquired From: ~~XXXXXXX~~ 617 ASHWOOD COURT  
 MAP BLOCK OLD: 1516B NEW: 1504D

PAR SUB 551  
 Photo 168 Call No

15-16B Map		551 Block	Parcel
---------------	--	--------------	--------

Date	Grantor (From)	Grantee (To)	D.B.	Pg.	Type	W.D. Cons							
12-9-92	EAGLE WATCH LTD. PARTNERSHIP	Crawford, Robert G., Inc.	1352	20	WD	2 lots 117.42							
City			G.M.D. L.D.		L.L.		Dimensions		Acreage				
				15		645			Return	Deed	Plat	Comp.	Used
Subdivision									Block	Lot	Plat	Bk.	Page
EAGLE WATCH SECT. L UNIT III										66		43	15
Brief Legal Description													




Property Acquired From:	MAP BLOCK PAR SUB		
OLD: 1516B	552		
Acct. No. <del>XXXXXXX</del> 619 ASHWOOD COURT	Photo 169	Call No.	
NEW: 1504D			

15-116B		552
Map	Block	Parcel

Date	Grantor (From)	Grantee (To)	D.B.	Pg.	Type	W.D. Cons
11-16-92	EAGLE WATCH LTD. PARTNERSHIP	<i>Dgilvie Construction Company Inc</i>	1336	231	WO	54, 20

City	G.M.D.	L.D.	L.L.	Dimensions	Acreage				
					Return	Deed	Plat	Comp.	Used
		15	645						
Subdivision					Block	Lot	Plat Bk.	Page	
EAGLE WATCH SECT. L UNIT III						67	43	15	
Brief Legal Description									




Property Acquired From:	MAP BLOCK
<del>XXXXXX</del> 616 ASHWOOD COURT	OLD: 1516B
	NEW: 1504D

PAR SUB	553
Photo	Call No
170	

15-16B		553
Map	Block	Parcel

Date	Grantor (From)	Grantee (To)	D.B.	Pg.	Type	W.D. Cons
12-10-92	EAGLE WATCH LTD. PARTNERSHIP	McKenzie - Perry Homes, Inc.	1355	202	WD	2 lots 74 70


City	G.M.D.	L.D.	L.L.	Dimensions	Acreage				
					Return	Deed	Plat	Comp.	Used
		15	645						
Subdivision					Block	Lot	Plat Bk.	Page	
EAGLE WATCH SECT. L UNIT III						68	43	15	
Brief Legal Description									



Property Acquired From:	MAP BLOCK OLD: 1516B	PAR SUB 554		
Acct. No. 614 AS	WOOD COURT NEW: 1504D	Photo 171	Call No	
		15-16B		554
		Map	Block	Parcel

Date	Grantor (From)	Grantee (To)	D.B.	Pg.	Type	W.D. Cons
9/30/92	EAGLE WATCH LTD. PARTNERSHIP	McKenzie-Lerry Home, Inc.	1299	184	WO	4th 18730


City	G.M.D.	L.D.	L.L.	Dimensions	Acreage				
					Return	Deed	Plat	Comp.	Used
		15	145						
Subdivision					Block	Lot	Plat	Bk.	Page
EAGLE WATCH SECT. L UNIT III						69	43		15
Brief Legal Description									



Property Acquired From:	MAP: BLOCK	PAR: SUB			
Acct. No. XXXXXXXX 612 ASHWOOD COURT	OLD: 1516B	555	15-11aB		555
NEW: 1504D	Photo	Call No	Map	Block	Parcel
	172				

Date	Grantor (From)	Grantee (To)	D.B.	Pg.	Type	W.D. Cons
12/1/92	EAGLE WATCH LTD. PARTNERSHIP	KOREN CONST. Co., INC.	1364	202	WD	315 108

City	G.M.D.	L.D.	L.L.	Dimensions	Acreage				
					Return	Deed	Plat	Comp.	Used
		15	645						
Subdivision					Block	Lot	Plat Bk.	Page	
EAGLE WATCH SECT. L UNIT III						70	43	15	
Brief Legal Description									




Property Acquired From:	MAP BLOCK PAR SUB
OLD: 1516B	556
XXXXXXX 610 ASHWOOD COURT NEW: 1504D	photo Call No 173

15-16B		556
Map	Block	Parcel

Date	Grantor (From)	Grantee (To)	D.B.	Pg.	Type	W.D. Cons
10-5-92	EAGLE WATCH LTD. PARTNERSHIP	Mckenzie-Perry Homes <sup>INC</sup>	1301	210	ND	314 <sup>30</sup> 100 <sup>30</sup>

City	G.M.D.	L.D.	L.L.	Dimensions	Acreage				
		15	645		Return	Deed	Plat	Comp.	Used
Subdivision					Block	Lot	Plat Bk.	Page	
EAGLE WATCH SECT. L UNIT III						71	43	15	
Brief Legal Description									



Property Acquired From:	MAP: 1516B	BLOCK: 557	PAR: 557	SUB:
<del>Acct No</del> 602 ASHW	NEW: 1504D	Photo: 174	Call No:	


15-16B		557
Map	Block	Parcel

Date	Grantor (From)	Grantee (To)	D.B.	Pg.	Type	W.D. Cons
9-17-92	EAGLE WATCH LTD. PARTNERSHIP	Traveler Builders, Inc	1290	133	WD	4580

City	G.M.D.	L.D.	L.L.	Dimensions	Acreage				
		15	645 646		Return	Deed	Plat	Comp.	Used


Subdivision	Block	Lot	Plat Bk.	Page
EAGLE WATCH SECT. L UNIT III		72	43	15

Brief Legal Description



Property Acquired From:	MAP BLOCK PAR SUB OLD: 15168 558	15-16B		558
<del>XXXXXXX</del> 600 ASHWOOD CO. RT. NEW 1504D	Photo 175	Map	Block	Parcel
OR 3236 EAGLE WATCH DRIVE				


Date	Grantor (From)	Grantee (To)	D.B.	Pg.	Type	W.D. Cons.			
10-30-93	EAGLE WATCH LTD. PARTNERSHIP	<i>Dalvie Construction Company, Inc.</i>	1320	149	WD	3370			
City	G.M.D.	L.D.	L.L.	Dimensions	Acreage				
			645		Return	Deed	Plat	Comp.	Used
		15	646						
Subdivision					Block	Lot	Plat	Bk.	Page
EAGLE WATCH SECT. L UNIT III						73	43		15
Brief Legal Description									



Property Acquired From:	MAP BLOCK PAR SUB OLD: 1516B 559	15-16B		559
Acct. No. XXXXXXXX 3234 EAGLE WATCH DRIVE NEW: 1504D	Tracto 176	Map	Block	Parcel

Date	Grantor (From)	Grantee (To)	D.B.	Pg.	Type	W.D.Cons
	EAGLE WATCH LTD. PARTNERSHIP					


City	G.M.D.	L.D.	L.L.	Dimensions	Acreage				
					Return	Deed	Plat	Comp.	Used
		15	645						
Subdivision					Block	Lot	Plat Bk.	Page	
EAGLE WATCH SECT. L UNIT III						74	43	15	
Brief Legal Description									



Property Acquired From:	MAP BLOCK PAR SUB OLD: 1516B .560	1516B	560
Asst. No. XXXXXX 3235 EAGLE NEWSE 1504 DE	Photo 177	Map	Block Parcel

Date	Grantor (From)	Grantee (To)	D.B.	Pg.	Type	W.D. Cons
<i>11/19/92</i>	EAGLE WATCH LTD. PARTNERSHIP	<i>McKenzie-Lewis</i>	<i>1299</i>	<i>184</i>	<i>JUD</i>	<i>4 hats</i>
<i>11/19/92</i>	, ,	, ,	<i>1364</i>	<i>204</i>	<i>WD</i> <i>Corre</i>	<i>18739</i> <i>-0-</i>

City	G.M.D.	L.D.	L.L.	Dimensions	Acreage				
					Return	Deed	Plat	Comp.	Used
		<i>15</i>	<i>645</i>						
Subdivision					Block	Lot	Plat Bk.	Page	
EAGLE WATCH SECT. L UNIT III						<i>1169</i>	<i>43</i>	<i>15</i>	
Brief Legal Description					<i>REVISION</i>		<i>43</i>	<i>202</i>	



Property Acquired From:	MAP OLD: 1516B	BLOCK	PAR 561	SUB
<del>XXXXXXX</del> 3237 EAGLE WATCH DRIVE	NEW: 15040		Photo 178	Call No


15-16B		561
Map	Block	Parcel

Date	Grantor (From)	Grantee (To)	D.B.	Pg.	Type	W.D. Cons
11-3-92	EAGLE WATCH LTD. PARTNERSHIP	Clamon Associates, Inc.	1332	223	WD	6420

City	G.M.D.	L.D.	L.L.	Dimensions	Acreage				
					Return	Deed	Plat	Comp.	Used
		15	645 646						

Subdivision	Block	Lot	Plat Bk.	Page
EAGLE WATCH SECT. L UNIT III		170	43	15

Brief Legal Description




Property Acquired From:	MAP OLD: 1516B	BLOCK	PAR 562	SUB
ASCD No. XXXXXX 3239 EAGLE WATCH PARTNERSHIP	NEW: 1504D	YE	Photo -179	Call No

15-16B		562
Map	Block	Parcel

Date	Grantor (From)	Grantee (To)	D.B.	Pg.	Type	W.D. Cons
	EAGLE WATCH LTD. PARTNERSHIP					


City	G.M.D.	L.D.	L.L.	Dimensions	Acreage				
			645		Return	Deed	Plat	Comp.	Used
		15	646						
Subdivision					Block	Lot	Plat Bk.	Page	
EAGLE WATCH SECT. L UNIT III						171	43	15	
Brief Legal Description									



Property Acquired From:	MAP BLOCK PAR SUB OLD: 1516B 563
<del>XXXXXXX</del> 3241 EAGLE NEW: L-1504D	Photo Call No 180

15-16B		563
Map	Block	Parcel

Date	Grantor (From)	Grantee (To)	D.B.	Pg.	Type	W.D.Cons
	EAGLE WATCH LTD. PARTNERSHIP					
City	G.M.D.	L.D.	L.L.	Dimensions	Acreage	
		15	645 646		Return	Deed Plat Comp. Used
Subdivision				Block	Lot	Plat Bk. Page
EAGLE WATCH SECT. L UNIT III					172	43 15
Brief Legal Description						




Property Acquired From: **MAP BLOCK**  
 OLD: 1516B  
 XXXXXX 3243 EAGLE WATCH DRIVE  
 NEW: 1504D

PAR SUB  
 564  
 Photo Call No  
 181


1516B  
 Map Block Parcel  
 564

Date	Grantor (From)	Grantee (To)	D.B.	Pg.	Type	W.D.Cons
	EAGLE WATCH LTD. PARTNERSHIP					

City	G.M.D.	L.D.	L.L.	Dimensions	Acreage				
					Return	Deed	Plat	Comp.	Used
		15	646						
Subdivision					Block	Lot	Plat Bk.	Page	
EAGLE WATCH SECT. L UNIT III						173	43	15	
Brief Legal Description									








Property Acquired From:	MAP BLOCK PAR SUB		
OLD: 1516B	566		
XXXXXXXX 3247 EAGLE WATCH DRIVE	Photo	Call No	
NEW: 1504D	183		

15-16B		566
Map	Block	Parcel

Date	Grantor (From)	Grantee (To)	D.B.	Pg.	Type	W.D.Cons
	EAGLE WATCH LTD. PARTNERSHIP					

City	G.M.D.	L.D.	L.L.	Dimensions	Acreage				
		15	646 651		Return	Deed	Plat	Comp.	Used
Subdivision					Block	Lot	Plat Bk.	Page	
EAGLE WATCH SECT. L UNIT III						175	43	15	
Brief Legal Description									




Property Acquired From:	MAP: BLOCK PAR SUB OLD: 1516B 567	15-16B		567
<del>XXXXXX</del> 3249 EAGLE WATCH DRIVE	Photo Call No 184	Map	Block	Parcel
	NEW: 1504D			

Date	Grantor (From)	Grantee (To)	D.B.	Pg.	Type	W.D.Cons
	EAGLE WATCH LTD. PARTNERSHIP					

City	G.M.D.	L.D.	L.L.	Dimensions	Acreage				
		15	651		Return	Deed	Plat	Comp.	Used

Subdivision	Block	Lot	Plat Bk.	Page
EAGLE WATCH SECT. L UNIT III		176	43	15


Brief Legal Description



Property Acquired From:	MAP OLD: 1516B	BLOCK	PAR 583	SUB	15-16B	583	
Acct. No.	NEW: 1504D		Photo	Call No			Map

Date	Grantor (From)	Grantee (To)	D.B.	Pg.	Type	W.D.Cons
	EAGLE WATCH PTNRS.					


City	G.M.D.	L.D.	L.L.	Dimensions	Acreage				
		15	645		Return	Deed	Plat	Comp.	Used
							57		
Subdivision					Block	Lot	Plat Bk.	Page	
EAGLE WATCH SECT. 2 UNIT IV						75	45	134	
Brief Legal Description									



Property Acquired From:	MAP OLD: 1516B	BLOCK	PAR 584	SUB	15-16B Map	Block	584 Parcel
Acct. No.	NEW: 1504D		Photo 186	Call No			

Date	Grantor (From)	Grantee (To)	D.B.	Pg.	Type	W.D.Cons
	EAGLE WATCH PARS.					


City	G.M.D.	L.D.	L.L.	Dimensions	Acreage			
		15	645		Return	Deed	Plat Comp.	Used
							154	
Subdivision					Block	Lot	Plat Bk.	Page
EAGLE WATCH SECT. 6 UNIT IV						76	45	134
Brief Legal Description								



Property Acquired From:	MAP	BLOCK	PAR	SUB	15-16B	585	
Acct. No.	OLD: 1516B		585				
	NEW: 1504D		Photo	Call No	Map	Block	Parcel
			187				

Date	Grantor (From)	Grantee (To)	D.B.	Pg.	Type	W.D. Cons
	EAGLE WATCH PTNRS.					


City	G.M.D.	L.D.	L.L.	Dimensions	Acreage				
		15	645		Return	Deed	Plat	Comp.	Used
							137		
Subdivision					Block	Lot	Plat Bk.	Page	
EAGLE WATCH SECT. L. UNIT IV						77	45	134	
Brief Legal Description									



Property Acquired From:	MAP BLOCK PAR SUB OLD: 1516B 586	15-16 B	586
Acct. No.	NEW: 1504D	Map	Block
			Parcel
			586
			188
			Call No

Date	Grantor (From)	Grantee (To)	D.B.	Pg.	Type	W.D.Cons
	EAGLE WATCH PTNRS.					


City	G.M.D.	L.D.	L.L.	Dimensions	Acreage				
		15	645		Return	Deed	Plat	Comp.	Used
							136		
Subdivision					Block	Lot	Plat Bk.	Page	
EAGLE WATCH SECT. 2 UNIT III						78	45	134	
Brief Legal Description									



Property Acquired From:	MAP BLOCK PAR SUB OLD: .1516B 587	15-16B		587
Acct. No.	NEW: -1504D	Map	Block	Parcel
		Photo 189	Call No	

Date	Grantor (From)	Grantee (To)	D.B.	Pg.	Type	W.D.Cons
	EAGLE WATCH PARTS					

City	G.M.D.	L.D.	L.L.	Dimensions	Acreage				
		15	645		Return	Deed	Plat	Comp.	Used
							132		
Subdivision					Block	Lot	Plat Bk.	Page	
EAGLE WATCH SECT. 2 UNIT III						79	45	134	
Brief Legal Description									




Property  
Acquired From:  
Acct. No.

MAP	BLOCK	PAR	SUB
OLD: 1516B		588	
NEW: 1504D		Photo	Call No
		190	

1516B		588
Map	Block	Parcel

Date	Grantor (From)	Grantee (To)	D.B.	Pg.	Type	W.D.Cons
	EAGLE WATCH PURS.					


City	G.M.D.	L.D.	L.L.	Dimensions	Acreage				
		15	1645		Return	Deed	Plat	Comp.	Used
							35		
Subdivision					Block	Lot	Plat Bk.	Page	
EAGLE WATCH SECT. 2 UNIT IV						99	45	134	
Brief Legal Description									



Property Acquired From:	MAP BLOCK PAR SUB OLD: 1516B 589	1516B	589
Acct. No.	NEW: 1504D	Map	Block Parcel

Date	Grantor (From)	Grantee (To)	D.B.	Pg.	Type	W.D. Cons
	EAGLE WATCH PTNRS.					

City	G.M.D.	L.D.	L.L.	Dimensions	Acreage				
		15	645		Return	Deed	Plat	Comp.	Used
Subdivision					Block	Lot	Plat Bk.	Page	
EAGLE WATCH SECT. 2 UNIT IV						100	45	134	
Brief Legal Description									




Property Acquired From:	MAP	BLOCK	PAR	SUB
Acct. No.	OLD: 1516B	NEW: 1504D	590	192
			Photo	Call No

1516B		590
Map	Block	Parcel

Date	Grantor (From)	Grantee (To)	D.B.	Pg.	Type	W.D.Cons
	EAGLE WATCH PARS.					


City	G.M.D.	L.D.	L.L.	Dimensions	Acreage			
Subdivision					Block	Lot	Plat Bk.	Page
		15	645				33	
EAGLE WATCH SECT. 2 UNIT IV						101	45	134
Brief Legal Description								



Property Acquired From:	MAP BLOCK PAR SUB OLD: 1516B 591	1516B	591
Acct. No.	NEW: 1504D	Map	Block Parcel
			591
			193
			193

Date	Grantor (From)	Grantee (To)	D.B.	Pg.	Type	W.D.Cons
	EAGLE WATCH PTNRS.					

City	G.M.D.	L.D.	L.L.	Dimensions	Acreage				
		15	645		Return	Deed	Plat	Comp.	Used
							31		
Subdivision					Block	Lot	Plat Bk.	Page	
EAGLE WATCH SECT. 2 UNIT IV						102	45	134	
Brief Legal Description									




Property Acquired From:	MAP OLD: 1516B	BLOCK	PAR 592	SUB
Acct. No.	NEW: 1504D	Photo 194	Call No	

15-16B		592
Map	Block	Parcel

Date	Grantor (From)	Grantee (To)	D.B.	Pg.	Type	W.D.Cons
	EAGLE WATCH TRRS.					

City	G.M.D.	L.D.	L.L.	Dimensions	Acreage				
		15	1645		Return	Deed	Plat	Comp.	Used
							132		
Subdivision					Block	Lot	Plat Bk.	Page	
EAGLE WATCH SECT. 2 UNIT IV						103	45	134	
Brief Legal Description									






No.	Name	Age
1	John Smith	25
2	Mary Jones	30
3	James Brown	18
4	Sarah White	22
5	Robert Black	35
6	Elizabeth Green	28
7	William Grey	40
8	Ann King	15
9	Thomas Lee	20
10	Jane Scott	27
11	George Adams	32
12	Charlotte Baker	19
13	Henry Clark	24
14	Margaret Evans	31
15	Richard Hall	17
16	Elizabeth King	23
17	Samuel King	38
18	Ann King	16
19	Thomas King	21
20	Jane King	26
21	George King	33
22	Charlotte King	18
23	Henry King	25
24	Margaret King	30
25	Richard King	15
26	Elizabeth King	22
27	Samuel King	35
28	Ann King	18
29	Thomas King	24
30	Jane King	29
31	George King	36
32	Charlotte King	19
33	Henry King	26
34	Margaret King	31
35	Richard King	16
36	Elizabeth King	23
37	Samuel King	37
38	Ann King	17
39	Thomas King	25
40	Jane King	30
41	George King	37
42	Charlotte King	20
43	Henry King	27
44	Margaret King	32
45	Richard King	17
46	Elizabeth King	24
47	Samuel King	39
48	Ann King	18
49	Thomas King	26
50	Jane King	31
51	George King	38
52	Charlotte King	21
53	Henry King	28
54	Margaret King	33
55	Richard King	18
56	Elizabeth King	25
57	Samuel King	40
58	Ann King	19
59	Thomas King	27
60	Jane King	32
61	George King	39
62	Charlotte King	22
63	Henry King	29
64	Margaret King	34
65	Richard King	19
66	Elizabeth King	26
67	Samuel King	41
68	Ann King	20
69	Thomas King	28
70	Jane King	33
71	George King	40
72	Charlotte King	23
73	Henry King	30
74	Margaret King	35
75	Richard King	20
76	Elizabeth King	27
77	Samuel King	42
78	Ann King	21
79	Thomas King	29
80	Jane King	34
81	George King	41
82	Charlotte King	24
83	Henry King	31
84	Margaret King	36
85	Richard King	21
86	Elizabeth King	28
87	Samuel King	43
88	Ann King	22
89	Thomas King	30
90	Jane King	35
91	George King	42
92	Charlotte King	25
93	Henry King	32
94	Margaret King	37
95	Richard King	22
96	Elizabeth King	29
97	Samuel King	44
98	Ann King	23
99	Thomas King	31
100	Jane King	36

Property Acquired From:	MAP OLD: 1516B	BLOCK	PAR 594	SUB	1516B		594
Acct. No.	NEW: 1504D	Photo 196	Coil No		Map	Block	Parcel

Date	Grantor (From)	Grantee (To)	D.B.	Pg.	Type	W.D. Cons
	EAGLE WATCH PTNRS.					

City	G.M.D.	L.D.	L.L.	Dimensions	Acreage				
		15	644 653		Return	Deed	Plat	Comp.	Used
Subdivision					Block	Lot	Plat Bk.	Page	
EAGLE WATCH SECT. 2 UNIT IV						154	45	134	
Brief Legal Description									




Property  
Acquired From:  
Acct. No.

MAP	BLOCK	PAR	SUB
OLD: 1516B		595	
NEW: 1504D		Photo	Call No
		197	

1516B		595
Map	Block	Parcel

Date	Grantor (From)	Grantee (To)	D.B.	Pg.	Type	W.D.Cons
	EAGLE WATCH PTNRS.					

City	G.M.D.	L.D.	L.L.	Dimensions	Acreage				
					Return	Deed	Plat	Comp.	Used
		15	644 653				.39		
Subdivision					Block	Lot	Plat Bk.	Page	
EAGLE WATCH SECT. 2 UNIT IV						155	45	134	
Brief Legal Description									



Property  
Acquired From:  
Acct. No.

MAP	BLOCK	PAR	SUB
OLD: 1516B		596	
NEW: 1504D		Photo 198	Call No

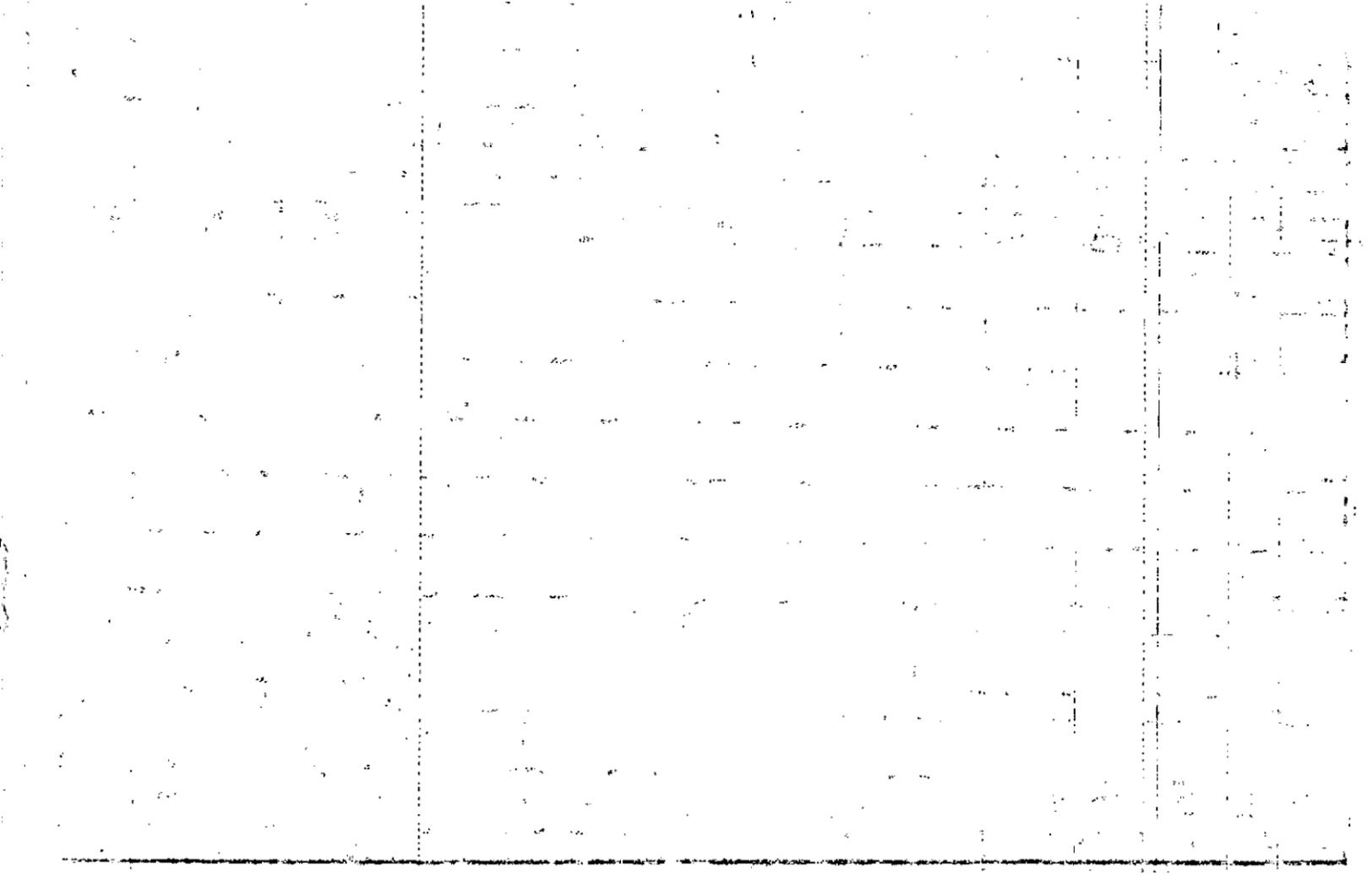
1516B		596
Map	Block	Parcel

Date	Grantor (From)	Grantee (To)	D.B.	Pg.	Type	W.D.Cons
	EAGLE WATCH PTNRS.					

City	G.M.D.	L.D.	L.L.	Dimensions	Acreage				
		15	653		Return	Deed	Plat	Comp.	Used
							.50		

Subdivision	Block	Lot	Plat Bk.	Page
EAGLE WATCH SECT. L UNIT IV		156	45	134

Brief Legal Description



Property Acquired From:	MAP BLOCK PAR SUB OLD: #1516B 597	15-16B	597
Acct. No.	NEW: 1504D	Map	Block Parcel

Date	Grantor (From)	Grantee (To)	D.B.	Pg.	Type	W.D.Cons
	EAGLE WATCH PTNRS.					

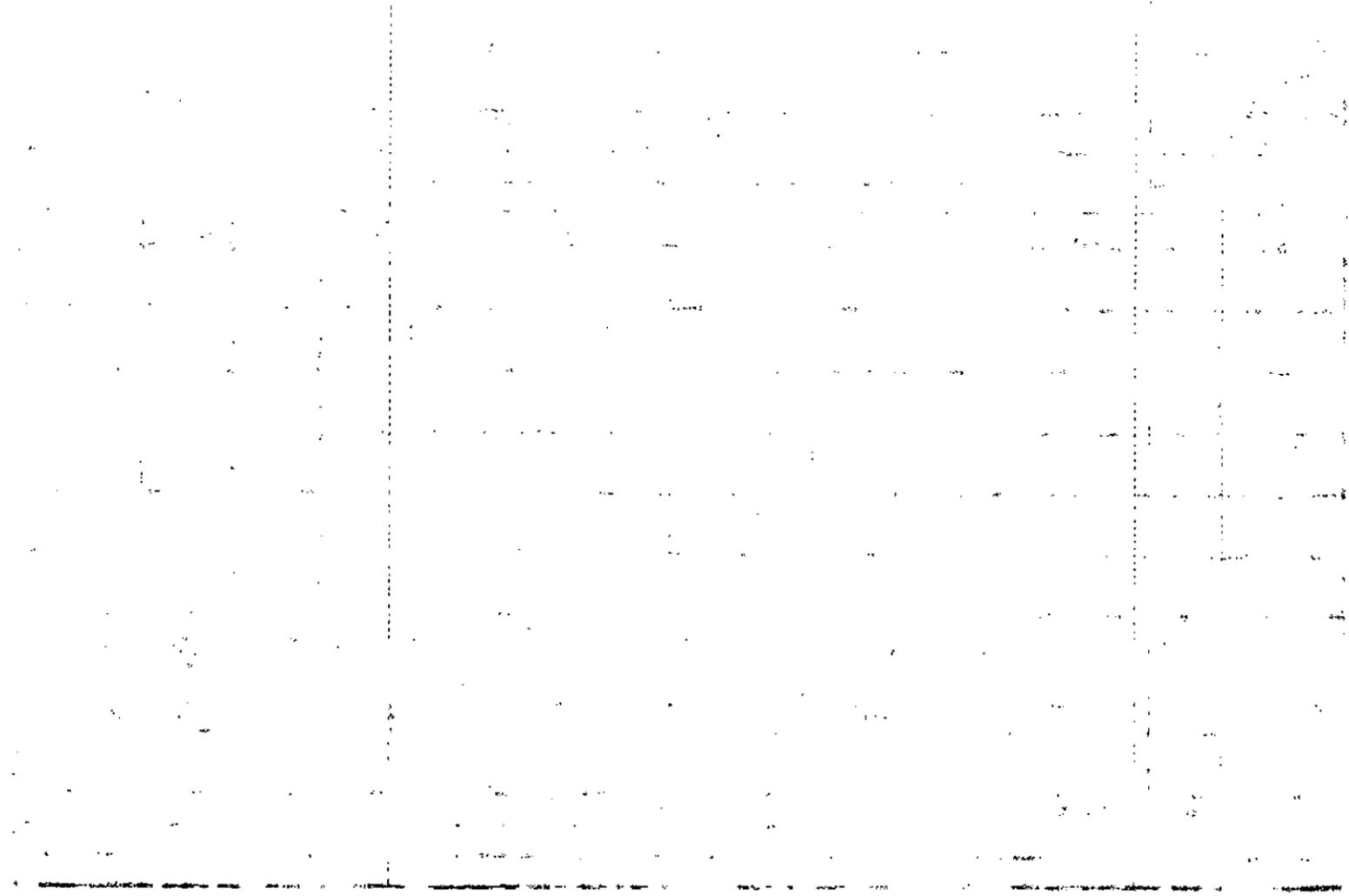
City	G.M.D.	L.D.	L.L.	Dimensions	Acreage				
		15	1053		Return	Deed	Plat	Comp.	Used
							.55		
Subdivision					Block	Lot	Plat Bk.	Page	
EAGLE WATCH SECT. 2 UNIT IV						157	45	134	
Brief Legal Description									

Date	Description	Debit	Credit
1890			
Jan 1	Balance		100.00
Jan 15	Wages	50.00	
Jan 30	Expenses	20.00	
Feb 15	Income		75.00
Feb 28	Expenses	15.00	
Mar 15	Wages	60.00	
Mar 31	Income		90.00
Apr 15	Expenses	30.00	
Apr 30	Wages	40.00	
May 15	Income		80.00
May 31	Expenses	25.00	
Jun 15	Wages	55.00	
Jun 30	Income		65.00
Jul 15	Expenses	18.00	
Jul 31	Wages	45.00	
Aug 15	Income		70.00
Aug 31	Expenses	22.00	
Sep 15	Wages	50.00	
Sep 30	Income		85.00
Oct 15	Expenses	28.00	
Oct 31	Wages	48.00	
Nov 15	Income		78.00
Nov 30	Expenses	24.00	
Dec 15	Wages	52.00	
Dec 31	Income		92.00
Total		600.00	600.00

Property Acquired From:	MAP BLOCK PAR SUB OLD: 1516B .598	1516B	598
Acct. No.	NEW: 1504D	Map	Block Parcel 598
			Photo Call No 200

Date	Grantor (From)	Grantee (To)	D.B.	Pg.	Type	W.D. Cons
	EAGLE WATCH PTNRS.					

City	G.M.D.	L.D.	L.L.	Dimensions	Acreage				
		15	653		Return	Deed	Plat	Comp.	Used
							153		
Subdivision					Block	Lot	Plat Bk.	Page	
EAGLE WATCH SECT. 2 UNIT III						158	45	134	
Brief Legal Description									



Property Acquired From:	MAP BLOCK PAR SUB		
Acct. No.	OLD: 1516B	599	
	NEW: 1504D	Photo 201	Call No

15-16B		599
Map	Block	Parcel

Date	Grantor (From)	Grantee (To)	D.B.	Pg.	Type	W.D.Cons
	EAGLE WATCH P.N.R.S.					

City	G.M.D.	L.D.	L.L.	Dimensions	Acreage				
		15	653		Return	Deed	Plat	Comp.	Used
							150		
Subdivision					Block	Lot	Plat Bk.	Page	
EAGLE WATCH SECT. L UNIT III						159	45	134	
Brief Legal Description									

No.	Name	Age
1	John Smith	25
2	Mary Jones	30
3	James Brown	18
4	Sarah White	22
5	Robert Black	35
6	Elizabeth Green	28
7	William Taylor	40
8	Ann Miller	15
9	Thomas Wilson	20
10	Jane Moore	27
11	George Hall	32
12	Charlotte King	19
13	Richard Scott	24
14	Margaret Adams	31
15	Henry Clark	17
16	Frances Lewis	23
17	Samuel Walker	38
18	Rebecca Young	26
19	Benjamin King	42
20	Anna Hill	16
21	Joseph Bell	21
22	Lucy Carter	29
23	David Evans	34
24	Elizabeth King	18
25	Samuel Green	25
26	Mary White	33
27	John Black	19
28	Sarah Brown	27
29	Robert King	36
30	Ann Miller	14
31	Thomas Wilson	22
32	Jane Moore	30
33	George Hall	28
34	Charlotte King	17
35	Richard Scott	24
36	Margaret Adams	31
37	Henry Clark	17
38	Frances Lewis	23
39	Samuel Walker	38
40	Rebecca Young	26
41	Benjamin King	42
42	Anna Hill	16
43	Joseph Bell	21
44	Lucy Carter	29
45	David Evans	34
46	Elizabeth King	18
47	Samuel Green	25
48	Mary White	33
49	John Black	19
50	Sarah Brown	27
51	Robert King	36
52	Ann Miller	14
53	Thomas Wilson	22
54	Jane Moore	30
55	George Hall	28
56	Charlotte King	17
57	Richard Scott	24
58	Margaret Adams	31
59	Henry Clark	17
60	Frances Lewis	23
61	Samuel Walker	38
62	Rebecca Young	26
63	Benjamin King	42
64	Anna Hill	16
65	Joseph Bell	21
66	Lucy Carter	29
67	David Evans	34
68	Elizabeth King	18
69	Samuel Green	25
70	Mary White	33
71	John Black	19
72	Sarah Brown	27
73	Robert King	36
74	Ann Miller	14
75	Thomas Wilson	22
76	Jane Moore	30
77	George Hall	28
78	Charlotte King	17
79	Richard Scott	24
80	Margaret Adams	31
81	Henry Clark	17
82	Frances Lewis	23
83	Samuel Walker	38
84	Rebecca Young	26
85	Benjamin King	42
86	Anna Hill	16
87	Joseph Bell	21
88	Lucy Carter	29
89	David Evans	34
90	Elizabeth King	18
91	Samuel Green	25
92	Mary White	33
93	John Black	19
94	Sarah Brown	27
95	Robert King	36
96	Ann Miller	14
97	Thomas Wilson	22
98	Jane Moore	30
99	George Hall	28
100	Charlotte King	17


Property  
Acquired From:  
Acct. No.

MAP	BLOCK	PAR	SUB
OLD: 1516B		600	
NEW: 1504D		Photo 202	Call No

1516B		600
Map	Block	Parcel

Date	Grantor (From)	Grantee (To)	D.B.	Pg.	Type	W.D.Cons
	EAGLE WATCH TRUS.					

City	G.M.D.	L.D.	L.L.	Dimensions	Acreage				
		15	653		Return	Deed	Plat	Comp.	Used
							45		
Subdivision					Block	Lot	Plat Bk.	Page	
EAGLE WATCH SECT. 1 UNIT III						1160	45	134	
Brief Legal Description									




Property  
Acquired From:  
Acct. No.

MAP	BLOCK	PAR	SUB
OLD: 1516B		601	
NEW: 1504D		Photo	Call No
		203	

1516B		601
Map	Block	Parcel

Date	Grantor (From)	Grantee (To)	D.B.	Pg.	Type	W.D.Cons
	EAGLE WATCH STRS.					


City	G.M.D.	L.D.	L.L.	Dimensions	Acreage				
		15	653		Return	Deed	Plat	Comp.	Used
Subdivision					Block	Lot	Plat Bk.	Page	
EAGLE WATCH SECT. L UNIT IV						161	45	134	
Brief Legal Description									



Property Acquired From:	MAP BLOCK PAR SUB OLD: 1516B 602	1516B		602
Acct. No.	NEW: 1504D	Map	Block	Parcel

Date	Grantor (From)	Grantee (To)	D.B.	Pg.	Type	W.D. Cons
	EAGLE WATCH PARS.					

City	G.M.D.	L.D.	L.L.	Dimensions	Acreage				
					Return	Deed	Plat	Comp.	Used
		15	1653				43		
Subdivision					Block	Lot	Plat Bk.	Page	
EAGLE WATCH SECT. L UNIT III						162	45	134	
Brief Legal Description									




Property Acquired From:	MAP BLOCK PAR SUB OLD: 1516B 603
Acct. No.	Photo Call No NEW: 1504D 205

1516B		603
Map	Block	Parcel

Date	Grantor (From)	Grantee (To)	D.B.	Pg.	Type	W.D. Cons
	EAGLE WATCH TRUS.					

City	G.M.D.	L.D.	L.L.	Dimensions	Acreage				
		15	653		Return	Deed	Plat	Comp.	Used
							42		
Subdivision					Block	Lot	Plat Bk.	Page	
EAGLE WATCH SECT. 2 UNIT IV						163	45	134	
Brief Legal Description									




Property Acquired From:	MAP	BLOCK	PAR	SUB
Acct. No.	OLD: 1516B		604	
	NEW: 1504D		Photo	Call No
			206	

1516B		604
Map	Block	Parcel

Date	Grantor (From)	Grantee (To)	D.B.	Pg.	Type	W.D. Cons
	EAGLE WATCH STNRS.					

City	G.M.D.	L.D.	L.L.	Dimensions	Acreage				
		15	653		Return	Deed	Plat	Comp.	Used
							43		
Subdivision					Block	Lot	Plat Bk.	Page	
EAGLE WATCH SECT. 2 UNIT IV						164	45	134	
Brief Legal Description									




Property  
 Acquired From:  
 Acct. No.

MAP	BLOCK	PAR	SUB
OLD: 1516B		605	
NEW: 1504D		Photo 207	Call No

15-16B		605
Map	Block	Parcel

Date	Grantor (From)	Grantee (To)	D.B.	Pg.	Type	W.D.Cons
	EAGLE WATCH PTNRS.					


City	G.M.D.	L.D.	L.L.	Dimensions	Acreage				
					Return	Deed	Plat	Comp.	Used
		15	653				.42		
Subdivision					Block	Lot	Plat	Bk.	Page
EAGLE WATCH SECT. 2 UNIT IV						1165	45		134
Brief Legal Description									



Property Acquired From:	MAP	BLOCK	PAR	SUB				
Acct. No.	OLD: 1516B		606			1516B	606	
	NEW: 1504D		Photo	Call No		Map	Block	Parcel
			208					

Date	Grantor (From)	Grantee (To)	D.B.	Pg.	Type	W.D.Cons
	EAGLE WATCH PARS.					

City	G.M.D.	L.D.	L.L.	Dimensions	Acreage				
		15	653		Return	Deed	Plat	Comp.	Used
							131		
Subdivision					Block	Lot	Plat Bk.	Page	
EAGLE WATCH SECT. 2 UNIT III						166	45	134	
Brief Legal Description									




Property Acquired From:	MAP BLOCK PAR SUB
Acct. No.	OLD: 1516B
	NEW: 1504D
	607
	Photo Call No
	209

1516B		607
Map	Block	Parcel

Date	Grantor (From)	Grantee (To)	D.B.	Pg.	Type	W.D.Cons
	EAGLE WATCH PTNRS.					


City	G.M.D.	L.D.	L.L.	Dimensions	Acreage				
		15	653 716		Return	Deed	Plat	Comp.	Used
							135		
Subdivision					Block	Lot	Plat Bk.	Page	
EAGLE WATCH SECT. L UNIT III						183	45	134	
Brief Legal Description									



Property Acquired From:	MAP BLOCK PAR SUB OLD: 1516B .608	1516B		608
Acct. No.	NEW: 1504D	Map	Block	Parcel
				1608

Date	Grantor (From)	Grantee (To)	D.B.	Pg.	Type	W.D.Cons
	EAGLE WATCH PTNRS.					


City	G.M.D.	L.D.	L.L.	Dimensions	Acreage				
		15	1053		Return	Deed	Plat	Comp.	Used
							38		
Subdivision					Block	Lot	Plat Bk.	Page	
EAGLE WATCH SECT. L UNIT. IV						184	45	134	
Brief Legal Description									



Property Acquired From:	MAP BLOCK	PAR SUB		
Acct. No.	OLD: 1516B	609	1516B	609
	NEW: 1504D	Photo	Map	Block
		211		Parcel

Date	Grantor (From)	Grantee (To)	D.B.	Pg.	Type	W.D. Cons
	EAGLE WATCH PTNRS.					

City	G.M.D.	L.D.	L.L.	Dimensions	Acreage				
		15	653		Return	Deed	Plat	Comp.	Used
							46		
Subdivision					Block	Lot	Plat Bk.	Page	
EAGLE WATCH SECT. 2 UNIT III						185	45	134	
Brief Legal Description									




Property Acquired From:	MAP BLOCK	PAR SUB
Acct. No.	OLD: 1516B	610
	NEW: 1504D	Photo Call No
		212

1516B		610
Map	Block	Parcel

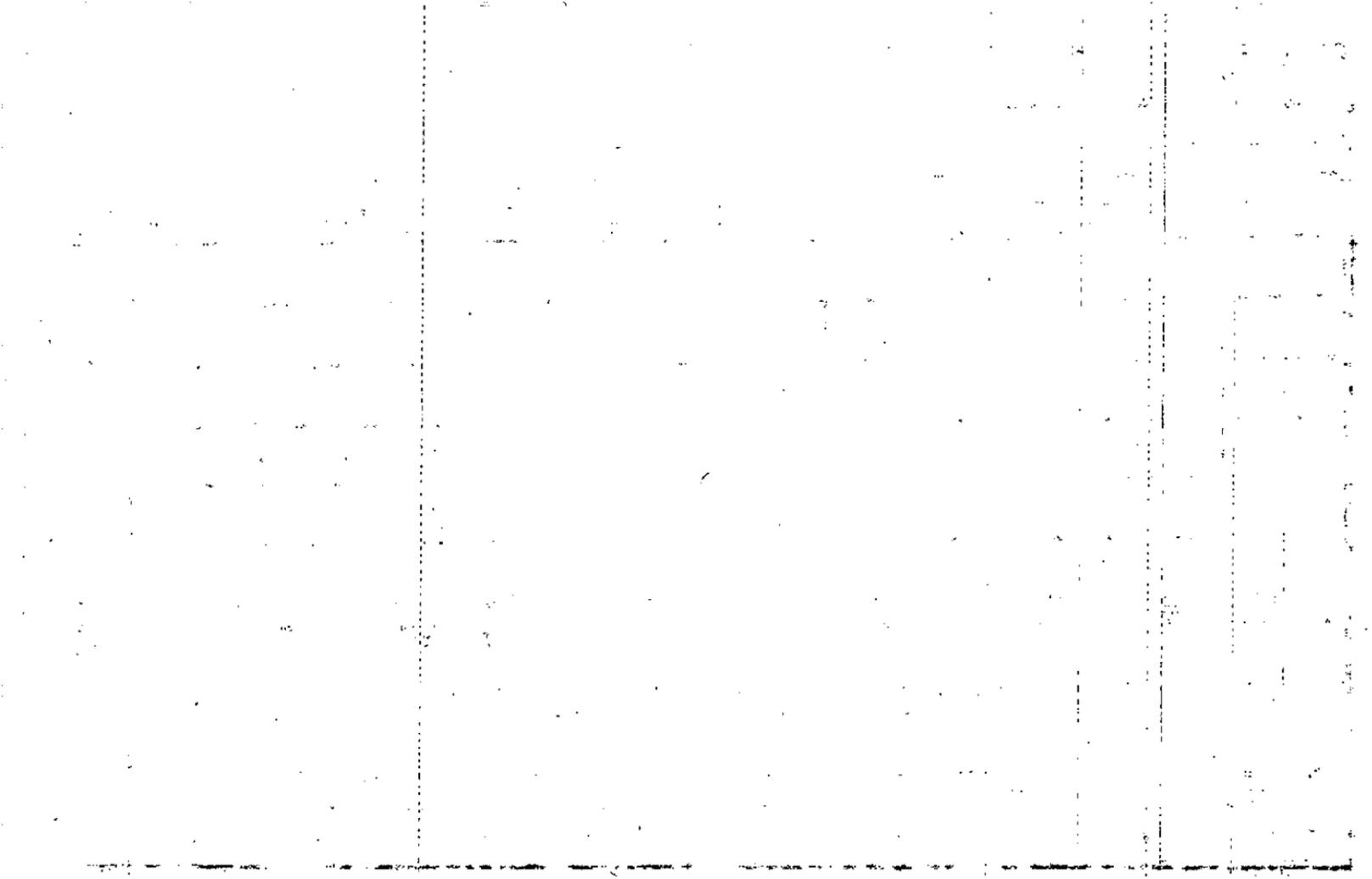
Date	Grantor (From)	Grantee (To)	D.B.	Pg.	Type	W.D.Cons
	EAGLE WATCH PTNRS.					

City	G.M.D.	L.D.	L.L.	Dimensions	Acreage				
		15	653		Return	Deed	Plat	Comp.	Used
							44		
Subdivision					Block	Lot	Plat Bk.	Page	
EAGLE WATCH SECT. L UNIT III						186	45	134	
Brief Legal Description									



Property Acquired From:	MAP — BLOCK OLD: 1516B	PAR — SUB 611		1516B	611	
Acct. No.	NEW: 1504D	Photo 213	Call No			Map

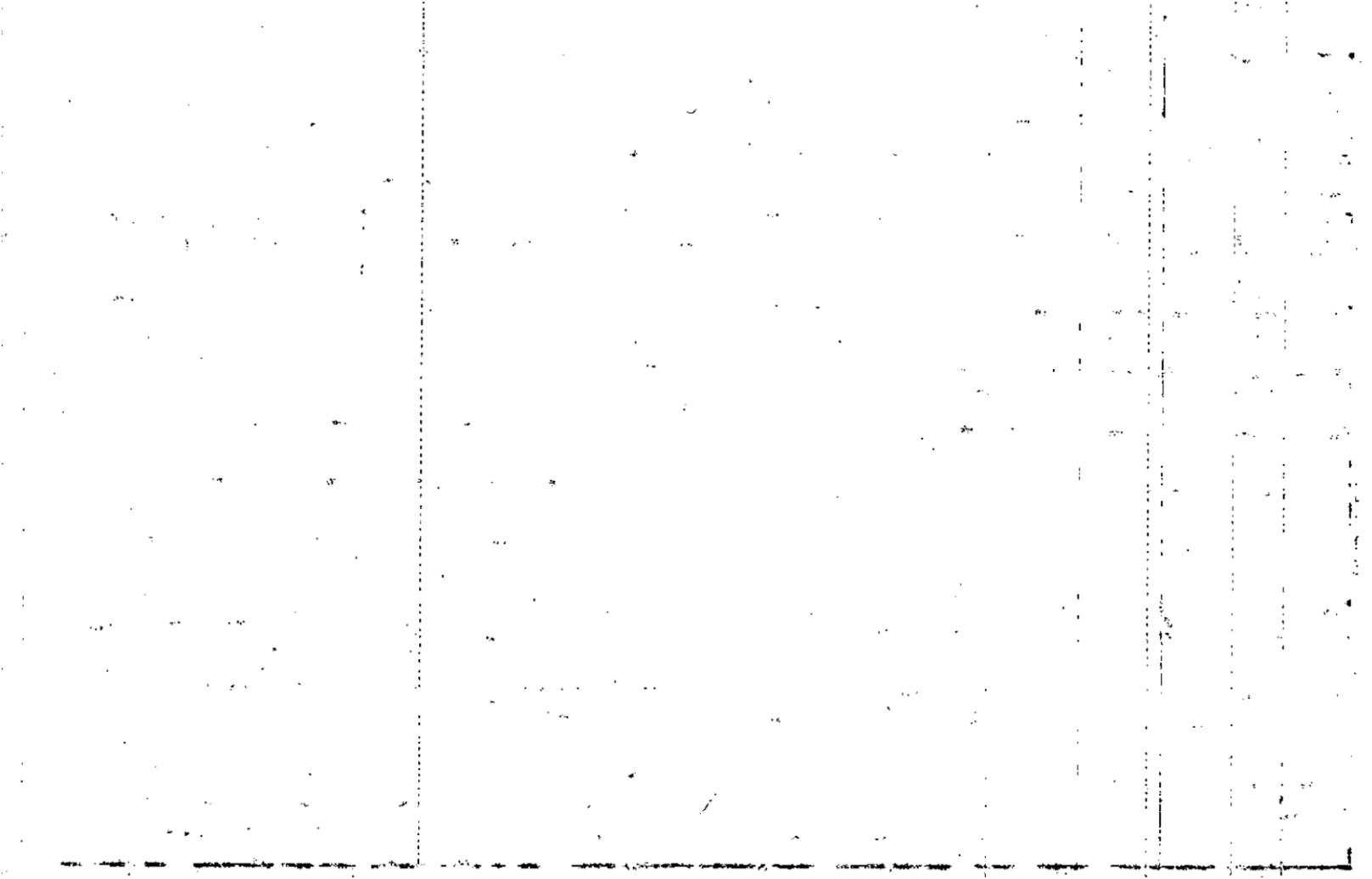
Date	Grantor (From)	Grantee (To)			D.B.	Pg.	Type	W.D. Cons			
	<i>EAGLE WATCH PTNRS.</i>										
City		G.M.D.	L.D.	L.L.	Dimensions		Acreage				
			<i>15</i>	<i>653</i>			Return	Deed	Plat	Comp.	Used
									<i>.47</i>		
Subdivision						Block	Lot	Plat Bk.	Page		
<i>EAGLE WATCH SECT. L UNIT IV</i>							<i>187</i>	<i>45</i>	<i>134</i>		
Brief Legal Description											



Property Acquired From:	MAP BLOCK PAR SUB OLD: 1516B 612	1516B		612
Acct. No.	NEW: 1504D	Map	Block	Parcel
				612

Date	Grantor (From)	Grantee (To)	D.B.	Pg.	Type	W.D.Cons
	EAGLE WATCH PTNRS.					

City	G.M.D.	L.D.	L.L.	Dimensions	Acreage				
		15	653		Return	Deed	Plat	Comp.	Used
							46		
Subdivision					Block	Lot	Plat Bk.	Page	
EAGLE WATCH SECT. 2. UNIT IV						188	45	134	
Brief Legal Description									



Property Acquired From:	MAP	BLOCK	PAR.	SUB.
Acct. No.	OLD: 15-16B	1	613	1
	NEW: 15-04D		215	

15-16B		613
Map	Block	Parcel


Date	Grantor (From)	Grantee (To)	D.B.	Pg.	Type	W.D.Cons
	EAGLE WATCH PTNRS.					
12/20/94		LINDA A. & WALTER GRANT	2017	112	W/D	-0-
9/7/99	HEDRICK WALTER GRANT	BARNETT BANK, N.A. BROWARD COUNTY	3878	15	DUP	2165.60
9/7/99	BANK OF AMERICA, N.A. Successor TO BARNETT BANK, N.A.	PMI MORTGAGE INSURANCE COMPANY	4310	164	LTD WD	-0-
9/13/00	PMI MORTGAGE INSURANCE COMPANY	AYERS, DALE M.	4310	169	WD	305.00

City	G.M.D.	L.D.	L.L.	Dimensions	Acreage				
					Return	Deed	Plat	Comp.	Used
		15	1653				.47		

Subdivision	Block	Lot	Plat Bk.	Page
EAGLE WATCH SECT. 2 UNIT IV		PART OF 189	45	134

Brief Legal Description

REV. 9/20/00




Property  
Acquired From:  
Acct. No.

MAP BLOCK PAR SUB  
 OLD: 15-16B 614  
 NEW: 15-04D 216 Call No.

15-16B 614  
 Map Block Parcel

Date	Grantor (From)	Grantee (To)	D.B.	Pg.	Type	W.D. Cons
	EAGLE WATCH PARS.					
5/6/94	ALLENDALE HOMES, INC.	ALLENDALE HOMES, INC. CONLEY, HARRY L. GARRETT, CATHY P.	1827	212	W/D	293. <sup>00</sup>


City	G.M.D.	L.D.	L.L.	Dimensions	Acreage				
		15	653		Return	Deed	Plat	Comp.	Used
							44		
Subdivision					Block	Lot	Plat Bk.	Page	
EAGLE WATCH SECT. 2 UNIT IV					1/2 PART	OF 189 190	45	134	
Brief Legal Description									



Property Acquired From:	MAP BLOCK PAR SUB OLD: 1516B 615	15-16B		615
Acct. No.	NEW: 1504D	Map	Block	Parcel
				615
				217
				Call No

Date	Grantor (From)	Grantee (To)	D.B.	Pg.	Type	W.D.Cons
	EAGLE WATCH PTNS.					

City	G.M.D.	L.D.	L.L.	Dimensions	Acreage				
		15	653		Return	Deed	Plat	Comp.	Used
							.41		
Subdivision					Block	Lot	Plat Bk.	Page	
EAGLE WATCH SECT. 2. UNIT IV						191	45	134	
Brief Legal Description									




Property  
 Acquired From:  
 Acct. No.

MAP --- BLOCK  
 PAR --- SUB  
 OLD: 1516B  
 616  
 NEW: 1504D  
 Photo  
 218  
 Call No

1516B  
 616  
 Map Block Parcel

Date	Grantor (From)	Grantee (To)	D.B.	Pg.	Type	W.D.Cons
	EAGLE WATCH PARS.					

City	G.M.D.	L.D.	L.L.	Dimensions	Acreage				
		15	652 653		Return	Deed	Plat	Comp.	Used
Subdivision					Block	Lot	Plat Bk.	Page	
EAGLE WATCH SECT. L. UNIT IV						192	45	134	
Brief Legal Description									

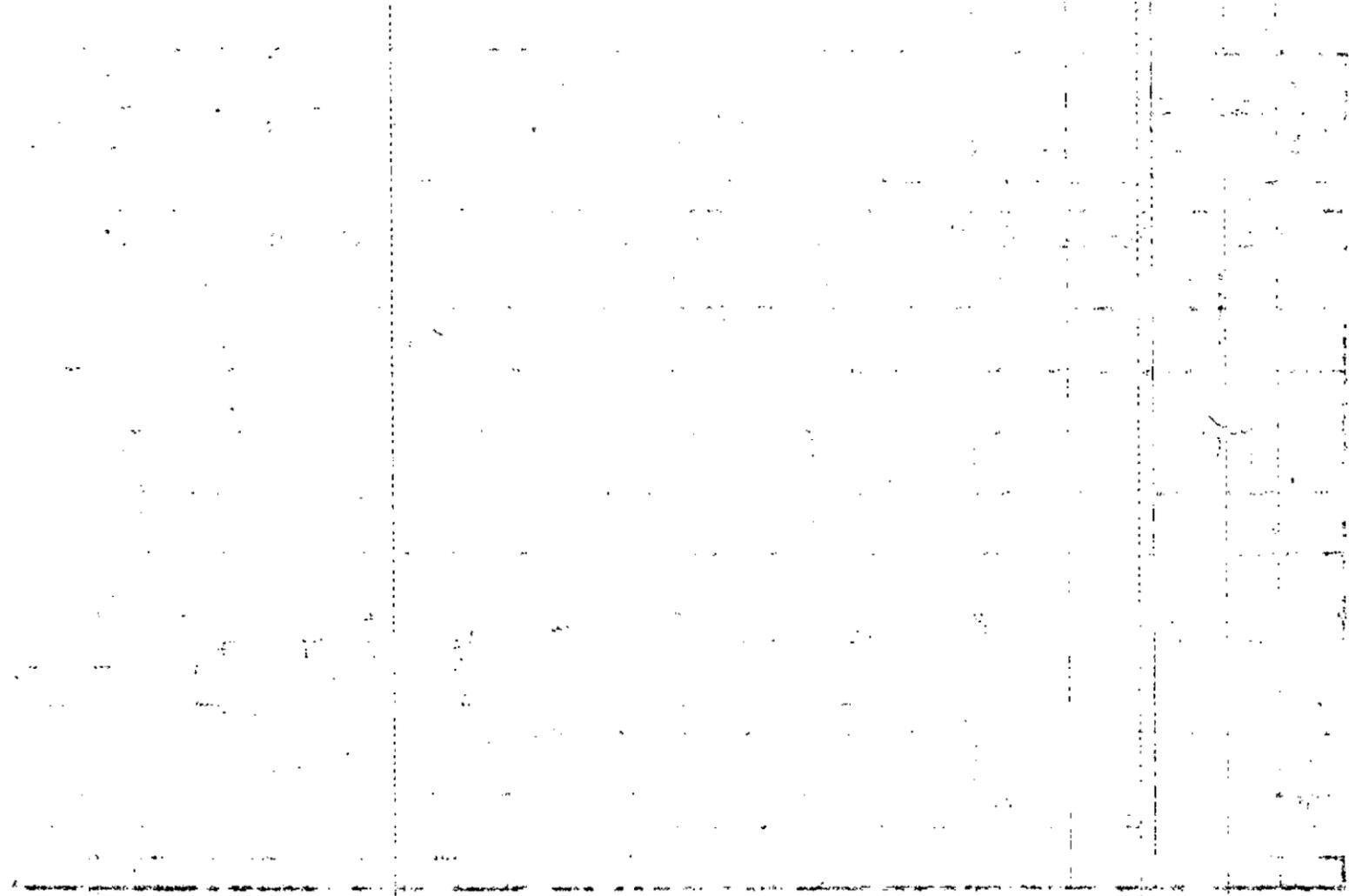


Property	MAP	BLOCK	PAR	SUB
Acquired From:	OLD: 1516B		617	
Acct. No.	NEW: 1504D		Photo 219	Call No

15-16B		617
Map	Block	Parcel

Date	Grantor (From)	Grantee (To)	D.B.	Pg.	Type	W.D.Cons
	EAGLE WATCH PTURS.					

City	G.M.D.	L.D.	L.L.	Dimensions	Acreage				
		15	652 653		Return	Deed	Plat	Comp.	Used
Subdivision					Block	Lot	Plat Bk.	Page	
EAGLE WATCH SECT. 2 UNIT IV						193	45	134	
Brief Legal Description									



Property  
Acquired From:  
Acct. No.


MAP BLOCK PAR SUB  
OLD: 1516B  
NEW: 1504D

618  
Photo 220  
Call No

1516B		618
Map	Block	Parcel

Date	Grantor (From)	Grantee (To)	D.B.	Pg.	Type	W.D.Cons
	EAGLE WATCH STURS.					

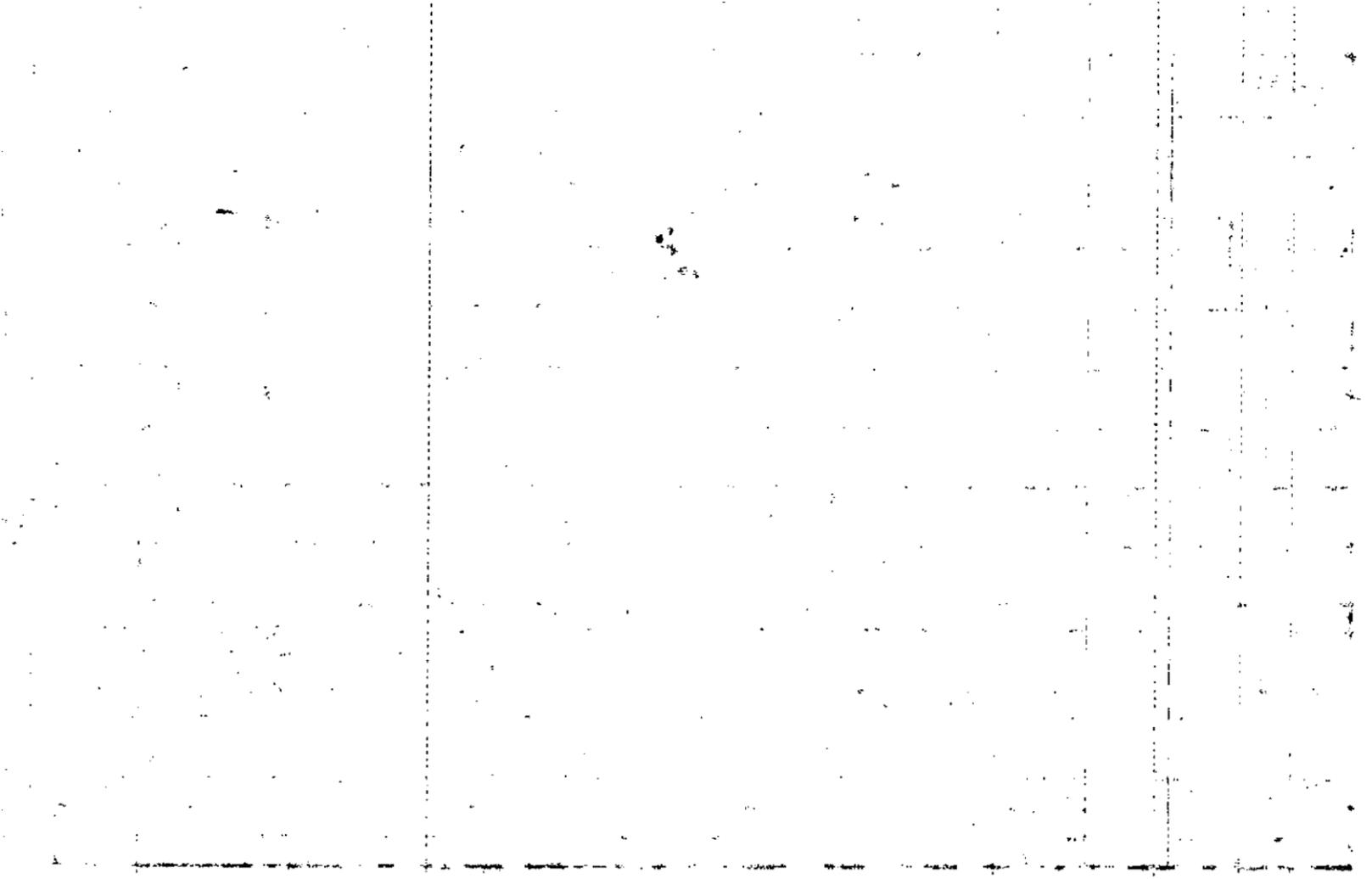
City	G.M.D.	L.D.	L.L.	Dimensions	Acreage				
					Return	Deed	Plat	Comp.	Used
		15	652 653				.32		
Subdivision					Block	Lot	Plat Bk.	Page	
EAGLE WATCH SECT. 2 UNIT IV						194	45	134	
Brief Legal Description									




Property Acquired From:	MAP BLOCK PAR SUB OLD: 1516B 619	1516B	619
Acct. No.	NEW: 1504D	Map	Block Parcel 619
			Call No 221

Date	Grantor (From)	Grantee (To)	D.B.	Pg.	Type	W.D.Cons
	EAGLE WATCH STARS.					

City	G.M.D.	L.D.	L.L.	Dimensions	Acreage				
		15	652 653		Return	Deed	Plat	Comp.	Used
Subdivision					Block	Lot	Plat Bk.	Page	
EAGLE WATCH SECT. 2 UNIT IV						195	45	134	
Brief Legal Description									

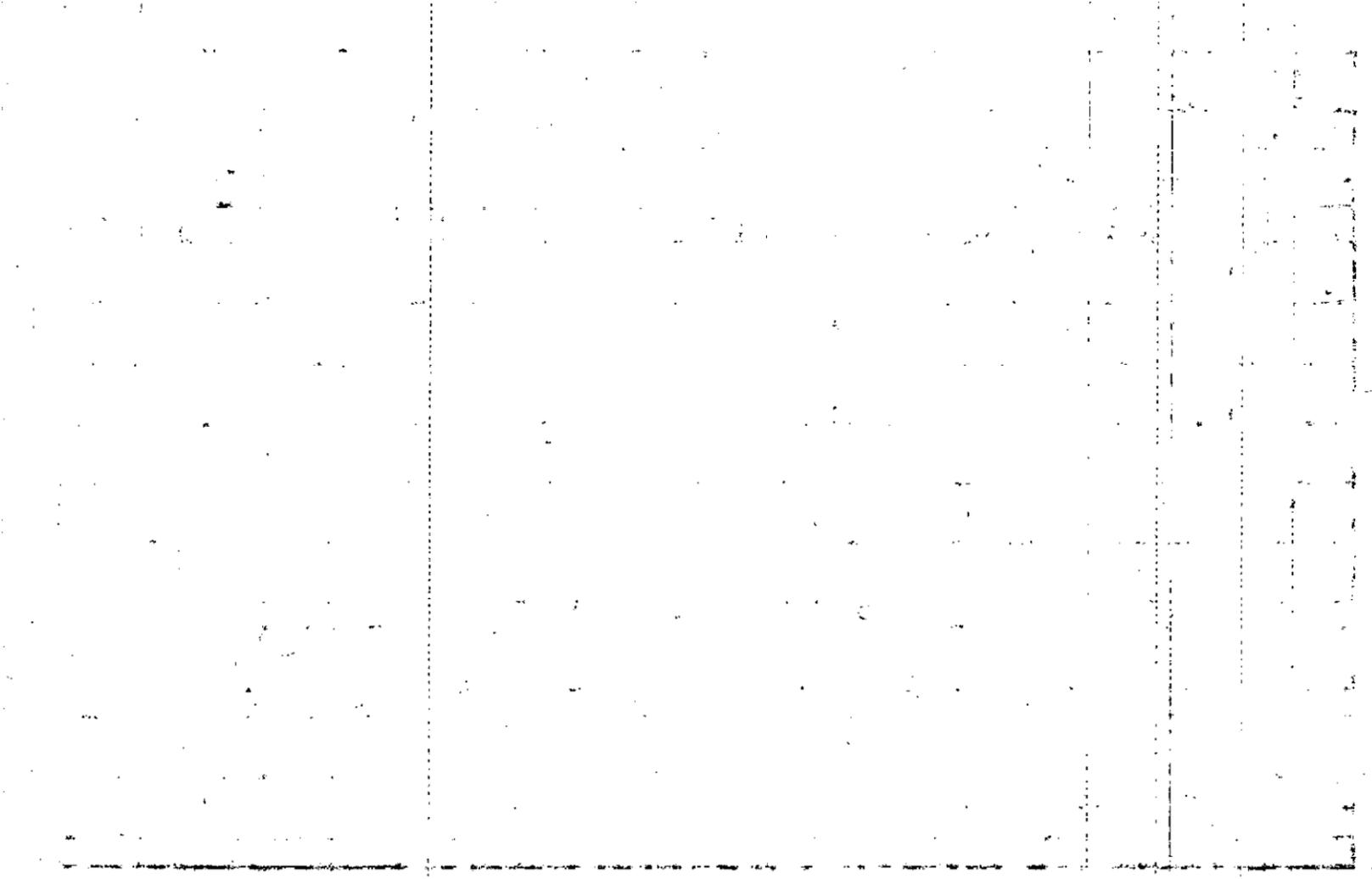






Property Acquired From:	MAP BLOCK OLD: 1516B	PAR SUB 621	1516B	621
Acct. No.	NEW: 1504D	Photo Call No 223		

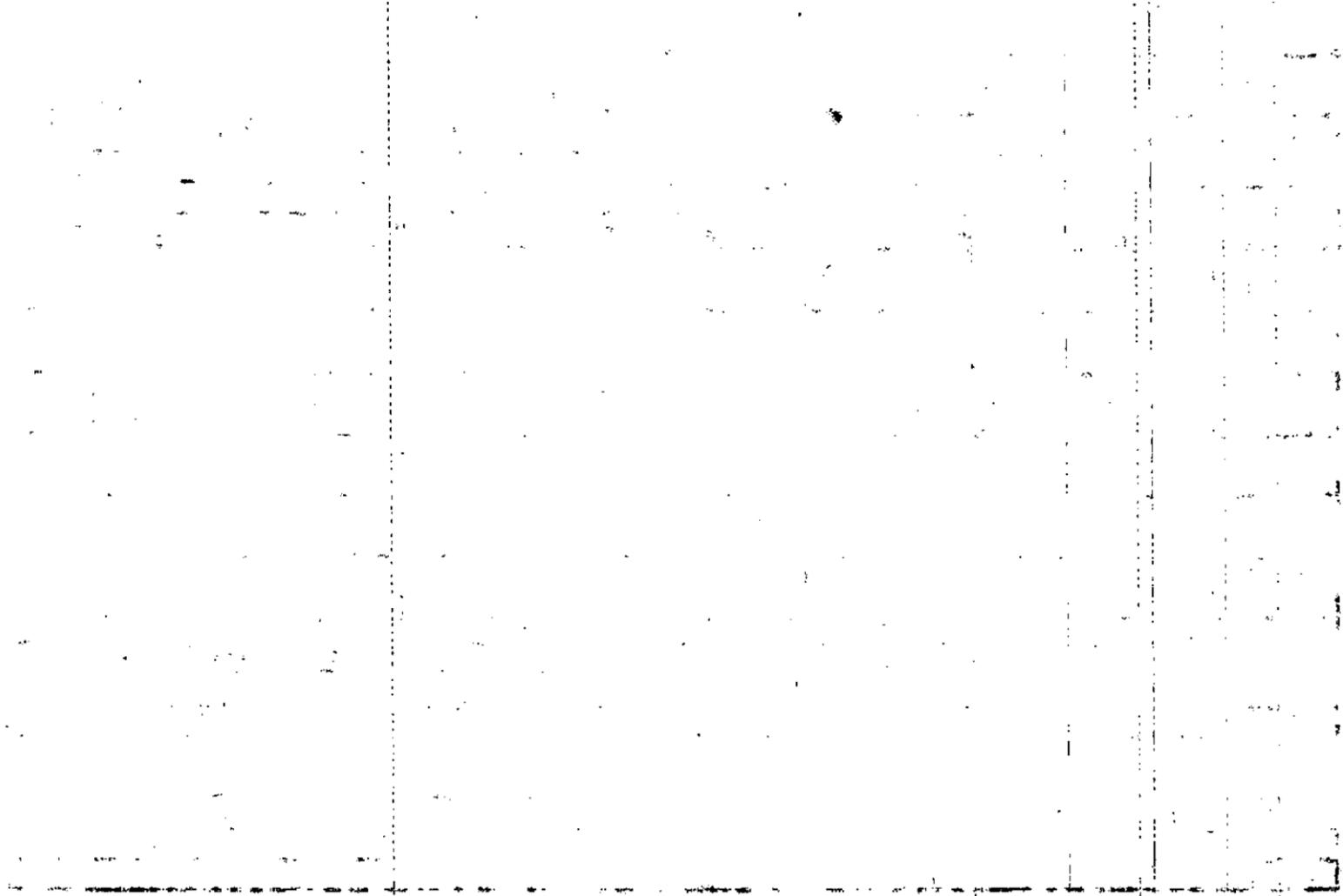
Date	Grantor (From)	Grantee (To)	D.B.	Pg.	Type	W.D.Cons					
	EAGLE WATCH PTURS.										
City		G.M.D.	L.D.	L.L.	Dimensions		Acreage				
			15	645 652			Return	Deed	Plat	Comp.	Used
									38		
Subdivision						Block	Lot	Plat Bk.	Page		
EAGLE WATCH SECT. 2 UNIT III							197	45	134		
Brief Legal Description											



Property Acquired From:	MAP BLOCK PAR SUB *OLD: 1516B 622	1516B	622
Acct. No.	NEW: 1504D	Map	Block Parcel 622
			Call No 224

Date	Grantor (From)	Grantee (To)	D.B.	Pg.	Type	W.D. Cons
	EAGLE WATCH TRRS.					

City	G.M.D.	L.D.	L.L.	Dimensions	Acreage				
		15	645 652		Return	Deed	Plat	Comp.	Used
							140		
Subdivision					Block	Lot	Plat Bk.	Page	
EAGLE WATCH SECT. 2 UNIT IV						198	45	134	
Brief Legal Description									



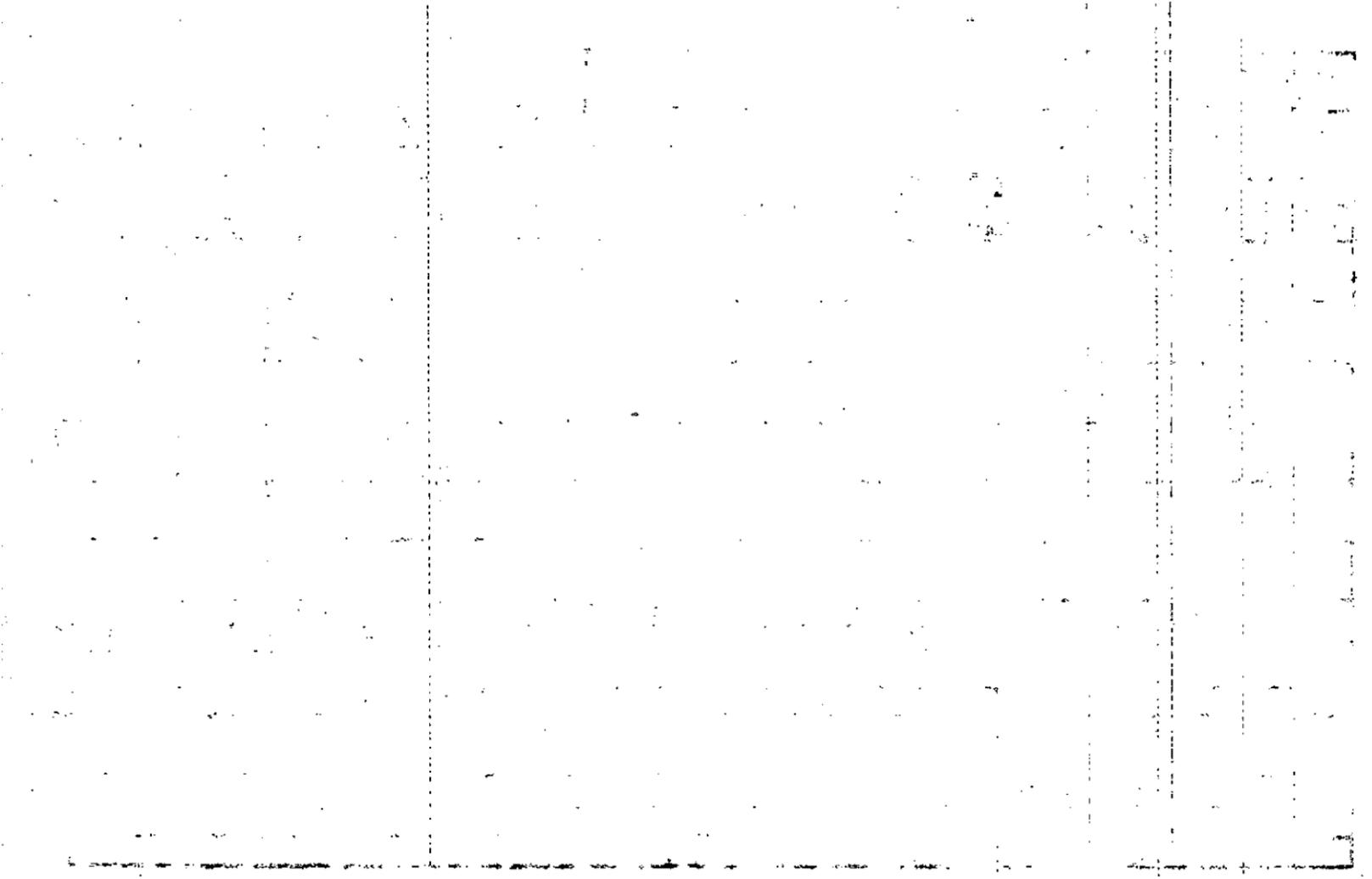
Property  
Acquired From:  
Acct. No.

MAP BLOCK  
OLD: 1516B  
NEW: --1504D

PAR SUB  
623  
Photo 225 Call No

15-16B		623
Map	Block	Parcel

Date	Grantor (From)	Grantee (To)	D.B.	Pg.	Type	W.D.	Cons	
	EAGLE WATCH PTNRS.							
City		G.M.D.	L.D.	L.L.	Dimensions		Acreage	
			15	645 652			Return	Deed
							Plat	Comp.
							29	
							Used	
Subdivision					Block	Lot	Plat Bk.	Page
EAGLE WATCH SECT. 2 UNIT III						199	45	134
Brief Legal Description								




Property Acquired From:	MAP BLOCK	PAR SUB		
Acct. No.	OLD: 1516B	624		
	NEW: 1504D	Photo	Call No	
		226		

1516B		624
Map	Block	Parcel

Date	Grantor (From)	Grantee (To)	D.B.	Pg.	Type	W.D.Cons
	EAGLE WATCH TRRS.					


City	G.M.D.	L.D.	L.L.	Dimensions	Acreage				
		15	645 652		Return	Deed	Plat	Comp.	Used
							26		
Subdivision					Block	Lot	Plat Bk.	Page	
EAGLE WATCH SECT. 2 UNIT IV						200	45	134	
Brief Legal Description									



Property Acquired From:	MAP OLD: 1516B	BLOCK	PAR 625	SUB	1516B		625
Acct. No.	NEW: 1504D		Photo 227	Call No	Map	Block	Parcel

Date	Grantor (From)	Grantee (To)	D.B.	Pg.	Type	W.D. Cons
	EAGLE WATCH STARS.					


City	G.M.D.	L.D.	L.L.	Dimensions	Acreage				
		15	645		Return	Deed	Plat	Comp.	Used
							.30		
Subdivision					Block	Lot	Plat Bk.	Page	
EAGLE WATCH SECT. L UNIT III						201	45	134	
Brief Legal Description									



Property Acquired From:	MAP	BLOCK	PAR	SUB			
Acct. No.	OLD: 1516B		626			1516B	
			Photo	Call No		Map	Block
	NEW: 1504D		228				Parcel

Date	Grantor (From)	Grantee (To)	D.B.	Pg.	Type	W.D. Cons
	EAGLE WATCH PTWS.					


City	G.M.D.	L.D.	L.L.	Dimensions	Acreage				
		15	645		Return	Deed	Plat	Comp.	Used
							134		
Subdivision					Block	Lot	Plat Bk.	Page	
EAGLE WATCH SECT. 2 UNIT IV						202	45	134	
Brief Legal Description									



Property Acquired From:	MAP BLOCK PAR SUB	1516B	627		
Acct. No.	NEW: 1504D	Photo 229	Call No	1516B	627
				Map	Block Parcel

Date	Grantor (From)	Grantee (To)	D.B.	Pg.	Type	W.D. Cons
	EAGLE WATCH PTNRS.					


City	G.M.D.	L.D.	L.L.	Dimensions	Acreage				
		15	645		Return	Deed	Plat	Comp.	Used
							.52		
Subdivision					Block	Lot	Plat Bk.	Page	
EAGLE WATCH SECT. L UNIT IV						203	45	134	
Brief Legal Description									



Property Acquired From:	MAP	BLOCK	PAR	SUB			
Acct. No.	OLD: 1516B		628			1516B	628
	NEW: 1504D		Photo	Call No	Map	Block	Parcel
			230				

Date	Grantor (From)	Grantee (To)	D.B.	Pg.	Type	W.D. Cons
	EAGLE WATCH PTNRS.					

City	G.M.D.	L.D.	L.L.	Dimensions	Acreage				
					Return	Deed	Plat	Comp.	Used
		15	645				.89		
Subdivision					Block	Lot	Plat Bk.	Page	
EAGLE WATCH SECT. 2 UNIT IV						204	45	134	
Brief Legal Description									




Property Acquired From:	MAP . . . . . BLOCK	PAR . . . . . SUB
Acct. No.	OLD: 1516B.	.568
	NEW: 1504D	Photo Call No
		231

1516B		568
Map	Block	Parcel

Date	Grantor (From)	Grantee (To)	D.B.	Pg.	Type	W.D.Cons
	EAGLE WATCH PART.					

City	G.M.D.	L.D.	L.L.	Dimensions	Acreage				
		15	717		Return	Deed	Plat	Comp.	Used
							.19		
Subdivision					Block	Lot	Plat Bk.	Page	
EAGLE WATCH PARCEL H						1	45	61	
Brief Legal Description									




Property Acquired From:	MAP BLOCK	PAR SUB
Acct. No.	OLD: 1516B	569
	NEW: 1504D	Photo Call No
		232

15-16B		569
Map	Block	Parcel

Date	Grantor (From)	Grantee (To)	D.B.	Pg.	Type	W.D. Cons
	EAGLE WATCH PART					


City	G.M.D.	L.D.	L.L.	Dimensions	Acreage			
		15	717		Return	Deed	Plat Comp.	Used
							.20	
Subdivision					Block	Lot	Plat Bk.	Page
EAGLE WATCH PARCEL H						2	45	61
Brief Legal Description								



Property Acquired From:	MAP	BLOCK	PAR	SUB	15/6B	570
Acct. No.	OLD: 1516B		570			
	NEW: 1504D		Photo	Call No		Parcel
			233			

Date	Grantor (From)	Grantee (To)	D.B.	Pg.	Type	W.D.Cons
	EAGLE WATCH PART					

City	G.M.D.	L.D.	L.L.	Dimensions	Acreage				
		15	717		Return	Deed	Plat	Comp.	Used
							.19		
Subdivision					Block	Lot	Plat	Bk.	Page
EAGLE WATCH PARCEL H						3	45		61
Brief Legal Description									




Property Acquired From:	MAP BLOCK PAR SUB
Acct. No.	OLD: 1516B NEW: 1504D
	571 Photo Call No 234

15-16B		571
Map	Block	Parcel

Date	Grantor (From)	Grantee (To)	D.B.	Pg.	Type	W.D. Cons
	EAGLE WATCH PART.					

City	G.M.D.	L.D.	L.L.	Dimensions	Acreage				
		15	717		Return	Deed	Plat	Comp.	Used
							22		
Subdivision					Block	Lot	Plat Bk.	Page	
EAGLE WATCH PARCEL H						4	45	61	
Brief Legal Description									




Property Acquired From:	MAP BLOCK PAR SUB
Acct. No.	OLD: 1516B
	NEW: 1504D
	572
	Photo Call No
	235

1516B		572
Map	Block	Parcel

Date	Grantor (From)	Grantee (To)	D.B.	Pg.	Type	W.D. Cons
	EAGLE WATCH PART.					

City	G.M.D.	L.D.	L.L.	Dimensions	Acreage				
		15	717		Return	Deed	Plat	Comp.	Used
							22		
Subdivision					Block	Lot	Plat Bk.	Page	
EAGLE WATCH PARCEL H						5	45	61	
Brief Legal Description									




Property Acquired From:	MAP BLOCK PAR SUB.
Acct. No.	OLD: 1516B
	NEW: 1504D
	Photo Call No
	573 236

15-16B		573
Map	Block	Parcel

Date	Grantor (From)	Grantee (To)	D.B.	Pg.	Type	W.D. Cons
	EAGLE WATCH PART.					

City	G.M.D.	L.D.	L.L.	Dimensions	Acreage				
		15	717		Return	Deed	Plat	Comp.	Used
							22		

Subdivision	Block	Lot	Plat Bk.	Page
EAGLE WATCH PARCEL H		6	45	61
Brief Legal Description				




Property Acquired From:	MAP OLD: 1516B	BLOCK	PAR 574	SUB	15-16B	Block	574 Parcel
Acct. No.	NEW: 1504D		Photo 237	Call No			

Date	Grantor (From)	Grantee (To)	D.B.	Pg.	Type	W.D. Cons
	EAGLE WATCH PART.					

City	G.M.D.	L.D.	L.L.	Dimensions	Acreage			
					Return	Deed	Plat	Comp.
		15	717				22	

Subdivision	Block	Lot	Plat	Bk.	Page
EAGLE WATCH PARCEL A		7	45		61


Brief Legal Description



Property Acquired From:	MAP	BLOCK	PAR	SUB	15-16B	575	
Acct. No.	OLD: 1516B		575				
	NEW: 1504D		Photo	Call No	Map	Block	Parcel
			238				575

Date	Grantor (From)	Grantee (To)	D.B.	Pg.	Type	W.D.Cons
	EAGLE WATCH PART.					


City	G.M.D.	L.D.	L.L.	Dimensions	Acreage				
		15	717		Return	Deed	Plat	Comp.	Used
							.22		
Subdivision					Block	Lot	Plat Bk.	Page	
EAGLE WATCH PARCEL H						8	45	61	
Brief Legal Description									



Property Acquired From:	MAP	BLOCK	PAR	SUB		
Acct. No.	OLD: 1516B		576		1516B	
	NEW: 1504D		Photo	Call No	Map	Block
			239			Parcel
						576

Date	Grantor (From)	Grantee (To)	D.B.	Pg.	Type	W.D.Cons
	EAGLE WATCH PART.					

City	G.M.D.	L.D.	L.L.	Dimensions	Acreage				
		15	717		Return	Deed	Plat	Comp.	Used
							25		
Subdivision					Block	Lot	Plat Bk.	Page	
EAGLE WATCH PARCEL A						9	45	61	
Brief Legal Description									




Property Acquired From:	1st MAP BLOCK OLD: 1516B
Acct. No.	NEW: 1504D

PAR 1 SUB	577
Photo	Call No
240	

15-16B		577
Map	Block	Parcel

Date	Grantor (From)	Grantee (To)	D.B.	Pg.	Type	W.D. Cons
	EAGLE WATCH PART.					


City	G.M.D.	L.D.	L.L.	Dimensions	Acreage				
		15	717		Return	Deed	Plat	Comp.	Used
							27		
Subdivision					Block	Lot	Plat Bk.	Page	
EAGLE WATCH PARCEL H						10	45	61	
Brief Legal Description									



Property Acquired From:	MAP OLD: 1516B	BLOCK	PAR 578	SUB	1516B	578	
Acct. No.	NEW: 1504D		Photo 241	Call No			Map

Date	Grantor (From)	Grantee (To)	D.B.	Pg.	Type	W.D.Cons
	EAGLE WATCH PART.					


City	G.M.D.	L.D.	L.L.	Dimensions	Acreage				
		15	717		Return	Deed	Plat	Comp.	Used
							.27		
Subdivision					Block	Lot	Plat	Bk.	Page
EAGLE WATCH PARCEL H						11	45		61
Brief Legal Description									



Property Acquired From:	MAP BLOCK	PAR SUB	15-16B	579	579
Acct. No.	OLD: 1516B	Photo	Map	Call No	Block Parcel
	NEW: 1504D	242			

Date	Grantor (From)	Grantee (To)	D.B.	Pg.	Type	W.D.Cons
	EAGLE WATCH PART.					

City	G.M.D.	L.D.	L.L.	Dimensions	Acreage			
		15	717		Return	Deed	Plat Comp.	Used
							.23	
Subdivision					Block	Lot	Plat Bk.	Page
EAGLE WATCH PARCEL H						12	45	61
Brief Legal Description								



Property Acquired From:	MAP OLD: 1516B	BLOCK	PAR 580	SUB
Acct. No.	NEW: 1504D		Photo 243	Call No


15-16B		580
Map	Block	Parcel

Date	Grantor (From)	Grantee (To)	D.B.	Pg.	Type	W.D. Cons
	EAGLE WATCH PART					

City	G.M.D.	L.D.	L.L.	Dimensions	Acreage				
		15	717		Return	Deed	Plat	Comp.	Used
							.21		

Subdivision	Block	Lot	Plat	Bk.	Page
EAGLE WATCH PARCEL A		13	45		61

Brief Legal Description




Property Acquired From:	MAP: 1516B	BLOCK 581	PAR 581	SUBJ.	15-16B		581
Acct. No.	NEW: 1504D		Photo 244	Call No	Map	Block	Parcel

Date	Grantor (From)	Grantee (To)	D.B.	Pg.	Type	W.D.Cons
	EAGLE WATCH PART.					

City	G.M.D.	L.D.	L.L.	Dimensions	Acreage			
		15	7/7 7/8		Return	Deed	Plat Comp.	Used
							.29	

Subdivision	Block	Lot	Plat Bk.	Page
EAGLE WATCH PARCEL H		14	45	61
Brief Legal Description				




Property Acquired From:	MAP BLOCK	PAR SUB
Acct. No.	OLD: 1516B	582
	NEW: 1504D	Photo Call No
		245

1516B		582
Map	Block	Parcel

Date	Grantor (From)	Grantee (To)	D.B.	Pg.	Type	W.D. Cons
	EAGLE WATCH PART.					

City	G.M.D.	L.D.	L.L.	Dimensions	Acreage			
		15	717 718		Return	Deed	Plat Comp.	Used
							.44	

Subdivision	Block	Lot	Plat Bk.	Page
EAGLE WATCH PARCEL H		15	45	61
Brief Legal Description				



Property Acquired From:
Acct. No.

Photo	Call No

15-4D		251
Map	Block	Parcel

Date	Grantor (From)	Grantee (To)	D.B.	Pg.	Type	W.D. Cons
	Eagle Watch Plns, Limited					

City	G.M.D.	L.D.	L.L.	Dimensions	Acreage				
		15	645		Return	Deed	Plat	Comp.	Used
Subdivision					Block	Lot	Plat Bk.	Page	
Eagle Watch Sect. L Units						85			
Brief/Legal Description									
911 VALLEY VISTA LN									



Property Acquired From:
Acct. No.

Photo	Call No
-------	---------

15-4D		252
Map	Block	Parcel

Date	Grantor (From)	Grantee (To)	D.B.	Pg.	Type	W.D. Cons
	Eagle Watch Pkcs, Limited					
5/95		CLAMON ASSOCIATES, INC.	2472	100	W/D	
8/8/97	GAIL LYN Mc CARTHY, MARK B. E	" " "	2802	23	QC	FOR PART OF LOT 87 -0-
8/7/97	CLAMON ASSOCIATES, INC.	JAMES W. E MESSERLY, CYNTHIA S.	2802	25	W/D	272 20
10/11/04	MESSERLY, JAMES W.	MESSERLY, CYNTHIA S.	7428	16	QC	-0-
City		G.M.D.	L.D.	L.L.	Dimensions	Acreage
			15	045		
Subdivision			Block	Lot	Plat Bk.	Page
Eagle Watch Sect. L Units				Part of 86		
Brief Legal Description			Part of 87			
912 VALLEY VISTA LN						



Property Acquired From:
Acct. No.


Photo	Call No
-------	---------

15-4D		253
Map	Block	Parcel

Date	Grantor (From)	Grantee (To)	D.B.	Pg.	Type	W.D.Cons
	Eagle Watch Props, Limited					
5/95		GAI LYNN McCarthy, MARK B.	2003	188	W/D	
9/14/96	CLAMOR ASSOCIATES, INC.	" " "	2802	84	QC	FOR PART OF LOT 8 B6

REC-2157

City	G.M.D.	L.D.	L.L.	Dimensions	Acreage				
		15	645		Return	Deed	Plat	Comp.	Used
Subdivision					Block	Lot	Plat Bk.	Page	
Eagle Watch Sect. 2 Unit 5						PAY OF 87			
Brief Legal Description					PART OF B6				
910 VALLEY VISTA LN									



Property Acquired From:
Acct. No.

Photo	Call No

15-4D		254
Map	Block	Parcel

Date	Grantor (From)	Grantee (To)	D.B.	Pg.	Type	W.D. Cons
	Eagle Watch Ans, Limited					

City	G.M.D.	L.D.	L.L.	Dimensions	Acreage				
		15	645		Return	Deed	Plat	Comp.	Used
Subdivision					Block	Lot	Plat Bk.	Page	
Eagle Watch Sect. 1 Unit 5						88			
Brief Legal Description									
908 VALLEY VISTA LN									



Property Acquired From:
Acct. No.

Photo	Call No

15-4D		255
Map	Block	Parcel

Date	Grantor (From)	Grantee (To)	D.B.	Pg.	Type	W.D. Cons
	Eagle Watch Props, Limited					

City	G.M.D.	L.D.	L.L.	Dimensions	Acreage				
		15	645		Return	Deed	Plat	Comp.	Used

Subdivision	Block	Lot	Plat Bk.	Page
Eagle Watch Sect. L Unit 5		89		

Brief Legal Description
906 VALLEY VISTA LN

1870  
1871  
1872  
1873  
1874  
1875  
1876  
1877  
1878  
1879  
1880  
1881  
1882  
1883  
1884  
1885  
1886  
1887  
1888  
1889  
1890  
1891  
1892  
1893  
1894  
1895  
1896  
1897  
1898  
1899  
1900  
1901  
1902  
1903  
1904  
1905  
1906  
1907  
1908  
1909  
1910  
1911  
1912  
1913  
1914  
1915  
1916  
1917  
1918  
1919  
1920  
1921  
1922  
1923  
1924  
1925  
1926  
1927  
1928  
1929  
1930  
1931  
1932  
1933  
1934  
1935  
1936  
1937  
1938  
1939  
1940  
1941  
1942  
1943  
1944  
1945  
1946  
1947  
1948  
1949  
1950  
1951  
1952  
1953  
1954  
1955  
1956  
1957  
1958  
1959  
1960  
1961  
1962  
1963  
1964  
1965  
1966  
1967  
1968  
1969  
1970  
1971  
1972  
1973  
1974  
1975  
1976  
1977  
1978  
1979  
1980  
1981  
1982  
1983  
1984  
1985  
1986  
1987  
1988  
1989  
1990  
1991  
1992  
1993  
1994  
1995  
1996  
1997  
1998  
1999  
2000  
2001  
2002  
2003  
2004  
2005  
2006  
2007  
2008  
2009  
2010  
2011  
2012  
2013  
2014  
2015  
2016  
2017  
2018  
2019  
2020  
2021  
2022  
2023  
2024  
2025

Property
Acquired From:
Acct. No.

Photo	Call No
-------	---------

154D		256
Map	Block	Parcel

Date	Grantor (From)	Grantee (To)	D.B.	Pg.	Type	W.D.Cons			
	Eagle Watch Assoc. Limited								
City	G.M.D.	L.D.	L.L.	Dimensions	Acreage				
		15	645		Return	Deed	Plat	Comp.	Used
Subdivision					Block	Lot	Plat Bk.	Page	
Eagle Watch Sect. L Unit 5						90			
Brief/Legal Description									
904 VALLEY VISTA LN									

1. The first part of the document discusses the importance of maintaining accurate records of all transactions and activities. It emphasizes that proper record-keeping is essential for transparency and accountability, particularly in financial reporting and compliance with regulatory requirements. The text notes that without reliable records, organizations may face significant challenges in identifying discrepancies, resolving disputes, and demonstrating adherence to applicable laws and standards.

2. The second section addresses the role of technology in enhancing record-keeping processes. It highlights how digital tools and software solutions can streamline data collection, storage, and retrieval, reducing the risk of human error and improving overall efficiency. The document suggests that organizations should invest in robust IT infrastructure to support their record-keeping needs, ensuring that data is secure, accessible, and easily auditable. Additionally, it mentions the importance of regular software updates and security protocols to protect sensitive information from unauthorized access or loss.

3. The third part of the document focuses on the importance of training and education for staff involved in record-keeping. It states that employees must be well-versed in the organization's record-keeping policies and procedures to ensure consistency and accuracy. The text recommends providing ongoing training and development opportunities to keep staff updated on the latest industry practices and technological advancements. Furthermore, it emphasizes the need for clear communication and collaboration between different departments to ensure that records are maintained comprehensively and accurately across the entire organization.

4. The final section discusses the long-term benefits of a strong record-keeping system. It notes that well-maintained records can provide valuable insights into organizational performance, trends, and risks, enabling management to make informed decisions and improve operational efficiency. The document also highlights that a robust record-keeping system can significantly reduce the risk of legal and regulatory penalties by ensuring that all required information is readily available and accurate. Finally, it concludes by stating that a commitment to high-quality record-keeping is a key indicator of an organization's overall integrity and commitment to excellence.

Property Acquired From:
Acct. No.

Photo	Call No


15-4D		257
Map	Block	Parcel

Date	Grantor (From)	Grantee (To)	D.B.	Pg.	Type	W.D.Cons
	Eagle Watch Props, Limited					

City	G.M.D.	L.D.	L.L.	Dimensions	Acreage				
		15	645		Return	Deed	Plat	Comp.	Used

Subdivision	Block	Lot	Plat Bk.	Page
Eagle Watch Sect L Unit 5		91		

Brief Legal Description
902 VALLEY VISTA LN



Property Acquired From:
Acct. No.

Photo	Call No

15-4D		258
Map	Block	Parcel

Date	Grantor (From)	Grantee (To)	D.B.	Pg.	Type	W.D. Cons
	Eagle Watch Ptns, Limited					

City	G.M.D.	L.D.	L.L.	Dimensions	Acreage				
		15	645		Return	Deed	Plat	Comp.	Used

Subdivision	Block	Lot	Plat Bk.	Page
Eagle Watch Sect. 2 Unit 5		92		

Brief Legal Description
900 VALLEY VISTA LN

1. The first part of the document discusses the importance of maintaining accurate records of all transactions and activities. It emphasizes that proper record-keeping is essential for transparency and accountability, particularly in financial matters. The text notes that without clear documentation, it becomes difficult to track expenses and revenues, which can lead to misunderstandings and disputes.

2. The second section focuses on the role of technology in modern record-keeping. It highlights how digital tools and software solutions have revolutionized the way data is stored and accessed. These technologies not only improve efficiency but also reduce the risk of human error and data loss. The document suggests that organizations should invest in reliable digital systems to ensure their records are secure and easily retrievable.

3. The third part of the document addresses the legal and regulatory requirements surrounding record-keeping. It outlines various laws and standards that govern how records must be maintained, stored, and disposed of. Compliance with these regulations is crucial to avoid legal penalties and ensure the integrity of the organization's data. The text provides a general overview of these requirements, noting that specific rules may vary depending on the industry and jurisdiction.

4. The final section discusses the importance of regular audits and reviews of records. It explains that periodic checks help identify any discrepancies, errors, or areas where records may be incomplete or outdated. This process is vital for maintaining the accuracy and reliability of the information. The document recommends that organizations establish a clear schedule for audits and assign responsibility for these tasks to qualified personnel.

Property Acquired From:
Acct. No.

Photo	Call No
-------	---------

15-4D		259
Map	Block	Parcel

Date	Grantor (From)	Grantee (To)	D.B.	Pg.	Type	W.D. Cons
	Eagle Watch Props Limited					

City	G.M.D.	L.D.	L.L.	Dimensions	Acreage				
		15	1045		Return	Deed	Plat	Comp.	Used

Subdivision	Block	Lot	Plat Bk.	Page
Eagle Watch Sect. 1 Unit 5		93		

Brief Legal Description
901 VALLEY VISTA LN

[The page contains extremely faint and illegible text, likely bleed-through from the reverse side of the document. The text is arranged in approximately 15 horizontal lines across the page, but the characters are too light to be transcribed accurately.]

Property Acquired From:
Acct. No.

Photo	Call No

15-4D		260
Map	Block	Parcel

Date	Grantor (From)	Grantee (To)	D.B.	Pg.	Type	W.D. Cons
	Eagle Watch Anns, Limited					

City	G.M.D.	L.D.	L.L.	Dimensions	Acreage				
		15	645		Return	Deed	Plat	Comp.	Used

Subdivision	Block	Lot	Plat Bk.	Page
Eagle Watch Sect. L Units 5		94		

Brief/Legal Description
903 VALLEY VISTA LN



Property Acquired From:
Acct. No.

Photo	Call No
-------	---------

15-4D		261
Map	Block	Parcel

Date	Grantor (From)	Grantee (To)	D.B.	Pg.	Type	W.D. Cons
	Eagle Watch Ptns. Limited					

City	G.M.D.	L.D.	L.L.	Dimensions	Acreage				
		15	645		Return	Deed	Plat	Comp.	Used

Subdivision	Block	Lot	Plat Bk.	Page
Eagle Watch Sect. 1 Unit 5		95		

Brief Legal Description
905 VALLEY VISTA LN OR
808 SATINWOOD PL

1. The first part of the document discusses the importance of maintaining accurate records of all transactions and activities. It emphasizes that proper record-keeping is essential for transparency and accountability, particularly in financial matters. The text notes that without clear documentation, it becomes difficult to track expenses and revenues, which can lead to misunderstandings and disputes.

2. The second section focuses on the role of technology in modern record-keeping. It highlights how digital tools and software solutions have revolutionized the way data is stored and accessed. These technologies not only streamline the process but also reduce the risk of human error and data loss. The document suggests that organizations should invest in reliable digital systems to ensure their records are secure and easily retrievable.

3. The third part of the document addresses the legal and regulatory requirements surrounding record-keeping. It outlines the various laws and standards that govern the retention and disposal of records. Compliance with these regulations is crucial to avoid penalties and legal consequences. The text provides a summary of key legal provisions and offers guidance on how to stay up-to-date with changing regulations.

4. The final section discusses the importance of regular audits and reviews of records. It explains that periodic audits help identify any discrepancies or areas where records may be incomplete or inaccurate. This process is vital for maintaining the integrity of the data and ensuring that all records are properly maintained and up-to-date. The document concludes by emphasizing that a proactive approach to record-keeping is essential for long-term success and compliance.

Property Acquired From:
Acct. No.

Photo	Call No
-------	---------

154D		262
Map	Block	Parcel

Date	Grantor (From)	Grantee (To)	D.B.	Pg.	Type	W.D. Cons
	Eagle Watch Props., Limited					

City	G.M.D.	L.D.	L.L.	Dimensions	Acreage				
		15	645		Return	Deed	Plat	Comp.	Used

Subdivision	Block	Lot	Plat Bk.	Page
Eagle Watch Sect. 2 Unit 5		96		

Brief Legal Description  
806 SATINWOOD PL

1. The first part of the document discusses the importance of maintaining accurate records of all transactions and activities. It emphasizes that proper record-keeping is essential for transparency and accountability, particularly in the context of public administration and financial management. The text notes that without reliable records, it is difficult to track the flow of funds and ensure that resources are being used as intended.

2. The second part of the document addresses the challenges associated with data collection and analysis. It highlights that gathering accurate and timely data can be a complex task, often requiring significant resources and expertise. The text suggests that organizations should invest in training and technology to improve their data management capabilities. Additionally, it stresses the importance of ensuring the privacy and security of the data collected, as this is crucial for maintaining trust and compliance with relevant regulations.

3. The third part of the document focuses on the role of communication in achieving organizational goals. It argues that effective communication is key to ensuring that all stakeholders are aligned and working towards the same objectives. The text provides several strategies for improving communication, such as regular meetings, clear reporting structures, and the use of various communication channels. It also emphasizes the need for active listening and feedback, as these are essential for understanding the needs and concerns of different groups within the organization.

4. The fourth part of the document discusses the importance of continuous improvement and innovation. It notes that organizations must constantly evaluate their processes and practices to identify areas for improvement and to stay ahead of the competition. The text encourages a culture of innovation, where employees are encouraged to think creatively and propose new ideas. It also suggests that organizations should be open to learning from others, both within and outside their industry, to gain valuable insights and best practices.

5. The fifth and final part of the document concludes by summarizing the key points discussed and reiterating the importance of a holistic approach to organizational management. It emphasizes that success is not achieved through a single strategy or tactic, but through a combination of effective record-keeping, data management, communication, and continuous improvement. The text ends with a call to action, urging organizations to take the steps necessary to implement these principles and achieve their long-term goals.

Property Acquired From:
Acct. No.

Photo	Call No
-------	---------

15-4D		2103
Map	Block	Parcel

Date	Grantor (From)	Grantee (To)	D.B.	Pg.	Type	W.D. Cons
	Eagle Watch Props., Limited					

City	G.M.D.	L.D.	L.L.	Dimensions	Acreage				
		15	1045		Return	Deed	Plat	Comp.	Used

Subdivision	Block	Lot	Plat Bk.	Page
Eagle Watch Sect. 2 Unit 5		97		

Brief Legal Description
804 SATINWOOD PL



Property Acquired From:
Acct. No.

Photo	Call No
-------	---------

15-4D		2104
Map	Block	Parcel

Date	Grantor (From)	Grantee (To)	D.B.	Pg.	Type	W.D. Cons
	Eagle Watch Amrs. Limited					

City	G.M.D.	L.D.	L.L.	Dimensions	Acreage				
		15	645		Return	Deed	Plat	Comp.	Used

Subdivision	Block	Lot	Plat Bk.	Page
Eagle Watch Sect. 2 Unit 5		98		
Brief/Legal Description				
802 SATINWOOD PL				

1. The first part of the document discusses the importance of maintaining accurate records of all transactions and activities. It emphasizes that proper record-keeping is essential for transparency and accountability, particularly in financial matters. The text notes that without clear documentation, it becomes difficult to track expenses, revenues, and other critical data points.

2. The second section addresses the challenges associated with data management and storage. It highlights the need for secure and scalable solutions to handle large volumes of information. The document suggests that investing in robust IT infrastructure can help mitigate risks related to data loss and unauthorized access. Additionally, it stresses the importance of regular backups and disaster recovery plans to ensure business continuity.

3. The third part of the document focuses on the role of technology in streamlining operations. It describes how automation and digital tools can significantly reduce manual errors and improve efficiency. By leveraging software solutions, organizations can optimize their workflows, reduce costs, and enhance overall productivity. The text also mentions the importance of staying updated with the latest technological advancements to remain competitive in the market.

4. The final section discusses the importance of collaboration and communication within an organization. It states that effective teamwork and clear communication are vital for achieving common goals and resolving issues promptly. The document encourages the use of collaborative tools and platforms to facilitate information sharing and decision-making. It also emphasizes the need for a strong corporate culture that values transparency and open communication.

Property Acquired From:
Acct. No.

Photo	Call No
-------	---------

15-4D		205
Map	Block	Parcel

Date	Grantor (From)	Grantee (To)	D.B.	Pg.	Type	W.D.Cons
	Eagle Watch Anns, Limited					

City	G.M.D.	L.D.	L.L.	Dimensions	Acreage				
		15	6/44/ 6/45		Return	Deed	Plat	Comp.	Used

Subdivision	Block	Lot	Plat Bk.	Page
Eagle Watch Sect 2 Unit 5		104		
Brief/Legal Description				
703 WHISPER WIND CT or				
601 GLEN OAKS DR				

[The page contains extremely faint and illegible text, likely bleed-through from the reverse side of the document. No specific words or phrases can be discerned.]

Property Acquired From:
Acct. No.

Photo	Call No

15-4D		2100
Map	Block	Parcel

Date	Grantor (From)	Grantee (To)	D.B.	Pg.	Type	W.D. Cons
	Eagle Watch Pns, Limited					

City	G.M.D.	L.D.	L.L.	Dimensions	Acreage				
		15	645		Return	Deed	Plat	Comp.	Used

Subdivision	Block	Lot	Plat Bk.	Page
Eagle Watch Sect. L Unit 5		105		

Brief Legal Description
603 GLEN OAKS DR

[The page contains extremely faint and illegible text, likely bleed-through from the reverse side of the document. No specific words or phrases can be discerned.]

Property Acquired From:
Acct. No.

Photo	Call No

15-4D		2107
Map	Block	Parcel

Date	Grantor (From)	Grantee (To)	D.B.	Pg.	Type	W.D. Cons
	Eagle Watch Plns Limited					

City	G.M.D.	L.D.	L.L.	Dimensions	Acreage				
		15	645		Return	Deed	Plat	Comp.	Used
Subdivision					Block	Lot	Plat Bk.	Page	
Eagle Watch Sect. 1 Unit 5						106			
Brief Legal Description									
605 GLEN OAKS DR									

1. The first part of the document discusses the importance of maintaining accurate records of all transactions and activities. It emphasizes that proper record-keeping is essential for ensuring transparency and accountability in financial operations. This section also highlights the role of internal controls in preventing fraud and errors.

2. The second part of the document focuses on the implementation of robust risk management strategies. It outlines various risk assessment techniques and provides guidance on how to identify, measure, and mitigate potential risks. The text stresses the need for a proactive approach to risk management to protect the organization's assets and reputation.

3. The third part of the document addresses the importance of effective communication and reporting. It discusses the need for clear and concise communication channels and the role of regular reporting in keeping stakeholders informed. This section also touches upon the importance of maintaining accurate financial statements and the role of external auditors in verifying the accuracy of these statements.

4. The fourth part of the document discusses the importance of maintaining accurate records of all transactions and activities. It emphasizes that proper record-keeping is essential for ensuring transparency and accountability in financial operations. This section also highlights the role of internal controls in preventing fraud and errors.

5. The fifth part of the document focuses on the implementation of robust risk management strategies. It outlines various risk assessment techniques and provides guidance on how to identify, measure, and mitigate potential risks. The text stresses the need for a proactive approach to risk management to protect the organization's assets and reputation.

6. The sixth part of the document addresses the importance of effective communication and reporting. It discusses the need for clear and concise communication channels and the role of regular reporting in keeping stakeholders informed. This section also touches upon the importance of maintaining accurate financial statements and the role of external auditors in verifying the accuracy of these statements.

7. The seventh part of the document discusses the importance of maintaining accurate records of all transactions and activities. It emphasizes that proper record-keeping is essential for ensuring transparency and accountability in financial operations. This section also highlights the role of internal controls in preventing fraud and errors.

8. The eighth part of the document focuses on the implementation of robust risk management strategies. It outlines various risk assessment techniques and provides guidance on how to identify, measure, and mitigate potential risks. The text stresses the need for a proactive approach to risk management to protect the organization's assets and reputation.

9. The ninth part of the document addresses the importance of effective communication and reporting. It discusses the need for clear and concise communication channels and the role of regular reporting in keeping stakeholders informed. This section also touches upon the importance of maintaining accurate financial statements and the role of external auditors in verifying the accuracy of these statements.

10. The tenth part of the document discusses the importance of maintaining accurate records of all transactions and activities. It emphasizes that proper record-keeping is essential for ensuring transparency and accountability in financial operations. This section also highlights the role of internal controls in preventing fraud and errors.

Property Acquired From:
Acct. No.

Photo	Call No

15-4D		2108
Map	Block	Parcel

Date	Grantor (From)	Grantee (To)	D.B.	Pg.	Type	W.D.Cons
	Eagle Watch Props, limited					

City	G.M.D.	L.D.	L.L.	Dimensions	Acreage				
		15	645		Return	Deed	Plat	Comp.	Used

Subdivision	Block	Lot	Plat Bk.	Page
Eagle Watch Sect L Unit 5		107		

Brief/ Legal Description
606 GLEN OAKS DR

1. The first part of the document discusses the importance of maintaining accurate records of all transactions and activities. It emphasizes that proper record-keeping is essential for transparency and accountability, particularly in financial matters. The text suggests that organizations should implement robust systems to track and report on their operations, ensuring that all data is up-to-date and easily accessible.

2. The second section focuses on the role of leadership in fostering a culture of integrity and ethical behavior. It argues that leaders must set a clear example and communicate the organization's values consistently. By promoting a strong ethical framework, leaders can ensure that all employees understand the expectations and consequences of their actions. This section also highlights the importance of regular communication and feedback loops to reinforce these values.

3. The third part of the document addresses the challenges of managing a diverse workforce. It notes that organizations must be sensitive to the needs and perspectives of employees from various backgrounds and cultures. Effective management involves creating an inclusive environment where all employees feel valued and have the opportunity to contribute their unique skills and experiences. The text provides several strategies for promoting diversity and inclusion, such as offering flexible work arrangements and providing cross-cultural training.

4. The final section discusses the importance of continuous learning and development. In a rapidly changing business landscape, organizations must invest in their employees' education and skill-building. This can be achieved through a variety of methods, including formal training programs, workshops, and on-the-job learning opportunities. The text stresses that ongoing learning is not only beneficial for the individual employee but also for the overall success and competitiveness of the organization.

Property Acquired From:
Acct. No.

Photo	Call No
-------	---------

15-47		209
Map	Block	Parcel

Date	Grantor (From)	Grantee (To)	D.B.	Pg.	Type	W.D.Cons
	Eagle Watch Arms Limited					

City	G.M.D.	L.D.	L.L.	Dimensions	Acreage				
		15	644/645		Return	Deed	Plat	Comp.	Used

Subdivision	Block	Lot	Plat Bk.	Page
Eagle Watch Sect. L Unit 5		108		

Brief Legal Description
604 GLEN OAKS DR

本報地址：重慶市中二路

電話：二二二二

零售每份五分

本報廣告部：重慶市中二路

電話：二二二二

零售每份五分

本報廣告部：重慶市中二路

電話：二二二二

零售每份五分

本報廣告部：重慶市中二路

電話：二二二二

零售每份五分

本報廣告部：重慶市中二路

電話：二二二二

零售每份五分

本報廣告部：重慶市中二路

電話：二二二二

零售每份五分

本報廣告部：重慶市中二路

電話：二二二二

零售每份五分

本報廣告部：重慶市中二路

電話：二二二二

零售每份五分

本報廣告部：重慶市中二路

電話：二二二二

零售每份五分

Property Acquired From:
Acct. No.

Photo	Call No
-------	---------

15-4D		270
Map	Block	Parcel

Date	Grantor (From)	Grantee (To)	D.B.	Pg.	Type	W.D. Cons
	Eagle Watch Ass. (limited)					

City	G.M.D.	L.D.	L.L.	Dimensions	Acreage				
					Return	Deed	Plat	Comp.	Used
		15	644						

Subdivision	Block	Lot	Plat Bk.	Page
Eagle Watch Sect. 2 Unit 5		109		

Brief Legal Description
602 GLEN OAKS DR

1. The first part of the document discusses the importance of maintaining accurate records of all transactions and activities. It emphasizes that proper record-keeping is essential for transparency and accountability, particularly in financial matters. The text notes that without clear documentation, it becomes difficult to track expenses and revenues, which can lead to misunderstandings and disputes.

2. The second section focuses on the role of communication in ensuring that all parties involved are kept informed and aligned. It stresses that regular updates and clear communication channels are crucial for the smooth operation of any project or organization. The text suggests that proactive communication can help identify potential issues before they escalate and ensure that everyone is working towards the same goals.

3. The third part of the document addresses the need for flexibility and adaptability in the face of changing circumstances. It acknowledges that plans often change, and being able to adjust to new information or challenges is a key skill. The text encourages a mindset of continuous improvement and the willingness to pivot when necessary to stay on track.

4. The final section discusses the importance of collaboration and teamwork. It highlights that no individual can succeed in isolation, and that the collective effort of a team is often what leads to the most successful outcomes. The text encourages fostering a supportive environment where team members can share ideas, provide feedback, and work together to overcome obstacles.

Property Acquired From:
Acct. No.

Photo	Call No

15-04D		298
Map	Block	Parcel

Date	Grantor (From)	Grantee (To)	D.B.	Pg.	Type	W.D.Cons
	EAGLE WATCH LTD PARTNRS.					

City	G.M.D.	L.D.	L.L.	Dimensions	Acreage				
OAK GROVE FIRE DIST. (21)		15	644		Return	Deed	Plat	Comp.	Used

Subdivision	Block	Lot	Plat Bk.	Page
EAGLE WATCH Sect. 1 UVI		126	48	75

Brief Legal Description
719 WHISPER WIND CT



Property Acquired From:
Acct. No.

Photo	Call No


15-04D		299
Map	Block	Parcel

Date	Grantor (From)	Grantee (To)	D.B.	Pg.	Type	W.D. Cons
	EAGLE WATCH LTD. PINS.					

City	G.M.D.	L.D.	L.L.	Dimensions	Acreage				
		15	644		Return	Deed	Plat	Comp.	Used

Subdivision	Block	Lot	Plat Bk.	Page
EAGLE WATCH Sect. L U.II		127		

Brief Legal Description
721 WHISPER WIND CT.



Property Acquired From:
Acct. No.

Photo	Call No


15-04D		300
Map	Block	Parcel

Date	Grantor (From)	Grantee (To)	D.B.	Pg.	Type	W.D.Cons
	EAGLE WATCH LTD. PTMS.					

City	G.M.D.	L.D.	L.L.	Dimensions	Acreage				
		15	644		Return	Deed	Plat	Comp.	Used

Subdivision	Block	Lot	Plat Bk.	Page
EAGLE WATCH Sect. L UVI		128		

Brief Legal Description
723 WHISPER WIND CT.



Property Acquired From:
Acct. No.

Photo	Call No

15-04D		301
Map	Block	Parcel

Date	Grantor (From)	Grantee (To)	D.B.	Pg.	Type	W.D.Cons
	EAGLE WATCH LTD. PARTNRS					

City	G.M.D.	L.D.	L.L.	Dimensions	Acreage				
		15	644		Return	Deed	Plat	Comp.	Used
Subdivision					Block	Lot	Plat Bk.	Page	
EAGLE WATCH Sect. L VIII						129			
Brief Legal Description									
725 WHISPER WIND CT.									



Property Acquired From:
Acct. No.

Photo	Call No

15-04D		302
Map	Block	Parcel

Date	Grantor (From)	Grantee (To)	D.B.	Pg.	Type	W.D.Cons
	EAGLE WATCH LTD. PINKS					

City	G.M.D.	L.D.	L.L.	Dimensions	Acreage				
		15	644		Return	Deed	Plat	Comp.	Used

Subdivision	Block	Lot	Plat Bk.	Page
EAGLE WATCH Sect. L U II		130		

Brief Legal Description
727 WHISPER WIND CT.



Property Acquired From:
Acct. No.

Photo	Call No
-------	---------

15-04D		303
Map	Block	Parcel

Date	Grantor (From)	Grantee (To)	D.B.	Pg.	Type	W.D.Cons
	EAGLE WATCH LTD. PTNRS					

City	G.M.D.	L.D.	L.L.	Dimensions	Acreage				
		15	644		Return	Deed	Plat	Comp.	Used

Subdivision	Block	Lot	Plat Bk.	Page
EAGLE WATCH Sect. L UVI		131		

Brief Legal Description
729 WHISPER WIND CT.



Property Acquired From:
Acct. No.

Photo	Call No

15-04D		304
Map	Block	Parcel

Date	Grantor (From)	Grantee (To)	D.B.	Pg.	Type	W.D.Cons
	EAGLE WATCH LTD. Pines					

City	G.M.D.	L.D.	L.L.	Dimensions	Acreage				
		15	644		Return	Deed	Plat	Comp.	Used

Subdivision	Block	Lot	Plat Bk.	Page
EAGLE WATCH Sec. L LVI		132		

Brief Legal Description
731 WALSPER WIND CT.



Property Acquired From:
Acct. No.

Photo	Call No
-------	---------

15-09D		305
Map	Block	Parcel

Date	Grantor (From)	Grantee (To)				D.B.	Pg.	Type	W.D.Cons
	EAGLE WATCH LTD. PTNS								
City	G.M.D.	L.D.	L.L.	Dimensions	Acreage				
		15	6-44 10-15		Return	Deed	Plat	Comp.	Used
Subdivision					Block	Lot	Plat Bk.	Page	
EAGLE WATCH Sect. L UNIT						133			
Brief Legal Description									
733 WHISPER WIND CT.									



Property Acquired From:
Acct. No.

Photo	Call No

BOLD		306
Map	Block	Parcel

Date	Grantor (From)	Grantee (To)	D.B.	Pg.	Type	W.D.Cons
	EAGLE WATCH LTD, PMS					

City	G.M.D.	L.D.	L.L.	Dimensions	Acreage				
		15	644		Return	Deed	Plat	Comp.	Used

Subdivision	Block	Lot	Plat Bk.	Page
EAGLE WATCH Sect. L UTL		134		

Brief Legal Description
T36 WHISPER WIND CT.



Property Acquired From:
Acct. No.

Photo	Call No

1500D		307
Map	Block	Parcel

Date	Grantor (From)	Grantee (To)	D.B.	Pg.	Type	W.D. Cons
	EAGLE WATCH LTD, PTMS					

City	G.M.D.	L.D.	L.L.	Dimensions	Acreage				
		13	644		Return	Deed	Plat	Comp.	Used

Subdivision	Block	Lot	Plat Bk.	Page
EAGLE WATCH Sect. L LVII		135		

Brief Legal Description
734 WHISPER WIND CT.



Property Acquired From:
Acct. No.

Photo	Call No

15-04D		308
Map	Block	Parcel

Date	Grantor (From)	Grantee (To)	D.B.	Pg.	Type	W.D. Cons
	EAGLE WATCH LTD, PINRS.					

City	G.M.D.	L.D.	L.L.	Dimensions	Acreage				
		15	1644		Return	Deed	Plat	Comp.	Used
Subdivision					Block	Lot	Plat Bk.	Page	
EAGLE WATCH Sect. L UVI						136			
Brief Legal Description									
732 WHISPER WIND CT.									



Property Acquired From:
Acct. No.

Photo	Call No
-------	---------

15-041	309	
Map	Block	Parcel

Date	Grantor (From)	Grantee (To)	D.B.	Pg.	Type	W.D. Cons
	EAGLE WATCH LTD., PINKS					

City	G.M.D.	L.D.	L.L.	Dimensions	Acreage				
		15	644		Return	Deed	Plat	Comp.	Used
Subdivision					Block	Lot	Plat Bk.	Page	
EAGLE WATCH sect. L U III						137			
Brief Legal Description									
730 WHISPER WIND CT.									



Property Acquired From:
Acct. No.

Photo	Call No

1504D		310
Map	Block	Parcel

Date	Grantor (From)	Grantee (To)	D.B.	Pg.	Type	W.D. Cons					
	EAGLE WATCH LTD, PINX										
City		G.M.D.	L.D.	L.L.	Dimensions		Acreage				
			15	644			Return	Deed	Plat	Comp.	Used
Subdivision							Block	Lot	Plat	BK.	Page
EAGLE WATCH Sect. L U.I.I.								138			
Brief Legal Description											
728 WHISPER WIND CT.											



Property Acquired From:
Acct. No.

Photo	Call No

15-04D		311
Map	Block	Parcel

Date	Grantor (From)	Grantee (To)	D.B.	Pg.	Type	W.D. Cons
	EAGLE WATCH LTD., PMS					

City	G.M.D.	L.D.	L.L.	Dimensions	Acreage				
		15	644		Return	Deed	Plat	Comp.	Used
Subdivision					Block	Lot	Plat. BK.	Page	
EAGLE WATCH Sect. L XVI						139			
Brief Legal Description									
726 WHISPER WIND CT.									



Property Acquired From:
Acct. No.

Photo	Call No

15-01D		312
Map	Block	Parcel

Date	Grantor (From)	Grantee (To)	D.B.	Pg.	Type	W.D.Cons
	EAGLE WATCH LTD., FINX					

City	G.M.D.	L.D.	L.L.	Dimensions	Acreage				
		15	644		Return	Deed	Plat	Comp.	Used
Subdivision					Block	Lot	Plat Bk.	Page	
EAGLE WATCH Sect. 6 UNIT						140			
Brief Legal Description									
724 <del>W</del> WHISPER WIND CT.									



Property Acquired From:
Acct. No.

Photo	Call No

15-04D		313
Map	Block	Parcel

Date	Grantor (From)	Grantee (To)	D.B.	Pg.	Type	W.D.Cons
	EAGLE WATCH LTD., PTMRS					

City	G.M.D.	L.D.	L.L.	Dimensions	Acreage				
		15	644		Return	Deed	Plat	Comp.	Used
Subdivision					Block	Lot	Plat Bk.	Page	
EAGLE WATCH Sect. 2 UDT						141			
Brief Legal Description									
729- WHISPER WIND CT.									



Property Acquired From:
Acct. No.

Photo	Call No
-------	---------

15-04D		314
Map	Block	Parcel

Date	Grantor (From)	Grantee (To)	D.B.	Pg.	Type	W.D. Cons
	EAGLE WATCH LTD., PAKIS					

City	G.M.D.	L.D.	L.L.	Dimensions	Acreage				
		15	1044		Return	Deed	Plat	Comp.	Used

Subdivision	Block	Lot	Plat Bk.	Page
EAGLE WATCH Sect. L UNIT		205		

Brief Legal Description

770 WHISPER WIND CT.



Property Acquired From:
Acct. No.

Photo	Call No

15-04D		315
Map	Block	Parcel

Date	Grantor (From)	Grantee (To)	D.B.	Pg.	Type	W.D.Cons
	EAGLE WATCH LTD., PMPA					

City	G.M.D.	L.D.	L.L.	Dimensions	Acreage				
OAK GROVE FIRE DIST. (21)		15	644		Return	Deed	Plat	Comp.	Used
Subdivision					Block	Lot	Plat Bk.	Page	
EAGLE WATCH Sect. L U.V.I.						206	48	75	
Brief Legal Description									
718 WHISPER WIND CT.									

1904

Property Acquired From:
Acct. No.

Photo	Call No

15-4D		246
Map	Block	Parcel

Date	Grantor (From)	Grantee (To)	D.B.	Pg.	Type	W.D. Cons
	Eagle Watch Plms					

City	G.M.D.	L.D.	L.L.	Dimensions	Acreage				
					Return	Deed	Plat	Comp.	Used
Dak Grove		15	045						
Finch Dist. (21)									
Subdivision					Block	Lot	Plat Bk.	Page	
Eagle Watch Sect. L Unit 5						80	47	20	
Brief Legal Description					REVISION		50	170	
503 SATINWOOD PL									



Property Acquired From:
Acct. No.

Photo	Call No

15-4D		247
Map	Block	Parcel

Date	Grantor (From)	Grantee (To)	D.B.	Pg.	Type	W.D.Cons
	Eagle Watch Plns. Limited					

City	G.M.D.	L.D.	L.L.	Dimensions	Acreage				
		15	645		Return	Deed	Plat	Comp.	Used

Subdivision	Block	Lot	Plat Bk.	Page
Eagle Watch Sec. 1 Units 5		81		
Brief Legal Description				
805 SATINWOOD PL				



Property Acquired From:
Acct. No.

Photo	Call No


15-4D		248
Map	Block	Parcel

Date	Grantor (From)	Grantee (To)	D.B.	Pg.	Type	W.D.Cons
	EAGLE WATCH PTNRS, LTD					

City	G.M.D.	L.D.	L.L.	Dimensions	Acreage				
		15	645		Return	Deed	Plat	Comp.	Used

Subdivision	Block	Lot	Plat Bk.	Page
EAGLE WATCH Sect. L U II		82		

Brief Legal Description
807 SATINWOOD PL



Property Acquired From:
Acct. No.

Photo	Call No

15-4D		249
Map	Block	Parcel

Date	Grantor (From)	Grantee (To)	D.B.	Pg.	Type	W.D.Cons
	Eagle Watch Props, Limited					

City	G.M.D.	L.D.	L.L.	Dimensions	Acreage				
		15	645		Return	Deed	Plat	Comp.	Used

Subdivision	Block	Lot	Plat Bk.	Page
Eagle Watch Sect. 1 Unit 5		83		

Brief Legal Description
809 SATINWOOD PL OR
907 VALLEY VISTA LN

The first part of the document discusses the importance of maintaining accurate records of all transactions. It emphasizes that every entry should be supported by a valid receipt or invoice. This ensures transparency and allows for easy verification of the data.

In the second section, the author outlines the various methods used to collect and analyze the data. This includes both primary and secondary data collection techniques. The primary data was gathered through direct observation and interviews with key personnel. Secondary data was obtained from existing reports and databases.

The third section details the results of the data analysis. It shows a clear trend of increasing activity over the period studied. The data indicates that the majority of transactions occur during the middle of the day, with a significant peak in the afternoon.

Finally, the document concludes with a series of recommendations based on the findings. It suggests that the current reporting system should be updated to include more detailed tracking of individual transactions. Additionally, it recommends that the data be reviewed more frequently to identify any potential issues or anomalies.

Property Acquired From:
Acct. No.

Photo	Call No

15-4D		250
Map	Block	Parcel

Date	Grantor (From)	Grantee (To)	D.B.	Pg.	Type	W.D.Cons
	Eagle Watch Attrs., Limited					

City	G.M.D.	L.D.	L.L.	Dimensions	Acreage				
		15	645		Return	Deed	Plat	Comp.	Used
Subdivision					Block	Lot	Plat Bk.	Page	
Eagle Watch Sect. 1 Unit 5						84			
Brief Legal Description									
909 VALLEY VISTA LN									



Property Acquired From:
Acct. No.

Photo	Call No
-------	---------

15-4D		2716
Map	Block	Parcel

Date	Grantor (From)	Grantee (To)	D.B.	Pg.	Type	W.D. Cons
	Eagle Watch Pms, Limited					

City	G.M.D.	L.D.	L.L.	Dimensions	Acreage				
		15	1044		Return	Deed	Plat	Comp.	Used
Subdivision					Block	Lot	Plat Bk.	Page	
Eagle Watch Sect. 1 Unit 5						110			
Brief Legal Description									
600 GLEN OAKS DR. SR									
705 WHISPER WIND CT									

1. The first part of the document discusses the importance of maintaining accurate records of all transactions. It emphasizes that proper record-keeping is essential for financial transparency and accountability. This section also outlines the various methods used to collect and analyze data, ensuring that the information is reliable and up-to-date.

2. The second part of the document focuses on the implementation of these practices. It provides a detailed overview of the systems and processes in place, highlighting the challenges faced and the solutions implemented. This section is particularly useful for understanding the practical aspects of the project and the role of each team member.

3. The third part of the document presents the results of the study. It includes a series of tables and graphs that illustrate the findings, showing a clear trend towards improved efficiency and accuracy. The data indicates that the implemented measures have had a significant positive impact on the overall performance of the organization.

4. The final part of the document offers conclusions and recommendations. It summarizes the key findings and provides suggestions for future research and improvements. The author expresses confidence in the results and believes that the implemented changes will continue to benefit the organization in the long run.

Property Acquired From:
Acct. No.

Photo	Call No

15-4D		272
Map	Block	Parcel

Date	Grantor (From)	Grantee (To)	D.B.	Pg.	Type	W.D.Cons
	Eagle Watch Plots, limited					

City	G.M.D.	L.D.	L.L.	Dimensions	Acreage				
		15	644		Return	Deed	Plat	Comp.	Used

Subdivision	Block	Lot	Plat Bk.	Page
Eagle Watch Sect 2 Unit 5		111		

Brief/Legal Description
707 WHISPER WIND CT

1000  
1000  
1000

Faint, illegible text covering the page, possibly bleed-through from the reverse side or a very low-quality scan.

Property Acquired From:  
Acct. No.

Photo	Call No

15-40		273
Map	Block	Parcel

Date	Grantor (From)	Grantee (To)		D.B.	Pg.	Type	W.D. Cons
	Eagle Watch Attrs. Limited						

City	G.M.D.	L.D.	L.L.	Dimensions	Acreage		Return	Deed	Plat	Comp.	Used
		15	644								

Subdivision	Block	Lot	Plat Bk.	Page
Eagle Watch Sect. 2 Unit 5		112		

Brief/ Legal Description  
709 WHISPER WIND CT

1. The first part of the document discusses the importance of maintaining accurate records of all transactions and activities. It emphasizes that proper record-keeping is essential for transparency and accountability, particularly in financial reporting and compliance with regulatory requirements. The text notes that without reliable records, organizations may face significant challenges in identifying discrepancies, resolving disputes, and demonstrating adherence to applicable laws and standards.

2. The second section focuses on the role of internal controls in preventing errors and fraud. It highlights that a robust system of internal controls is critical for ensuring the integrity of financial data and protecting the organization's assets. Key elements of an effective internal control system include segregation of duties, authorization procedures, and regular monitoring and review. The document stresses that these controls should be tailored to the organization's specific risks and operational needs, and should be updated as the business environment evolves.

3. The third part of the document addresses the importance of communication and collaboration in achieving organizational goals. It argues that clear communication channels and a culture of open collaboration are essential for fostering innovation, improving decision-making, and ensuring that all team members are aligned with the organization's mission and vision. The text suggests that regular meetings, transparent reporting, and active listening are key practices for building a cohesive and high-performing team.

4. The final section discusses the need for continuous learning and development. It notes that in a rapidly changing world, organizations must invest in the ongoing education and skill development of their workforce. This can be achieved through a variety of methods, including formal training programs, on-the-job learning, and mentorship opportunities. The document emphasizes that a commitment to learning and development is not only beneficial for individual employees but also a key driver of organizational success and long-term sustainability.

Property Acquired From:
Acct. No.

Photo	Call No

15-4D		274
Map	Block	Parcel

Date	Grantor (From)	Grantee (To)	D.B.	Pg.	Type	W.D.Cons
	Eagle Watch Plms, Limited					

City	G.M.D.	L.D.	L.L.	Dimensions	Acreage				
		15	644		Return	Deed	Plat	Comp.	Used

Subdivision	Block	Lot	Plat Bk.	Page
Eagle Watch Sect C Unit 5		113		

Brief Legal Description
711 WHISPER WIND CT

1. The first part of the document discusses the importance of maintaining accurate records of all transactions and activities. It emphasizes that proper record-keeping is essential for ensuring transparency and accountability in the organization's operations. This section also highlights the role of the accounting department in providing reliable financial information to management and stakeholders.

2. The second part of the document focuses on the implementation of internal controls to mitigate risks and prevent fraud. It outlines the key components of an effective internal control system, including the establishment of clear policies and procedures, the segregation of duties, and the regular monitoring and evaluation of control activities. The document stresses that a strong internal control framework is crucial for protecting the organization's assets and ensuring the integrity of its financial reporting.

3. The third part of the document addresses the need for ongoing communication and collaboration between different departments and levels of the organization. It encourages the sharing of information and best practices to improve overall performance and efficiency. This section also discusses the importance of providing regular updates and reports to management and the board of directors to keep them informed of the organization's financial health and operational status.

4. The final part of the document provides a summary of the key findings and recommendations. It reiterates the importance of maintaining accurate records, implementing robust internal controls, and fostering a culture of transparency and accountability. The document concludes by expressing confidence in the organization's ability to achieve its strategic goals through diligent financial management and effective internal controls.

Property Acquired From:
Acct. No.

Photo	Call No

15-4D		275
Map	Block	Parcel

Date	Grantor (From)	Grantee (To)	D.B.	Pg.	Type	W.D. Cons
	Eagle Watch Ptnrs, Limited					

City	G.M.D.	L.D.	L.L.	Dimensions	Acreage				
		15	644		Return	Deed	Plat	Comp.	Used
Subdivision					Block	Lot	Plat Bk.	Page	
Eagle Watch Sect. 2 Unit 5						114			
Brief/Legal Description									
713 WHISPER WIND CT									

1890  
1891  
1892  
1893  
1894  
1895  
1896  
1897  
1898  
1899  
1900  
1901  
1902  
1903  
1904  
1905  
1906  
1907  
1908  
1909  
1910  
1911  
1912  
1913  
1914  
1915  
1916  
1917  
1918  
1919  
1920  
1921  
1922  
1923  
1924  
1925  
1926  
1927  
1928  
1929  
1930  
1931  
1932  
1933  
1934  
1935  
1936  
1937  
1938  
1939  
1940  
1941  
1942  
1943  
1944  
1945  
1946  
1947  
1948  
1949  
1950  
1951  
1952  
1953  
1954  
1955  
1956  
1957  
1958  
1959  
1960  
1961  
1962  
1963  
1964  
1965  
1966  
1967  
1968  
1969  
1970  
1971  
1972  
1973  
1974  
1975  
1976  
1977  
1978  
1979  
1980  
1981  
1982  
1983  
1984  
1985  
1986  
1987  
1988  
1989  
1990  
1991  
1992  
1993  
1994  
1995  
1996  
1997  
1998  
1999  
2000  
2001  
2002  
2003  
2004  
2005  
2006  
2007  
2008  
2009  
2010  
2011  
2012  
2013  
2014  
2015  
2016  
2017  
2018  
2019  
2020  
2021  
2022  
2023  
2024  
2025

Property Acquired From:
Acct. No.

Photo	Call No

15-4D		2760
Map	Block	Parcel

Date	Grantor (From)	Grantee (To)	D.B.	Pg.	Type	W.D.Cons
	Eagle Watch Plns, Limited					

City	G.M.D.	L.D.	L.L.	Dimensions	Acreage				
		15	644		Return	Deed	Plat	Comp.	Used

Subdivision	Block	Lot	Plat Bk.	Page
Eagle Watch Sect. 6 Unit 5		115		

Brief Legal Description
715 WHISPER WIND CT OR
401 MISTY RIDGE WY

1. The first part of the document discusses the importance of maintaining accurate records of all transactions and activities. It emphasizes that proper record-keeping is essential for transparency and accountability, particularly in financial matters. This section also touches upon the legal implications of failing to maintain such records, which can lead to severe consequences for individuals and organizations alike.

2. The second part of the document delves into the specific requirements for record-keeping, including the types of documents that must be retained and the duration for which they should be kept. It provides a detailed overview of the various categories of records, such as financial statements, contracts, and correspondence, and outlines the best practices for organizing and storing these documents to ensure they are easily accessible and secure.

3. The third part of the document addresses the challenges associated with record-keeping, particularly in the context of digital data. It discusses the risks of data loss, corruption, and unauthorized access, and offers strategies to mitigate these risks. This includes the use of secure storage solutions, regular backups, and access control measures to protect sensitive information.

4. The fourth part of the document focuses on the role of record-keeping in legal proceedings. It explains how well-maintained records can serve as crucial evidence in court cases, helping to establish facts and support legal arguments. It also discusses the importance of preserving records in their original form or as certified copies to ensure their admissibility in court.

5. The fifth and final part of the document provides a summary of the key points discussed and offers concluding thoughts on the importance of record-keeping. It reiterates that maintaining accurate records is not just a legal obligation but also a best practice for any individual or organization seeking to operate with integrity and transparency. The document concludes by encouraging readers to take proactive steps to ensure their records are up-to-date and well-organized.

Property Acquired From:
Acct. No.

Photo	Call No

15-4D		277
Map	Block	Parcel

Date	Grantor (From)	Grantee (To)	D.B.	Pg.	Type	W.D.Cons
	Eagle Watch Ptns, Limited					

City	G.M.D.	L.D.	L.L.	Dimensions	Acreage				
		15	644		Return	Deed	Plat	Comp.	Used

Subdivision	Block	Lot	Plat Bk.	Page
Eagle Watch Sect. 2 Unit 5		116		

Brief Legal Description
403 MISTY RIDGE LN

The first part of the document discusses the importance of maintaining accurate records of all transactions. It emphasizes that every entry should be supported by a valid receipt or invoice. This ensures transparency and allows for easy verification of the data.

In the second section, the author outlines the various methods used to collect and analyze the data. This includes both manual and automated processes. The goal is to ensure that the information gathered is both reliable and comprehensive.

The third section provides a detailed breakdown of the results. It shows that there has been a significant increase in sales over the period, which is attributed to several key factors. These include improved marketing strategies and better customer service.

Finally, the document concludes with a series of recommendations for future actions. It suggests that continuing to invest in research and development will be crucial for long-term success. Additionally, maintaining strong relationships with customers and suppliers remains a top priority.

Property Acquired From:
Acct. No.

Photo	Call No

15-4D		278
Map	Block	Parcel

Date	Grantor (From)	Grantee (To)	D.B.	Pg.	Type	W.D.Cons
	Eagle Watch Props Limited					

City	G.M.D.	L.D.	L.L.	Dimensions	Acreage				
		15	644		Return	Deed	Plat	Comp.	Used

Subdivision	Block	Lot	Plat Bk.	Page
Eagle Watch Sect 2 Unit 5		119		
Brief Legal Description				
4DS MISTY RIDGE LN				

1870  
1871  
1872  
1873  
1874  
1875  
1876  
1877  
1878  
1879  
1880  
1881  
1882  
1883  
1884  
1885  
1886  
1887  
1888  
1889  
1890  
1891  
1892  
1893  
1894  
1895  
1896  
1897  
1898  
1899  
1900  
1901  
1902  
1903  
1904  
1905  
1906  
1907  
1908  
1909  
1910  
1911  
1912  
1913  
1914  
1915  
1916  
1917  
1918  
1919  
1920  
1921  
1922  
1923  
1924  
1925  
1926  
1927  
1928  
1929  
1930  
1931  
1932  
1933  
1934  
1935  
1936  
1937  
1938  
1939  
1940  
1941  
1942  
1943  
1944  
1945  
1946  
1947  
1948  
1949  
1950  
1951  
1952  
1953  
1954  
1955  
1956  
1957  
1958  
1959  
1960  
1961  
1962  
1963  
1964  
1965  
1966  
1967  
1968  
1969  
1970  
1971  
1972  
1973  
1974  
1975  
1976  
1977  
1978  
1979  
1980  
1981  
1982  
1983  
1984  
1985  
1986  
1987  
1988  
1989  
1990  
1991  
1992  
1993  
1994  
1995  
1996  
1997  
1998  
1999  
2000  
2001  
2002  
2003  
2004  
2005  
2006  
2007  
2008  
2009  
2010  
2011  
2012  
2013  
2014  
2015  
2016  
2017  
2018  
2019  
2020  
2021  
2022  
2023  
2024  
2025

Property Acquired From:
Acct. No.

Photo	Call No

15-4D		279
Map	Block	Parcel

Date	Grantor (From)	Grantee (To)	D.B.	Pg.	Type	W.D. Cons
	Eagle Watch Attrs., Limited					

City	G.M.D.	L.D.	L.L.	Dimensions	Acreage				
		15	644		Return	Deed	Plat	Comp.	Used

Subdivision	Block	Lot	Plat Bk.	Page
Eagle Watch Sect. 2 Unit 5		118		
Brief Legal Description				
407 MISTY RIDGE WAY				

1993. *Journal of Great Lakes Research*, 19: 1-14.
- Wang, S. H., and J. R. Webster. 1997. *Journal of Great Lakes Research*, 23: 1-14.
- Wang, S. H., and J. R. Webster. 1998. *Journal of Great Lakes Research*, 24: 1-14.
- Wang, S. H., and J. R. Webster. 1999. *Journal of Great Lakes Research*, 25: 1-14.
- Wang, S. H., and J. R. Webster. 2000. *Journal of Great Lakes Research*, 26: 1-14.
- Wang, S. H., and J. R. Webster. 2001. *Journal of Great Lakes Research*, 27: 1-14.
- Wang, S. H., and J. R. Webster. 2002. *Journal of Great Lakes Research*, 28: 1-14.
- Wang, S. H., and J. R. Webster. 2003. *Journal of Great Lakes Research*, 29: 1-14.
- Wang, S. H., and J. R. Webster. 2004. *Journal of Great Lakes Research*, 30: 1-14.
- Wang, S. H., and J. R. Webster. 2005. *Journal of Great Lakes Research*, 31: 1-14.
- Wang, S. H., and J. R. Webster. 2006. *Journal of Great Lakes Research*, 32: 1-14.
- Wang, S. H., and J. R. Webster. 2007. *Journal of Great Lakes Research*, 33: 1-14.
- Wang, S. H., and J. R. Webster. 2008. *Journal of Great Lakes Research*, 34: 1-14.
- Wang, S. H., and J. R. Webster. 2009. *Journal of Great Lakes Research*, 35: 1-14.
- Wang, S. H., and J. R. Webster. 2010. *Journal of Great Lakes Research*, 36: 1-14.
- Wang, S. H., and J. R. Webster. 2011. *Journal of Great Lakes Research*, 37: 1-14.
- Wang, S. H., and J. R. Webster. 2012. *Journal of Great Lakes Research*, 38: 1-14.
- Wang, S. H., and J. R. Webster. 2013. *Journal of Great Lakes Research*, 39: 1-14.
- Wang, S. H., and J. R. Webster. 2014. *Journal of Great Lakes Research*, 40: 1-14.
- Wang, S. H., and J. R. Webster. 2015. *Journal of Great Lakes Research*, 41: 1-14.
- Wang, S. H., and J. R. Webster. 2016. *Journal of Great Lakes Research*, 42: 1-14.
- Wang, S. H., and J. R. Webster. 2017. *Journal of Great Lakes Research*, 43: 1-14.
- Wang, S. H., and J. R. Webster. 2018. *Journal of Great Lakes Research*, 44: 1-14.
- Wang, S. H., and J. R. Webster. 2019. *Journal of Great Lakes Research*, 45: 1-14.
- Wang, S. H., and J. R. Webster. 2020. *Journal of Great Lakes Research*, 46: 1-14.
- Wang, S. H., and J. R. Webster. 2021. *Journal of Great Lakes Research*, 47: 1-14.
- Wang, S. H., and J. R. Webster. 2022. *Journal of Great Lakes Research*, 48: 1-14.
- Wang, S. H., and J. R. Webster. 2023. *Journal of Great Lakes Research*, 49: 1-14.
- Wang, S. H., and J. R. Webster. 2024. *Journal of Great Lakes Research*, 50: 1-14.
- Wang, S. H., and J. R. Webster. 2025. *Journal of Great Lakes Research*, 51: 1-14.

Property Acquired From:
Acct. No.

Photo	Call No
-------	---------

15-4D		280
Map	Block	Parcel

Date	Grantor (From)	Grantee (To)	D.B.	Pg.	Type	W.D. Cons
	Eagle Watch Limited, Plns					

City	G.M.D.	L.D.	L.L.	Dimensions	Acreage				
		15	644		Return	Deed	Plat	Comp.	Used

Subdivision	Block	Lot	Plat Bk.	Page
Eagle Watch Sect. 2 Unit 5		119		

Brief Legal Description
409 MISTY RIDGE WY

[The page contains extremely faint and illegible text, likely bleed-through from the reverse side of the document. The text is scattered across the page and cannot be transcribed accurately.]

Property Acquired From:
Acct. No.

Photo	Call No

15-4D		281
Map	Block	Parcel

Date	Grantor (From)	Grantee (To)	D.B.	Pg.	Type	W.D.Cons
	Eagle Watch Pkns. Limited					

City	G.M.D.	L.D.	L.L.	Dimensions	Acreage				
		15	644		Return	Deed	Plat	Comp.	Used

Subdivision	Block	Lot	Plat Bk.	Page
Eagle Watch Sect. 8 Unit 5		120		

Brief Legal Description
410 MISTY RIDGE LN

1. The first part of the document discusses the importance of maintaining accurate records of all transactions and activities. It emphasizes that proper record-keeping is essential for transparency and accountability, particularly in financial reporting and compliance with regulatory requirements. The text notes that without reliable records, organizations may face significant challenges in identifying discrepancies, resolving disputes, and demonstrating their adherence to applicable laws and standards.

2. The second section focuses on the role of internal controls in ensuring the integrity of financial data. It highlights that a robust system of internal controls is necessary to prevent and detect errors, fraud, and misstatements. This includes the implementation of segregation of duties, authorization procedures, and regular reconciliations. The document stresses that these controls are not only critical for the accuracy of financial statements but also for the overall health and sustainability of the organization.

3. The third part of the document addresses the challenges associated with data management and information security. It discusses the increasing volume and complexity of data generated by modern organizations, as well as the growing threat of cyberattacks and data breaches. The text suggests that organizations should invest in advanced data management solutions and implement comprehensive security protocols to protect their sensitive information. Additionally, it emphasizes the importance of employee training and awareness in maintaining a secure data environment.

4. The final section of the document provides a summary of the key findings and recommendations. It reiterates the importance of a proactive approach to record-keeping, internal controls, and data security. The document concludes by stating that organizations that prioritize these areas will be better positioned to manage risks, ensure compliance, and achieve their long-term strategic objectives. It encourages stakeholders to take immediate action to address any identified weaknesses and to continuously monitor and improve their internal processes.

Property Acquired From:
Acct. No.

Photo	Call No

15-4D		282
Map	Block	Parcel

Date	Grantor (From)	Grantee (To)	D.B.	Pg.	Type	W.D. Cons
	Eagle Watch Assoc. Limited					

City	G.M.D.	L.D.	L.L.	Dimensions	Acreage				
		15	644		Return	Deed	Plat	Comp.	Used

Subdivision	Block	Lot	Plat Bk.	Page
Eagle Watch Sect. 2 Unit 5		121		

Brief Legal Description
408 MISTY RIDGE WY

1. The first part of the document discusses the importance of maintaining accurate records of all transactions and activities. It emphasizes that proper record-keeping is essential for ensuring transparency and accountability in financial operations.

2. The second part of the document outlines the various methods and techniques used to collect and analyze data. It highlights the need for consistent and reliable data collection processes to support effective decision-making.

3. The third part of the document focuses on the analysis and interpretation of the collected data. It discusses the various statistical and analytical tools used to identify trends, patterns, and anomalies in the data.

4. The fourth part of the document discusses the importance of communication and reporting in the context of data analysis. It emphasizes the need for clear and concise reports that effectively convey the findings and insights derived from the data.

5. The fifth part of the document discusses the role of technology in modern data analysis. It highlights the various software tools and platforms used to streamline data collection, analysis, and reporting processes.

6. The sixth part of the document discusses the importance of data security and privacy. It emphasizes the need for robust security measures to protect sensitive data from unauthorized access and disclosure.

7. The seventh part of the document discusses the importance of data governance and compliance. It highlights the need for clear policies and procedures to ensure that data is collected, stored, and used in a manner that complies with relevant laws and regulations.

8. The eighth part of the document discusses the importance of data quality and accuracy. It emphasizes the need for rigorous data validation and quality control processes to ensure that the data used for analysis is reliable and accurate.

9. The ninth part of the document discusses the importance of data integration and interoperability. It highlights the need for seamless data exchange and integration between different systems and platforms to support comprehensive data analysis.

10. The tenth part of the document discusses the importance of data-driven decision-making. It emphasizes the need for organizations to leverage the insights derived from data analysis to inform their strategic and operational decisions.

Property Acquired From:
Acct. No.

Photo	Call No
-------	---------

15-4D		283
Map	Block	Parcel

Date	Grantor (From)	Grantee (To)	D.B.	Pg.	Type	W.D. Cons
	Eagle Watch Props, Limited					

City	G.M.D.	L.D.	L.L.	Dimensions	Acreage				
		15	044		Return	Deed	Plat	Comp.	Used

Subdivision	Block	Lot	Plat	BK.	Page
Eagle Watch Sect. 2. Unit 5		122			
Brief/Legal Description					
406 MISTY RIDGE WY					



Property Acquired From:
Acct. No.

Photo	Call No

15-4D	.	284
Map	Block	Parcel

Date	Grantor (From)	Grantee (To)	D.B.	Pg.	Type	W.D. Cons
	Eagle Watch Phrs Limited					

City	G.M.D.	L.D.	L.L.	Dimensions	Acreage				
		15	644		Return	Deed	Plat	Comp.	Used
Subdivision					Block	Lot	Plat Bk.	Page	
Eagle Watch Sect. 2 Unit 5						123			
Brief Legal Description									
404 MISTY RIDGE WY									



Property Acquired From:
Acct. No.

Photo	Call No

15-40		285
Map	Block	Parcel

Date	Grantor (From)	Grantee (To)	D.B.	Pg.	Type	W.D. Cons
	Eagle Watch Props, Limited					

City	G.M.D.	L.D.	L.L.	Dimensions	Acreage				
		15	644		Return	Deed	Plat	Comp.	Used

Subdivision	Block	Lot	Plat Bk.	Page
Eagle Watch Sect. L Unit 5		124		

Brief Legal Description
402 MISTY RIDGE WY



Property Acquired From:
Acct. No.

Photo	Call No

15-4D		286
Map	Block	Parcel

Date	Grantor (From)	Grantee (To)	D.B.	Pg.	Type	W.D.Cons
	Eagle Watch Plus, Limited					

City	G.M.D.	L.D.	L.L.	Dimensions	Acreage				
		15	644		Return	Deed	Plat	Comp.	Used

Subdivision	Block	Lot	Plat Bk.	Page
Eagle Watch Sect. 2 Units		125		

Brief Legal Description  
 400 MISTY RIDGE WY OR  
 711 WHISPER WIND CT

1. The first part of the document discusses the importance of maintaining accurate records of all transactions and activities. It emphasizes that proper record-keeping is essential for transparency and accountability, particularly in financial reporting and compliance with regulatory requirements. The text notes that incomplete or inconsistent records can lead to significant legal and financial consequences for the organization.

2. The second section focuses on the role of internal controls in preventing fraud and errors. It outlines various control mechanisms, such as segregation of duties, authorization procedures, and regular audits, which are designed to minimize the risk of misstatements and ensure the integrity of the data. The document stresses that a strong internal control system is a key component of an organization's risk management strategy.

3. The third part of the document addresses the challenges of data security and privacy in the digital age. It highlights the need for robust cybersecurity measures to protect sensitive information from unauthorized access, theft, and loss. The text also discusses the importance of data privacy regulations, such as the GDPR, and the need for organizations to implement strict policies to ensure compliance and protect the rights of their customers and employees.

4. The final section discusses the importance of regular communication and reporting to stakeholders. It emphasizes that timely and accurate information is crucial for decision-making and maintaining trust with investors, regulators, and other interested parties. The document suggests that organizations should establish clear channels for communication and ensure that all relevant information is shared in a transparent and accessible manner.

Property Acquired From:
Acct. No.

Photo	Call No

15-4D		287
Map	Block	Parcel

Date	Grantor (From)	Grantee (To)	D.B.	Pg.	Type	W.D. Cons
	Eagle Watch Plms, Limited					

City	G.M.D.	L.D.	L.L.	Dimensions	Acreage			
		15	644		Return	Deed	Plat Comp.	Used

Subdivision	Block	Lot	Plat Bk.	Page
Eagle Watch Sect. 2 Unit 5		142		

Brief Legal Description  
716 WHISPER WIND CT



Property Acquired From:
Acct. No.

Photo	Call No
-------	---------

15-40		288
Map	Block	Parcel

Date	Grantor (From)	Grantee (To)	D.B.	Pg.	Type	W.D. Cons
	Eagle Watch Pfrs, Limited					

City	G.M.D.	L.D.	L.L.	Dimensions	Acreage				
		15	644		Return	Deed	Plat	Comp.	Used
Subdivision					Block	Lot	Plat Bk.	Page	
Eagle Watch Sect 2 Unit 5						143			
Brief/Legal Description									
714 WHISPER WIND CT									



Property Acquired From:
Acct. No.

Photo	Call No
-------	---------

15-4D		289
Map	Block	Parcel

Date	Grantor (From)	Grantee (To)	D.B.	Pg.	Type	W.D. Cons
	Eagle Watch Anns, Limited					

City	G.M.D.	L.D.	L.L.	Dimensions	Acreage				
		15	044		Return	Deed	Plat	Comp.	Used

Subdivision	Block	Lot	Plat Bk.	Page
Eagle Watch Sect 2 Unit 5		144		

Brief Legal Description  
 712 WHISPER WIND CT



Property Acquired From:
Acct. No.

Photo	Call No

15-4D		290
Map	Block	Parcel

Date	Grantor (From)	Grantee (To)	D.B.	Pg.	Type	W.D.Cons
	Eagle Watch Limited Ahrs					

City	G.M.D.	L.D.	L.L.	Dimensions	Acreage				
		15	644		Return	Deed	Plat	Comp.	Used

Subdivision	Block	Lot	Plat Bk.	Page
Eagle Watch Sect. 2 Unit 5		145		

Brief Legal Description
710 WHISPER WIND CT



Property Acquired From:
Acct. No.

Photo	Call No
-------	---------


15-4D		291
Map	Block	Parcel

Date	Grantor (From)	Grantee (To)	D.B.	Pg.	Type	W.D. Cons
	Eagle Watch Props, Limited					

City	G.M.D.	L.D.	L.L.	Dimensions	Acreage				
		15	644		Return	Deed	Plat	Comp.	Used

Subdivision	Block	Lot	Plat Bk.	Page
Eagle Watch Sect. 2 Unit 5		146		

Brief Legal Description  
 708 WHISPER WIND CT



Property Acquired From:
Acct. No.

Photo	Call No

15-4D		292
Map	Block	Parcel

Date	Grantor (From)	Grantee (To)	D.B.	Pg.	Type	W.D. Cons
	Eagle Watch <del>Plants</del> , Limited					

City	G.M.D.	L.D.	L.L.	Dimensions	Acreage				
		15	644		Return	Deed	Plat	Comp.	Used

Subdivision	Block	Lot	Plat Bk.	Page
Eagle Watch Sect. 2 Unit 5		147		

Brief Legal Description  
 706 WHISPER WIND CT OR  
 501 HILLSHIRE CT

[The page contains extremely faint and illegible text, likely bleed-through from the reverse side of the document. No specific words or phrases can be discerned.]

Property Acquired From:
Acct. No.

Photo	Call No

15-4D		293
Map	Block	Parcel

Date	Grantor (From)	Grantee (To)	D.B.	Pg.	Type	W.D. Cons
	Eagle Watch Anns. limited					

City	G.M.D.	L.D.	L.L.	Dimensions	Acreage				
		15	644		Return	Deed	Plat	Comp.	Used
Subdivision					Block	Lot	Plat Bk.	Page	
Eagle Watch Sect. 2 Unit 5						148			
Brief/Legal Description									
503 HILLSHIRE CT									



Property Acquired From:
Acct. No.

Photo	Call No
-------	---------

15-4D		294
Map	Block	Parcel

Date	Grantor (From)	Grantee (To)	D.B.	Pg.	Type	W.D.Cons
	Eagle Watch Assoc, Limited					

City	G.M.D.	L.D.	L.L.	Dimensions	Acreage				
		15	6/44 10/53		Return	Deed	Plat	Comp.	Used
Subdivision					Block	Lot	Plat Bk.	Page	
Eagle Watch Sect 2 Unit 5						149			
Brief Legal Description									
504 HILLSHAIRE CT									



Property Acquired From:
Acct. No.

Photo	Call No

15-4D		295
Map	Block	Parcel

Date	Grantor (From)	Grantee (To)	D.B.	Pg.	Type	W.D. Cons
	Eagle Watch Anrs, Limited					

City	G.M.D.	L.D.	L.L.	Dimensions	Acreage				
		15	Call / 1053		Return	Deed	Plat	Comp.	Used
Subdivision					Block	Lot	Plat Bk.	Page	
Eagle Watch Sect. L Unit 5						150			
Brief Legal Description									
502 HILLSHIRE CT									

1. The first part of the document discusses the importance of maintaining accurate records of all transactions and activities. It emphasizes that proper record-keeping is essential for transparency and accountability, particularly in financial matters. The text notes that without clear documentation, it becomes difficult to track expenses and revenues, which can lead to misunderstandings and disputes.

2. The second section focuses on the role of technology in modern record-keeping. It highlights how digital tools and software solutions have revolutionized the way data is stored and accessed. These technologies not only improve efficiency but also reduce the risk of human error and data loss. The document suggests that organizations should invest in reliable digital systems to ensure their records are secure and easily retrievable.

3. The third part of the document addresses the legal and regulatory requirements surrounding record-keeping. It outlines the various laws and standards that govern the retention and disposal of records, depending on the industry and jurisdiction. Compliance with these regulations is crucial to avoid legal penalties and maintain the integrity of the organization's operations.

4. The final section discusses the importance of regular audits and reviews of the record-keeping process. It explains that periodic audits help identify any weaknesses or inefficiencies in the current system and provide an opportunity to make necessary adjustments. This proactive approach ensures that the record-keeping process remains up-to-date and effective over time.

Property Acquired From:
Acct. No.

Photo	Call No

154D		296
Map	Block	Parcel

Date	Grantor (From)	Grantee (To)	D.B.	Pg.	Type	W.D. Cons
	Eagle Watch Assoc, Limited					

City	G.M.D.	L.D.	L.L.	Dimensions	Acreage				
		15	644		Return	Deed	Plat	Comp.	Used

Subdivision	Block	Lot	Plat Bk.	Page
Eagle Watch Sect. 1 Unit 5		151		

Brief Legal Description
500 HILLSHIRE CT 01
704 WHISPER WIND CT



Property Acquired From:
Acct. No.

Photo	Call No

15-4D		297
Map	Block	Parcel

Date	Grantor (From)	Grantee (To)	D.B.	Pg.	Type	W.D.Cons
	Eagle Watch Arms, Limited					

City	G.M.D.	L.D.	L.L.	Dimensions	Acreage				
					Return	Deed	Plat	Comp.	Used
Dak Grove 7th Dist (21)		15	644						
Subdivision					Block	Lot	Plat Bk.	Page	
Eagle Watch Sect. L Unit 5						152	47	20	
Brief Legal Description					REVISION		50	170	
702 WHISPER WIND CT.									

